A Historical Context of the Turpentine (Naval Stores) Industry in the Atlantic and Gulf Coastal Plains of Georgia, South Carolina, and Florida

APPENDIX A – NAVAL STORES INDUSTRY RELATED ARCHAEOLOGICAL SITES

THE LEGACY RESOURCE MANAGEMENT PROGRAM
DEPARTMENT OF DEFENSE
LEGACY PROJECT #12-506



REPORT SUBMITTED TO:

DIRECTORATE OF PUBLIC WORKS, ENVIRONMENTAL DIVISION, CULTURAL RESOURCES MANAGEMENT PROGRAM 1550 VETERANS PARKWAY BLDG 1137 FORT STEWART, GA 31314

AND

U.S. ARMY CORPS OF ENGINEERS, SAVANNAH DISTRICT 100 W. OGLETHORPE STREET SAVANNAH, GA 31402

REPORT PREPARED BY: MARTIN HEALEY AND S. DWIGHT KIRKLAND WITH CONTRIBUTIONS BY BRIAN K. GREER

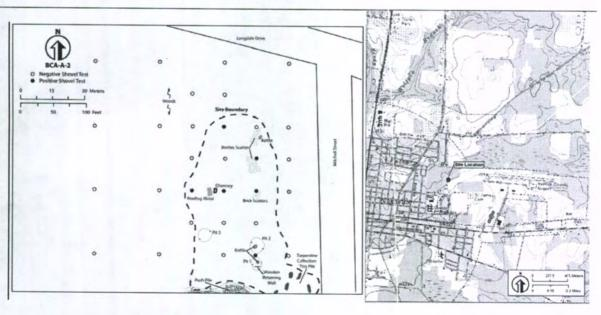
FINAL REPORT - JULY 2015

MIPR Reference Number: MIPR2HDBPPP360
United States Army Corps of Engineers, IDIQ CONTRACT W912HN-11-D-0001 Delivery Order 0004
LG² Environmental Solutions, Inc. Project # 2013-001
Southeastern Horizons, Inc. Project Number: 1046

APPENDIX A-1: GEORGIA ARCHAEOLOGICAL SITE FORMS

1770	
Official Site Number:	9BE40

Institutional Site Num	ber:	S	ite Name:	Langdale Ta	ar Kiln & Turp	pentine Still
County: Berrien	Map Nam	e: Nashville	e East		_ USGS or U	SNOAA
Zone 17	_ UTM East:	286784	U	TM North:	3455071	
Owner:	Add	ress:		1		
Site Length: 65	meters	Width: _30	meters	Elevation:	+- 72.8	meters
Orientation: 1. N-S	2. E-W	3. NE-	SW 4. N	W-SE 5	5. Round	6. Unknown
Kind of Investigation:	1 <u>. Survey</u> 5. Hearsay			on 4. Docum	nentary	
Standing Architecture	: 1. <u>Prese</u>	nt 2. Abso	ent			
Site Nature:		 Subsurface Underwater 	3. <u>Both</u>	4. Only S	Surface Knowr	1
Midden: 1. Present	2. Absent	3. Unknown	Features:	1. Present 2	2. Absent	3. Unknown
Percent Disturbance:	1. None	2. Greater than	50 3. <u>L</u>	ess than 50	4. Unk	nown
Type of Site (Mill, Mot	and, Quarry, Lith	ic Scatter, etc.)	: _ Tar Kilr	and Turpent	ine Still	
Topography (Ridge, Te	errace, etc.): _I	Low hilltop				
Current Vegetation (V						
Additional informati		sists of three tar kiln				luding one standing



SKETCH MAP (Include sites, roads, streams, landmarks)

OFFICIAL MAP (Xerox of proper map)

State Site Number: 9BE40 Institutional Site Number:	
Public Status: 1. National Historic Landmark 2. National Natural Landr 3. Georgia Register 4. Georgia Historic Trust	
National Register Standing: 1. Determined Eligible 2. Recommended 4. Nominated 5. Listed 6. Unknown	
National Register Level of Significance: 1. Local 2. State	3. National
Preservation State (Select up to Two): 1. Undisturbed 2. Cultiva 5. Lake Flooded 9. Graded 10. Razed	lized 7. Destroyed 8. Redeposited
Preservation Prospects: 1. Safe 2. Endangered by: Airport 3. Unknown	improvements
RECORD OF INVESTIGATION	ONS
Supervisor: Mike Reynolds Affiliation: Brockington and Ass Report Title: Cultural Resources Survey of the Berrien County Airpo	
Artifacts Collected: amber machine made bottle glass, clear machine made glass, and solarized yellow bottle glass. One blue unde one undecorated whiteware sherd, one decaled ironste and one plastic button fragment were recovered.	erglazed hand painted porcelain rim sherd.
Location of Collections: Brockington and Associates, Inc., Norcross C	eorgia
Location of Field Notes:	
Private Collections:	
Name: Address:	
Cultural Periods: Historic	
Phases: Early twentieth century	
FORM PREPARATION AND REV	ISION
10110100	stitutional Affiliation ngton and Associates, Inc.

Official Site Number: 92N29

Institutional Site Number: A1-4 Site Name: Old Oleoresin Site

Map Name: Stockton County: Lanier UTM Zone: 17 UTM East: 0311161 UTM North: 3425397

Address: Off of Hwy 84 near Stockton

Owner: Langdale

Site Length: 40 meters Width:65 meters Elevation: + - 185 meters

NE-SW 4 NW-SE 5 Round 6. Unknown Orientation: 1.N-S 2.E-W 3.NE-SW 4.NW-SE 5.Round 6.Unknown

Kind of Investigation: 1.Survey 2.Testing 3.Excavation 4.Documentary

5.Hearsay 6.Unknown 7.Amateur

Standing Architecture: 1.Present 2.Absent

Site Nature: 1. Plowzone 2. Subsurface 3. Both 4. Only Surface Known

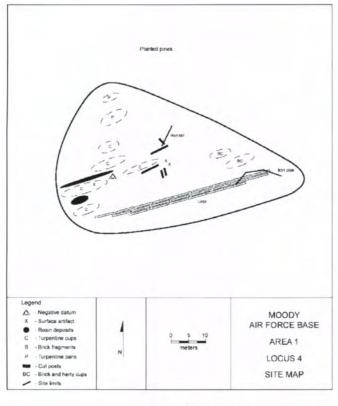
6. Underwater 5. Unknown

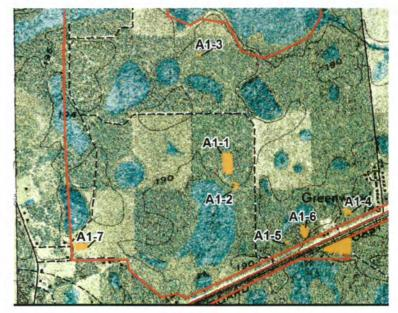
Midden: 1. Present 2. Absent 3. Unknown Features: 1. Present 2. Absent 3. Unknown Percent Disturbance: 1. None 2. Greater than 50 3. Less than 50 4. Unknown Type of Site (Mill, Mound, Quarry, Lithic Scatter, etc.): Sap collection station

Topography (Ridge, Terrace, etc.): Slight coastal upland

Current Vegetation (Woods, Pasture, etc.): planted pine

Additional Information: Collection site for pine resin, heavily impacted by timbering activities. Site covered in Herty, McCoy, and coarse turpentine cups; several dried resin deposits noted in pine furrows. Possible structural remains noted along south edge of site.





SKETCH MAP

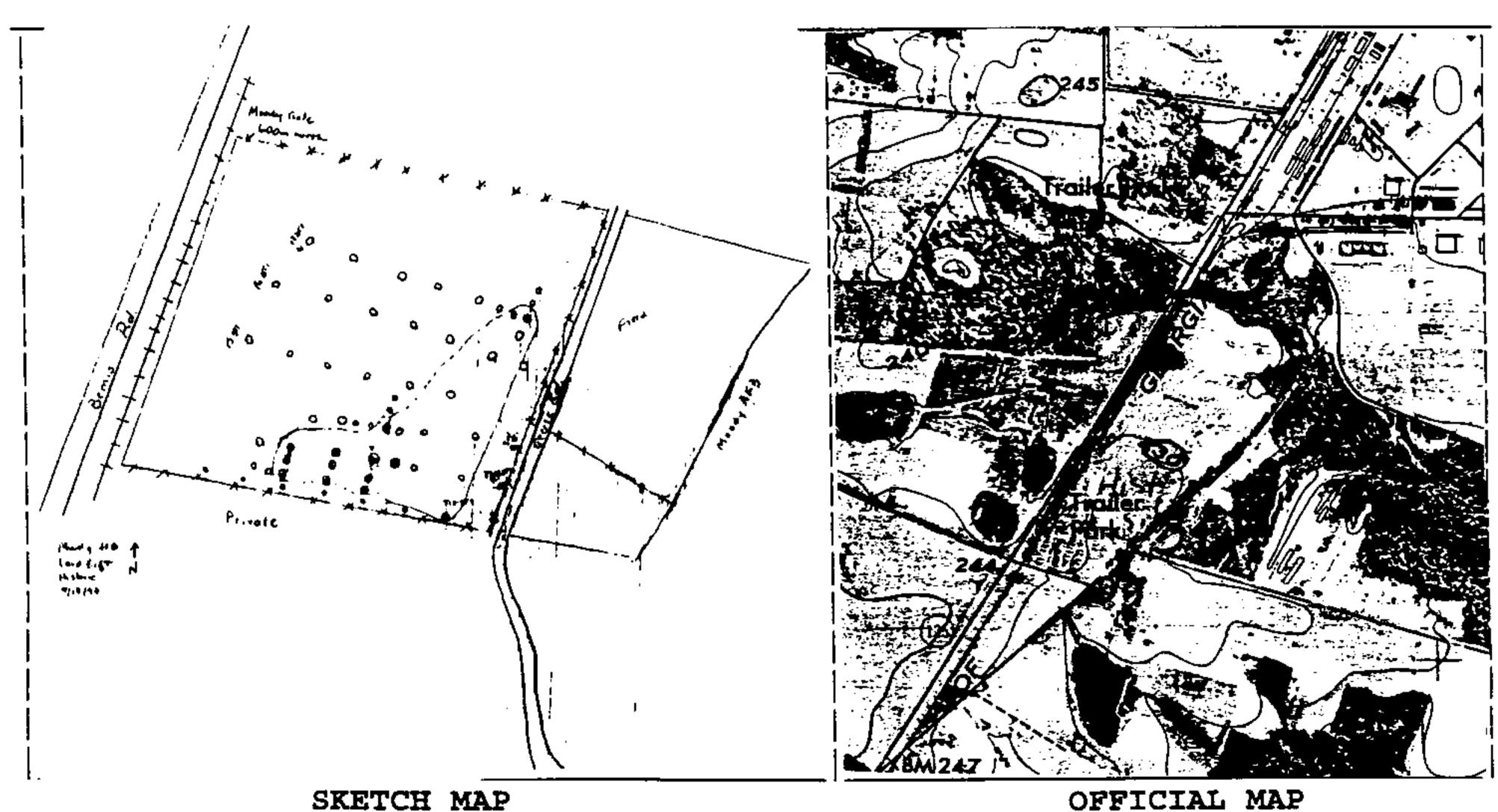
(Include sites, roads, streams, landmarks) (Xerox of proper map)

OFFICIAL MAP

State Site Public Stat	us: 1. Nation	N29 Install Historic Lagister 4. George	andmark 2.1	vational Na	atural Lai	ndma
National Re 3.Recomme	gister Standi	ng: 1.Determine 4.Nominated	ed Eligible	2. Recommer	nded Inel	laib
4.Subm 9.Grad	erged 5.Lake led 10.Razed	of Significance ct up to Two): E Flooded 6.Va 1.Safe 2.En	ndalized 7	Destroyed	8. Redepo	L Eroc Site
		3.Unknown	goros 21			
Date: 1-07-0)7	RECORD OF IN Affiliatio	n: Panamerio	can Consult		
Report Titl AFB	e: Archaeolog:	ical Survey of	the Langda	le Property	y for Mood	dy
Location of	Collections:	aline glazed stone eware UGA Riverbend	Laboratory	or private	e collecti	on
Location of Location of Private Col	Collections: Field Notes:	UGA Riverbend UGA Riverbend	Laboratory	or private	e collecti	on
Location of Location of Private Col	Collections: Field Notes:	UGA Riverbend	Laboratory	or private	e collecti	on
Location of Location of Private Col Name:	Collections: Field Notes:	UGA Riverbend UGA Riverbend Address:	Laboratory	or private	e collecti	on
Location of Location of Private Col Name: Cultural Pe	Collections: Field Notes:	UGA Riverbend UGA Riverbend Address:	Laboratory Laboratory	or private	e collecti	on
Location of Location of Private Col Name:	Collections: Field Notes:	UGA Riverbend UGA Riverbend Address:	Laboratory Laboratory	or private	e collecti	on
Location of Location of Private Col Name: Cultural Pe	Collections: Field Notes: lections:	UGA Riverbend UGA Riverbend Address: CULTURAL	Laboratory Laboratory	or private	e collecti	on
Location of Location of Private Col Name: Cultural Pe	Collections: Field Notes: lections:	UGA Riverbend UGA Riverbend Address: CULTURAL FORM PREPARATIO	Laboratory Laboratory AFFINITY ON AND REVIS	or private	collectice collectice collectice	lon

Official Site Number: 9 LW 73

Institutional Site Number: <u>Hist Site 1</u> Site Name: <u>none</u> County: Lowndes Map Name: Bemiss GA USGS or USNOAA UTM Zone: 17 UTM East: 288260 UTM North: 3427580 Owner: U.S. Air Force Address: Moody AFB, GA 31699-5000 Site Length: 165 meters Width: 140 meters Elevation: \pm - 230 meters Orientation: 1. N-S 2. E-W 3. NE-SW 4. NW-SE 5. Round 6. Unknown Kind of Investigation: 1. Survey 2. Testing 3. Excavation 4. Documentary 5. Hearsay 6. Unknown 7. Amateur Standing Architecture: 1. Present 2. Absent Site Nature: 1. Plowzone 2. Subsurface 3. Both 4. Only Surface Known 5. Unknown 6. Underwater 1. Present 2. <u>Absent</u> 3. Unknown Midden: Features: 1. Present 2. Absent 3. Unknown Percent Disturbance: 1. None 2. Greater than 50 3. Less than 50 4. Unknown Type of Site (Mound, Mill, Quarry, Lithic Scatter, etc.): <u>Historic ceramic</u> scatter-turpentine production Topography (Ridge, Terrace, etc.): Low Upland Current Vegetation (Pasture, Woods, etc.): Overgrown. abandoned field Additional Information: Small ceramic scatter in abandoned field east of Bemiss Road, south of southern entrance gate to Moody AFB. Ceramics are primarily turpentine cup fragments scattered through field by plowing. Artifacts recovered from 9 shovel tests.



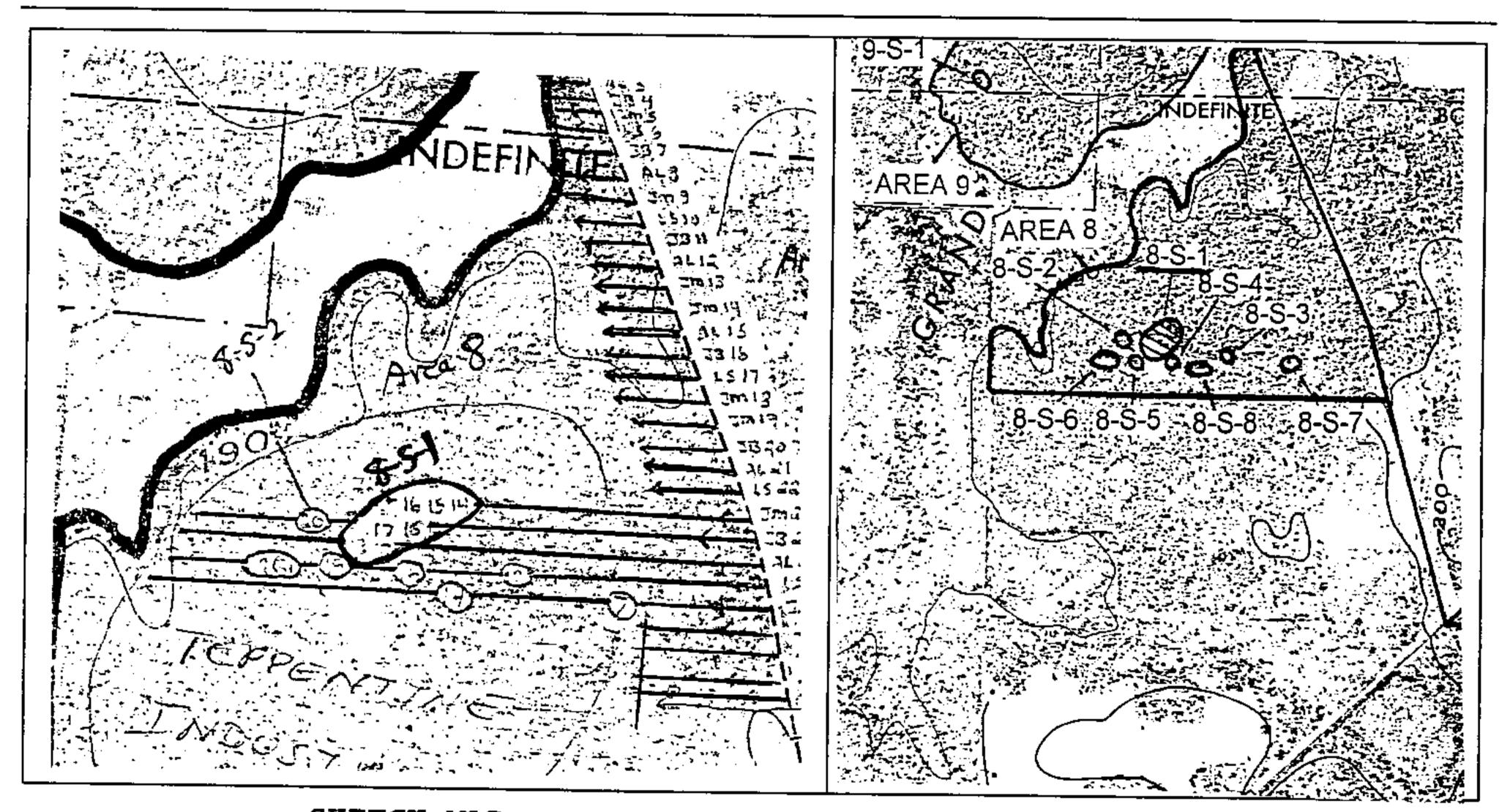
SKETCH MAP

(xerox of proper map)

ate Site Number: <u>S/</u>	<u>アラ3</u> Institutional Site Number:
tional Register Stan	<pre>ing: 1. Determined Eligible 2. Recommend Ineligibl 3. Recommend Eligible 4. Nominated 5. Listed 6. Unknown 7. Removed</pre>
ational Register Leve	of Significance: 1. Local 2. State 3. National
reservation State (Se	ect up to Two): 1. Undisturbed 2. <u>Cultivated</u> 3. Eroded 4. Submerged 5. Lake Flooded 6. Vandalized 7. Destroyed 8. Redeposited 9. Graded
reservation Prospects	1. Safe 2. Endangered (by what): future construction 3. Unknown
upervisor:Julie Morga	RECORD OF INVESTIGATIONS Affiliation: U.S.Army COE.Savh.GA Date: 9/97
	ultural Resources Investigation of the Southwest Law Base, Lowndes County, Georgia Georgia Archaeological
Artifacts Collected:1	Site File 1684 Report No. 1684 red earthenware turpentine cup fragments: 1 glazed
arthenware fragment: Location of Collection Location of Field Not	Report No. 1084 red earthenware turpentine cup fragments: 1 glazed 1 porcelain fragment: 1 chert flake s:Moody Air Force Base, GA
Artifacts Collected: 1 earthenware fragment: Location of Collection Location of Field Not	Report No. 1084 red earthenware turpentine cup fragments: 1 glazed 1 porcelain fragment: 1 chert flake s:Moody Air Force Base, GA
Artifacts Collected: Learthenware fragment: Location of Collection Location of Field Not Private Collections:	Report No. 1084 red earthenware turpentine cup fragments: 1 glazed 1 porcelain fragment: 1 chert flake s:Moody Air Force Base, GA
Artifacts Collected:1 earthenware fragment: Location of Collection Location of Field Not Private Collections:	Report No. 1684 red earthenware turpentine cup fragments: 1 glazed 1 porcelain fragment: 1 chert flake s:Moody Air Force Base, GA s:same
Artifacts Collected:1 earthenware fragment: Location of Collection Location of Field Not Private Collections: Name:	Report No. 1684 red earthenware turpentine cup fragments: 1 glazed 1 porcelain fragment: 1 chert flake s:Moody Air Force Base, GA s:same cultural Affinity storic
Artifacts Collected:1 earthenware fragment: Location of Collection Location of Field Note Private Collections: Name: Cultural Period(s):Hi	Report No. 1684 red earthenware turpentine cup fragments: 1 glazed 1 porcelain fragment: 1 chert flake s:Moody Air Force Base, GA s:same cultural Affinity storic century
Location of Collection Location of Field Not Private Collections: Name: Cultural Period(s):Hi	Report No. 1684 red earthenware turpentine cup fragments: 1 glazed 1 porcelain fragment: 1 chert flake s:Moody Air Force Base, GA s:same cultural Affinity storic
Artifacts Collected:1 earthenware fragment: Location of Collection Location of Field Note Private Collections: Name: Cultural Period(s):Hi	Report No. 1684 red earthenware turpentine cup fragments: 1 glazed 1 porcelain fragment: 1 chert flake s:Moody Air Force Base, GA s:same cultural Affinity storic century

Official Site Number: 9LW5Z

Institutional Site Number: 8-S-1 Site Name: ____ County: Hincoln Lowndes Map Name: Bemiss, GA USGS or USNOAA UTM Zone: 17 UTM East: 296340 UTM North: 3425100 Owner: US Army Corps of Engineers Address: Savannah District Site Length: 200 meters Width: 100 meters Elevation: + - 61 meters Orientation: 1. N-S 2. E-W 3. NE-SW 4. NW-SE 5. Round 6. Unknown Kind of Investigation: 1. Survey 2. Testing 3. Excavation 4. Documentary 5. Hearsay 6. Unknown 7. Amateur Standing Architecture: 1. Present 2. Absent Site Nature: 1. Plowzone 2. Subsurface 3. Both 4. Only Surface Known 5. Unknown 6. Underwater Midden: 1. Present 2. Absent 3. Unknown Features: 1. Present 2. Absent 3. Unknown Percent Disturbance: 1. None 2. Greater than 50 3. Less than 50 4. Unknown Type of Site (Mill, Mound, Quarry, Lithic Scatter, etc.): Prehistoric lithic scatter Topography (Ridge, Terrace, etc.): Coastal plain, Lee field loamy Current Vegetation (Woods, Pasture, etc.): Woods _Additional Information: No



SKETCH MAP (Include sites, roads, streams, landmarks)

OFFICIAL MAP
(Xerox of proper map)

State Site Number:	91-W52	Institutional	Site Number: 8-S-1	
			. National Natural Land ic Trust 5. HABS 6. H	
		-	e 2. Recommended Inelig sted 6. <u>Unknown</u> 7. Red	_
National Register Le	vel of Signif	icance: 1. Loc	al 2. State 3. Nat	ional
	Lake Flooded		rbed 2. Cultivated 3. En 7. Destroyed 8. Redepon	
Preservation Prospec	ts: 1. Safe 3. <u>Unknov</u>	· —	by:	
Date: Jan. 27, 1995	ey Blick al Resources		NS Panamerican Consultants ay Ordnance Range, Mood	
Other Reports: No				
Artifacts Collected:	9 flakes		U≘A ≟aporatory	
			of Archaeology	
			Report No. 1309	
Location of Collecti Location of Field No Private Collections:	tes: Univers			
Name:	Addres	s:		
Cultural Periods: <u>Un</u>	•	URAL AFFINITY	·	
Phases:				
Date Name 1 /26/95 Dr. Jeffre			SION titutional Affiliation an Consultants, Inc.	

.

•

Official State
Site No. 9LW52
REVISIT

Official Site Number: 9LW52

Institutional Site Number: 8-S-1 Site Name: ____

County: Lowndes Map Name: Bemiss, 7.5' USGS or USNOAA

UTM Zone: 17 UTM East: 293640 UTM North: 3425100
Owner: US Air Force Address: Moody Air Force Base

Site Length: 160 meters Width: 140 meters Elevation: + - 57.91 meters

Orientation: 1 N-S 2. E-W 3. NE-SW 4. NW-SE 5. Round 6. Unknown Kind of Investigation: 1. Survey 2. Testing 3. Excavation 4. Documentary

5. Hearsay 6. Unknown 7. Amateur

Standing Architecture: 1. Present 2. Absent

Site Nature: 1. Plowzone 2. Subsurface 3. Both 4. Only Surface Known

5. Unknown 6. Underwater

Midden: 1.Present 2.<u>Absent</u> 3.Unknown Features: 1.Present 2.<u>Absent</u> 3.Unknown Percent Disturbance: 1. None 2. Greater than 50 3. <u>Less than 50</u> 4.Unknown

Type of Site (Mill, Mound, Quarry, Lithic Scatter, etc.): Prehistoric scatter

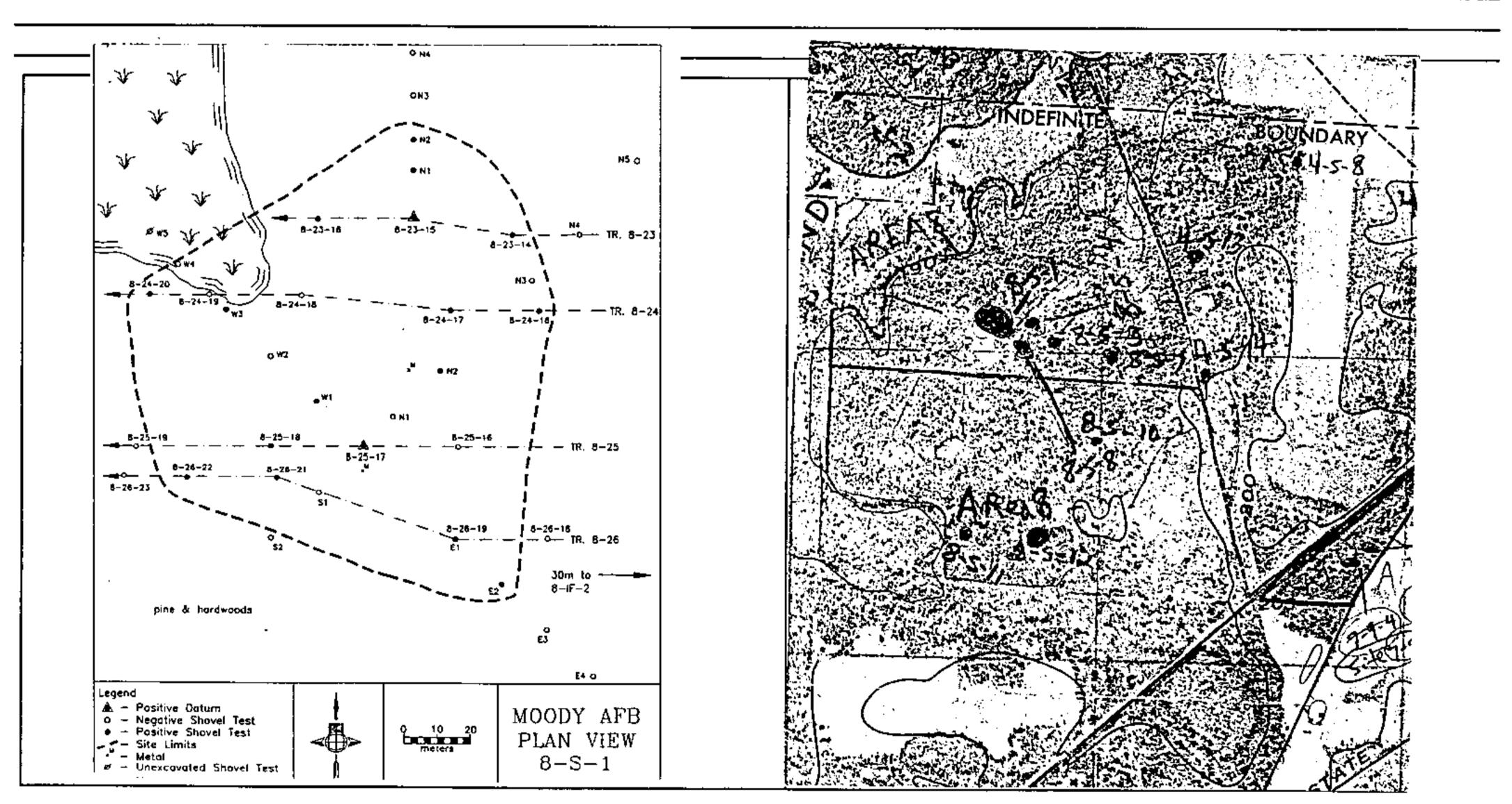
and turpentine industry

Topography (Ridge, Terrace, etc.): Small rise above low wetland area.

Current Vegetation (Woods, Pasture, etc.): Planted pine, thick brush, yucca

plants

Additional Information: This is a large prehistoric site that is relatively undisturbed. There has been some turpentine activity in this area as well.



SKETCH MAP

(Include sites, roads, streams, landmarks)

OFFICIAL MAP
(Xerox of proper map)

X	
State Site Number: 9LW52 In	stitutional Site Number:8-S-1
Public Status: 1. National Historic	Landmark 2. National Natural Landmark
3. Georgia Register 4. Geo	rgia Historic Trust 5. HABS 6. HAER
National Register Standing: 1. Determ	ined Eligible 2. Recommended Ineligible
3. Recommended Eligible 4. Nomi	nated 5. Listed 6. Unknown 7. Removed
National Register Level of Significan	ce: 1. Local 2. State 3. National
Preservation State (Select up to Two)	: 1. Undisturbed 2. <u>Cultivated</u> 3. Eroded
4. Submerged 5. Lake Flooded 6.	Vandalized 7. Destroyed 8. Redeposited
9. Graded 10. Razed	The second of th
Preservation Prospects: 1. Safe 2.	Endangered by Logging
3. Unknown	maangered by . <u>moddriid</u>
RECORD OF	INVESTIGATIONS
Date: September 21, 1995	ffiliation: Panamerican Consultants
Report Title Cultural Pogourges Current	-
and Moody Air Force Base, Georgia	of 3,600 Acres on Grand Bay Ordnance Range
Other Penarta Cultural December C	
Force Page Converse	ey, Grand Bay Ordnance Range. Moody Air
Force Base, Georgia	
Other Reports:	
Artiforta College D. D.	
Artifacts Collected: See Report	
	
Logation of Callegation - Trop	of Archaeology
Location of Collections: UGA	Report No. 1309 -
Location of Field Notes: UGA	
Private Collections:	· · · · · · · · · · · · · · · · · · ·

Name: Address:	
CULTURA	L AFFINITY
Cultural Periods: Unknown prehistoric	and 20th century historic
Phases:	
· · · · · · · · · · · · · · · · · · ·	
FORM PREPARAT	ION AND REVISION
Date Name	Institutional Affiliation
<u>9/21/95 K. Pearce</u>	Panamerican Consultants, Inc.

GEORGIA ARCHAEOLOGICAL SURVEY

Official State
Site No. 91 12 7

te Site No.*	we 77	Site 1	Name none	Site Hu.
tit.Site No. ES-1		مدر مساوحه با با الاستان به منظم المساور به المساور به المساور به المساور به مساور به مساور به مساور به مساور ب	Photos See A	ttached
**************************************	<u> </u>			
tion (County_	Ware	Lat.	Lor	ng.
JTM References				· · · · · · · · · · · · · · · · · · ·
A 1,7 36,5 2,5	1 3,4 4.5 9	9.8.0 B		1 . 1 1
ZONE EASTING	NORTHING		EASTING	NORTHING
	. 1 1 . 1 . 1	la l	1 . []	1 . 1
Oranga Danasa dan	Δ,	ddress		<u>,,,,,,,,,,,,,,,,,,,,,,,,,,,,,,,,,,,,,</u>
Owner Rayonier			ve sea level	140 ft;Soil Type[s];Presen
<u>-</u>				tc.) The site lies in and
-	-			
				an 1899-1930 (approximate)
				re provided by a local
· · · · · · · · · · · · · · · · · · ·				He is 74 years old, and
المتعارض والمتعارض والمتعا				en totally destroyed by
			·-	has no potential for
				period still exist. No
			earch, but the	e informant's story is
nsistent with the l	cnown history	of the area.		
	_ <u></u>			
arks and Recommenda	ations No fur	ther study is re	commended. T	he site has been totally
stroyed by various	impacts, espe	<u>cially pine plan</u>	ting.	
Reference U.S.G.	S. Waycross W	est, GA	- , , , , , , , , , , , , , , , , , , ,	
ial Photo Reference	e			
tch Map of Site**	Scrile: 1" = 2	000 #	Offici	al Man
	`\	-		
•			<i></i>	
\(\frac{1}{4}\).			*****)
	- 0	BM 14 1	Piney Grove Ch [[f]	5. t.e. # 1
**				7,1
	<i>,</i> * :(161	
				Site # \$
			· · ·	
5			*)	THE STATE OF THE S
		ALE BOLD	• /	Eightmile Post BM 137
	-	8/ "	~140°	
			***	9
**			→	-5
6 Site Hy				2
	en de la companya de	-140- CANON		A STATE OF THE STA
1 no	····		(= = = = = = = = = = = = = = = = = = =	OT
	and an analysis of the same of			
	ن سد			
@Site#3				
			BM 11	
$= \{ (1, 1, \dots, n) \mid (2^n) = 1 \}$, shape and a second se			
	• • • • • • • • • • • • • • • • • • •	and the same of th		
The same of the sa	<u> </u>			major landmarks, and
•	o nearby sites	, access roads,	streams, and	major randmarks, and
wicate scale.				

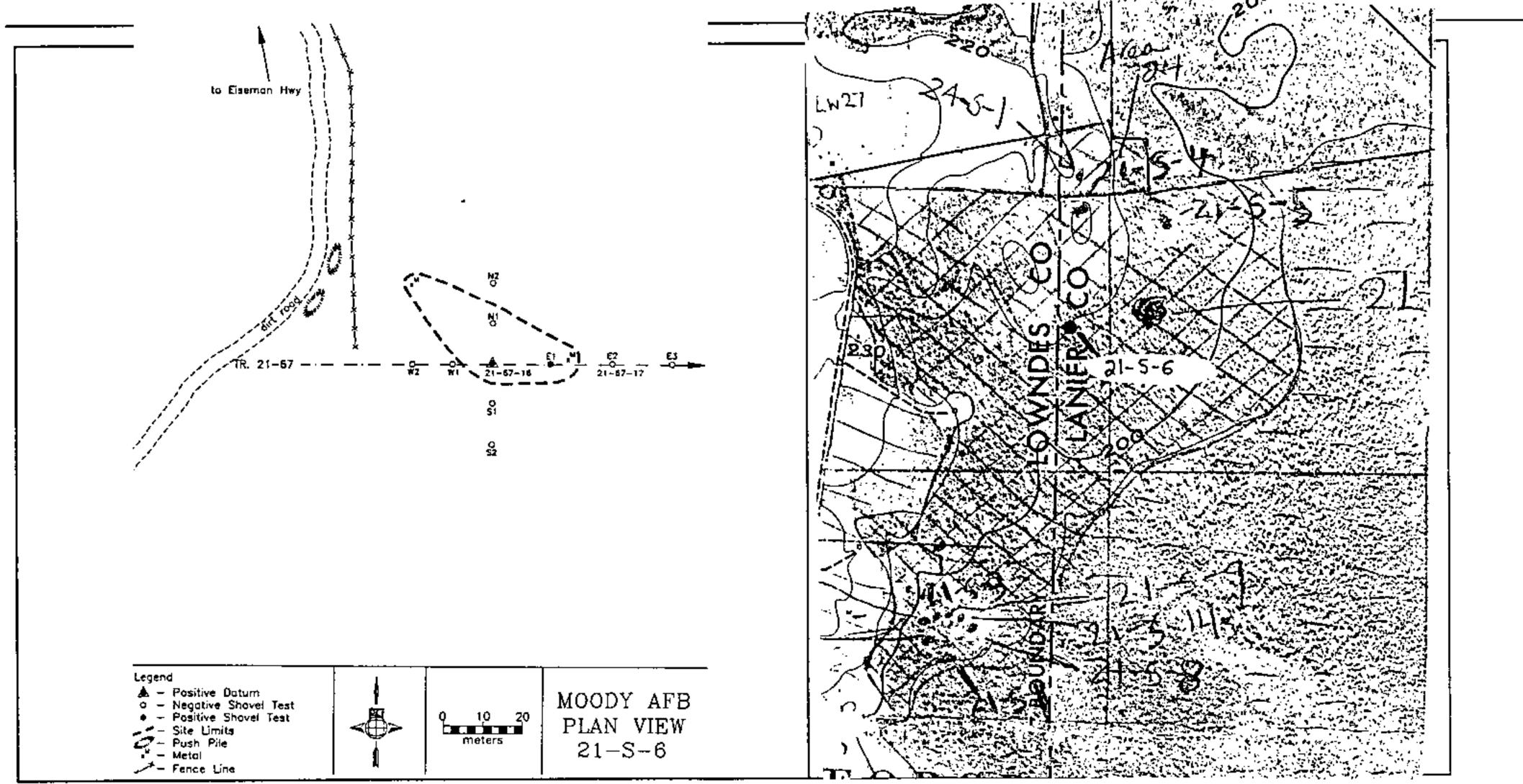
uplete all categories even if unknown (U/K), unavilable (U/A), incomplete (I/C), or attachment (S/A); explain if necessary.

RECORD OF MATERIALS

· · · · · · · · · · · · · · · · · · ·	Acc. No./Stor	age to be curated at South Ge	orgia
	 	College, Douglas, Georgia	
Subsequent Collections	Date	Acc.No./Storage	
ollector none known	•		
collector	· · · · · · · · · · · · · · · · · · ·	· · · · · · · · · · · · · · · · · · ·	
Collector		· · · · · · · · · · · · · · · · · · ·	
			···
Private Collections	•	•	
Collector <u>none known</u>	Address		
Type of Material			
Colloctor		· · · · · · · · · · · · · · · · · · ·	
Collector	Address		
type of Material		<u>, , , , , , , , , , , , , , , , , , , </u>	 .
		;	
Excavation Record	Date	Acc.No./Storage	=
Supervisor <u>none</u>			
upervisor	:		
	•		
Published Record <u>Repo</u>	orted in "Waycross Site Study"	Soil Systems, Inc. Marietta	a, GA
		· 	
	CULTURAL AFFINI tion <u>Early 20th century rails</u>	oad stop associated with a	•
urpentine processing m	tion <u>Early 20th century rails</u> ill. Artifacts from both struc	oad stop associated with a	
urpentine processing m	tion <u>Early 20th century rails</u> ill. Artifacts from both struc	oad stop associated with a	
rpentine processing m	tion <u>Early 20th century rails</u> ill. Artifacts from both struc	oad stop associated with a tures were found.	
urpentine processing m	tion <u>Early 20th century rails</u> ill. Artifacts from both struc	oad stop associated with a tures were found.	
Subsequent Classificat:	tion <u>Early 20th century rails</u> ill. Artifacts from both struction NATIONAL REGISTER OF HIST	oad stop associated with a tures were found. CORIC PLACES	torod
Subsequent Classificat:	tion Early 20th century rails ill. Artifacts from both struction NATIONAL REGISTER OF HIST n (circle appropriate response)	coad stop associated with a tures were found. CORIC PLACES : Yes No Nominated Regis	
Subsequent Classificat: Eligible for Nomination Justification Site ha	tion Early 20th century rails ill. Artifacts from both struction NATIONAL REGISTER OF HIST n (circle appropriate response) s been totally destroyed by pin	coad stop associated with a tures were found. CORIC PLACES : Yes No Nominated Register planting; many intact sites	
Subsequent Classificat: Eligible for Nomination Justification Site ha	tion Early 20th century rails ill. Artifacts from both struction NATIONAL REGISTER OF HIST n (circle appropriate response)	coad stop associated with a tures were found. CORIC PLACES : Yes No Nominated Register planting; many intact sites	
Subsequent Classificat: Eligible for Nomination Justification Site ha ame period still exist Cultural Significance	tion Early 20th century rails ill. Artifacts from both struction NATIONAL REGISTER OF HIST n (circle appropriate response) s been totally destroyed by pin	coad stop associated with a stures were found. CORIC PLACES : Yes No Nominated Register planting; many intact sites gained from further study.	
Subsequent Classificat: Subsequent Classification Subsequent Classificat	ill. Artifacts from both struction NATIONAL REGISTER OF HIST (circle appropriate response) s been totally destroyed by pinds no significant data are to be	coad stop associated with a stures were found. CORIC PLACES : Yes No Nominated Register planting; many intact sites gained from further study.	
Subsequent Classificat: Eligible for Nomination Justification Site ha ame period still exist Cultural Significance	ill. Artifacts from both struction NATIONAL REGISTER OF HIST (circle appropriate response) s been totally destroyed by pinds no significant data are to be	coad stop associated with a stures were found. CORIC PLACES : Yes No Nominated Register planting; many intact sites gained from further study.	
Subsequent Classificat: Eligible for Nomination Justification Site ha ame period still exist Cultural Significance	ill. Artifacts from both struction NATIONAL REGISTER OF HIST (circle appropriate response) s been totally destroyed by pinds no significant data are to be	coad stop associated with a stures were found. CORIC PLACES : Yes No Nominated Register planting; many intact sites gained from further study.	
Subsequent Classificat: Subsequent Classification Subsequent Classificat	ill. Artifacts from both struction NATIONAL REGISTER OF HIST (circle appropriate response) s been totally destroyed by pinds no significant data are to be	CORIC PLACES : Yes No Nominated Registe planting; many intact sites gained from further study. : Local State National	s fro
Subsequent Classificat: Eligible for Nomination Justification Site has ame period still exist Cultural Significance Justification none	NATIONAL REGISTER OF HIST in (circle appropriate response) s been totally destroyed by pir no significant data are to be (circle appropriate evaluation)	CORIC PLACES : Yes No Nominated Registe planting; many intact sites gained from further study. : Local State National PDATE Punch Card	Subm
Subsequent Classificat: Subsequent Classificat: Justification Site has ame period still exist Cultural Significance Justification none	ill. Artifacts from both struction NATIONAL REGISTER OF HIST (circle appropriate response) s been totally destroyed by pir no significant data are to be (circle appropriate evaluation)	CORIC PLACES : Yes No Nominated Register planting; many intact sites gained from further study. : Local State National PDATE Punch Card Contract/Proj. (Circle Re	Subm
Subsequent Classificat: Subsequent Classificat: Substitution Site has ame period still exist Cultural Significance Justification none	NATIONAL REGISTER OF HIST in (circle appropriate response) s been totally destroyed by pir no significant data are to be (circle appropriate evaluation)	CORIC PLACES : Yes No Nominated Registed Planting; many intact sites a gained from further study. : Local State National PDATE Punch Card Contract/Proj. (Circle Reyes)	Subm
Subsequent Classificat: Eligible for Nomination Justification Site has ame period still exist Cultural Significance Justification none	NATIONAL REGISTER OF HIST in (circle appropriate response) s been totally destroyed by pir no significant data are to be (circle appropriate evaluation)	CORIC PLACES : Yes No Nominated Register planting; many intact sites gained from further study. : Local State National PDATE Punch Card Contract/Proj. (Circle Re	Submispons No
Subsequent Classificat: Eligible for Nomination Justification Site has ame period still exist Cultural Significance Justification none	NATIONAL REGISTER OF HIST in (circle appropriate response) s been totally destroyed by pir no significant data are to be (circle appropriate evaluation)	CORIC PLACES : Yes No Nominated Registed Planting; many intact sites a gained from further study. : Local State National PDATE Punch Card Contract/Proj. (Circle Reyes)	Submispons No No
Subsequent Classificat: Eligible for Nomination Justification Site ha ame period still exist Cultural Significance Justification none	NATIONAL REGISTER OF HIST in (circle appropriate response) s been totally destroyed by pir no significant data are to be (circle appropriate evaluation)	CORIC PLACES : Yes No Nominated Register planting; many intact sites gained from further study. : Local State National PDATE Punch Card Contract/Proj. (Circle Re Yes Yes	Submant Submant No No

official Site Number: 9LN16

Institutional Site Number: 21-S-6 Site Name: _____ County: Lownder LANIER Map Name: Bemiss, 7.5' USGS or USNOAA UTM Zone: 17 UTM East: 291860-291900 UTM North: 3429450 Owner: US Air Force Address: Moody Air Force Base Site Length: 10 meters Width: 25 meters Elevation: + - 64 meters Orientation: 1 N-S 2. E-W 3. NE-SW 4. NW-SE 5. Round 6. Unknown Kind of Investigation: 1. Survey 2. Testing 3. Excavation 4. Documentary 5. Hearsay 6. Unknown 7. Amateur Standing Architecture: 1. Present 2. Absent Site Nature: 1. Plowzone 2. Subsurface 3. Both 4. Only Surface Known 5. Unknown 6. Underwater Midden: 1.Present 2.Absent 3.Unknown Features: 1.Present 2.Absent 3.Unknown Percent Disturbance: 1. None 2. Greater than 50 3. Less than 50 4. Unknown Type of Site (Mill, Mound, Quarry, Lithic Scatter, etc.): Prehistoric scatter and historic turpentine industry Topography (Ridge, Terrace, etc.): Coastal Plain Current Vegetation (Woods, Pasture, etc.): Pine and hardwood mixed Additional Information: Site is located about 50 m from a dirt road which leads found in subsurface context, while many Prehistoric material <u> Eiseman HWY.</u> trees in the area demonstrate evidence of Turpentine industry to Eiseman Hwy



SKETCH MAP

(Include sites, roads, streams, landmarks)

OFFICIAL MAP
(Xerox of proper map)

State Site Number: 9LN16 Institutional Site Number: 21-S-6 Public Status: 1. National Historic Landmark 2. National Natural Landmark 3. Georgia Register 4. Georgia Historic Trust 5. HABS 6. HAER
National Register Standing: 1. Determined Eligible 2. Recommended Ineligible 3. Recommended Eligible 4. Nominated 5. Listed 6. Unknown 7. Removed
National Register Level of Significance: 1. Local 2. State 3. National
Preservation State (Select up to Two): 1. Undisturbed 2. Cultivated 3. Eroded 4. Submerged 5. Lake Flooded 6. Vandalized 7. Destroyed 8. Redeposited 9. Graded 10. Razed
Preservation Prospects: 1. Safe 2. Endangered by: Logging 3. Unknown
RECORD OF INVESTIGATIONS Supervisor: J. Grover Affiliation: Panamerican Consultants Date: September 21, 1995 Report Title: Cultural Resources Survey and Site Evaluation of 3,600 Acres on Grand Bay Ordnance Range and Moody Air Force Base, Georgia
Other Reports:
Artifacts Collected: See Report
Location of Collections: <u>UGA</u> Location of Field Notes: <u>UGA</u> Private Collections:
Name:Address:
CULTURAL AFFINITY Cultural Periods: unknown prehistoric and 19th/20th century historic
Phases:
FORM PREPARATION AND REVISION Date Name Institutional Affiliation

Panamerican Consultants, Inc.

9/21/95 K. Pearce

1990

Official Site Number: 97N 84

Official State Site No. 9 TN84

Institutional Site Number: 525 Site Name Youngblood 5

County: Turner Map Name: Cuffiction USGS OR USNOAA

UTM Zone: 17 UTM East: 238817 UTM North: 3505041 Owner: R.E. Youngblood Address: Ashburn, GA Site Length: Unknown meters

Unknown meters Elevation: + - 127 meters

Orientation: 1. N-S

1. Survey 2. Testing

2.E-W 3. NE-SW 4. NW-SE 5. Round 6. Unknown 3. Excavation

Kind of Investigation:

6. Unknown 7. Amateur

4. Documentary 5. Hearsay **Standing Architecture:**

1. Present 2. Absent

Site Nature: 1. Plowzone

2. Subsurface 3. Both 4. Only Surface Known

5. Unknown

6. Underwater

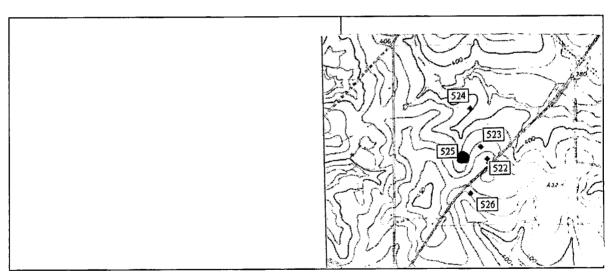
Midden: 1. Present 2. Absent 3. Unknown Features: 1. Present 2. Absent 3. Unknown Percent Disturbance: 1. None 2. Greater than 50 3. Less than 50 4. Unknown Type of Site (Mill, Mound, Quarry, Lithic Scatter, etc.): Turpentine Still and Dam

Topography (Ridge, Terrace, etc.): Springhead and Slope

Current Vegetation (Woods, Pasture, etc.) Wooded

Additional Information: This site was a turpentine still and dam on a small

springhead. Site is largely destroyed.



SKETCH MAP (Include sites, roads, streams, landmarks)

OFFICIAL MAP (Xerox of proper map)

State Si	te Number:	9TN 84 II	nstitutional Site Num	ber: <u>525</u>	
Public S	Status:1. Na 3. Ge	ational Historic corgia Register	c Landmark 2. Nation 4. Georgia Historic	al Natural Lands Trust 5. HABS	mark 5 6. HAER
Nationa 3	l Register S	Standing: 1. D nded Eligible	etermined Eligible 2. 4. Nominated 5. List	Recommended I ed 6. <u>Unknown</u>	neligible 7. Removed
Nationa	l Register L	evel of Signif	icance: 1. Local	2. State	3. National
4	. Submerge	(Select up to 7 d 5. Lake Floo 10. Razed	(wo): 1. Undisturbed oded 6. Vandalized		3. Eroded 8.Redeposited
Preserva	ation Prosp		ife 2. Endangered by known		
Other R Artifacts Location Private (litle: Flint eports: S Collected: a of Field No Collections:	D.T. River Basin A None Location otes: GASF, 1	D OF INVESTIGAT Affiliation: LAMAR chaeological Survey, on of Collections: N/A University of Georgia,	Institute Date: Phase 2	<u>2005</u>
Other R Artifacts Location Private C Name: Cultural	litle: Flint eports: S Collected: a of Field No Collections:	D.T. River Basin A None Location otes: GASF, 1 Address: CU istoric	Affiliation: LAMAR rchaeological Survey, on of Collections: N/A University of Georgia,	Institute Date: Phase 2 A Athens	<u>2005</u>
Other R Artifacts Location Private C Name: Cultural	Periods: H	D.T. River Basin A None Location otes: GASF, I Address: CU istoric Centuries	Affiliation: LAMAR rchaeological Survey, on of Collections: N/A University of Georgia,	Institute Date: Phase 2 A Athens	<u>2005</u>
Other R Artifacts Location Private C Name: Cultural	Periods: H	D.T. River Basin A None Location otes: GASF, I Address: CU istoric Centuries	Affiliation: LAMAR rehaeological Survey, on of Collections: N/A University of Georgia, LTURAL AFFINITY	Institute Date: Phase 2 A Athens	- -

Official S	tate
Site No	916168
	revisit

Official Site Number: 9LG168- REVISIT

Institutional Site Number: Site Name: 9しいしゃ
County: Long Map Name: Glennville NE USGS OR USNOAA
UTM Zone: 17 UTM East: 423595 UTM North: 3534175
Owner:Address:
Site Length: 60 meters Width: 20 meters Elevation: +- 35 meters
Orientation: 1. N-S 2. E-W 3. NE-SW 4. NW-SE 5. Round 6. Unknown
Kind of Investigation: 1. Survey 2. Testing 3. Excavation 4. Documentary
5. Hearsay 6. Unknown 7. Amateur
Standing Architecture: 1. Present 2. Absent
Site Nature: 1. Plowzone 2. Subsurface 3. Both 4. Only Surface Known
5. Unknown 6. Underwater
Midden: 1. Present 2. Absent 3. Unknown Features: 1. Present 2. Absent 3. Unknown
Percent Disturbance: 1. None 2. Greater than 50 3. Less than 50 4. Unknown
Type of Site (Mill, Mound, Quarry, Lithic Scatter, etc.): turpentine collection station
tarpenate Concentration
Topography (Ridge, Terrace, etc.): ridge side slope
Current Vegetation (Woods, Pasture, etc.): partially wooded
Additional Information: Herty cup midden, 0.3 x 3.5 m tench feature, 2 m x 2m flattened ferrous metal
and historic materials (n=339)
Transact
Sterile shavel test O Meters 30 Positive shavel test/bag number All site cirvations are within
50 cm of datum elevation
Testing phase test mult (U1,U2,U3 are 1'x 2 m, U4 is 1 x 3 m) —— Site boundary
Large metal 1 1 1 1 1 1 1 1 1 1 1 1 1 1 1 1 1 1 1
T49 O object Limit of Heaty 12
cup midden
Trench /
$748 \rightarrow 0 0 402 0 0 0 0 0 0 0 0 0 $
Depression Depression
T47→0
T40→0
The state of the s
TEST UNIT PROFILE
TEST UNIT PROFILE 1 Derk brown (7.5YR 3/2) sandy loam
TEST UNIT PROFILE
TEST UNIT PROFILE 1 Dark brown (7.5YR 3/2) sandy loam II Grayish brown (10YR 5/2) stity sand III White (10YR 8/1) stity sand
TEST UNIT PROFILE 1 Dark brown (7.5YR 3/2) sandy loam II Grayish brown (10YR 5/2) sthy sand III White (10YR 8/1) sthy sand III
TEST UNIT PROFILE 1 Dark brown (7.5YR 3/2) sandy loam II Grayish brown (10YR 5/2) attry sand III White (10YR 8/1) silty sand
TEST UNIT PROFILE 1 Dark brown (7.5YR 3/2) sandy loam II Grayish brown (10YR 5/2) sthy sand III White (10YR 8/1) sthy sand III

	ational Historic Landma eorgia Register	ark 4. Georgia Hist		Vatural Landmai 5. HABS	k 6. HA
•	Standing: 1. Determined commended Eligible	l Eligible 4. Nominated	2. Recomme 5. Listed	nded Ineligible 6. Unknown	7. Ren
National Register I	Level of Significance:	1. Local		2. State	3. Nat
Preservation State 4. Submerge 9. Graded	• ,	 Undisturbed 6. Vand 	_	Itivated 3. Estroyed 8. Red	croded leposited
Preservation Prosp	ects: 1. Safe 3. Unknown	2. Endangered	y: military	activity	
Report Title: Espen	Markham Affiliation: shade, C., V.Markham, ing at Fort Stewart in B	and J. Holland,	sociates 1999, Ft. Ste	wart Testing D.	
Other Reports:					•
A = 42 C = 4 = 7	1 1 1 1 1			٠	· A ·
(n=3); Herty Cup fra mortar (n=4); tin fra	bottle glass of various gments (n=234); machingments (n=1); cut and vectrical wire (n=4); ferroscions: temporarily otes: temporarily TRunknown	ne-made, and un vire nails (n=23)	identified br turpentine re ert, machine	ick fragments (resin (n=27); unices part, and strap (1=19), modelin=19), modelin=19), modelin=19)
(n=3); Herty Cup framortar (n=4); tin frametal (n=9); non-elected Location of Collected Location of Field N	igments (n=234); machingments (n=1); cut and vectrical wire (n=4); ferroscions: temporarily otes: temporarily TR	ne-made, and un vire nails (n=23) us metal plow pa	identified br turpentine re ert, machine	ick fragments (resin (n=27); unices part, and strap (1=19), model dentified n=3)
(n=3); Herty Cup fra mortar (n=4); tin fra metal (n=9); non-ele Location of Collect Location of Field N Private Collections	igments (n=234); machingments (n=1); cut and vectrical wire (n=4); ferrore ions: temporarily cotes:temporarily TR Address:Address:	ne-made, and un vire nails (n=23) us metal plow pa	identified branchine reactions anta, GA, ta, G	ick fragments (resin (n=27); unices part, and strap (1=19), model dentified n=3)
(n=3); Herty Cup fra mortar (n=4); tin fra metal (n=9); non-ele Location of Collect Location of Field N Private Collections:	igments (n=234); machingments (n=1); cut and vectrical wire (n=4); ferrore ions:temporarily TR ions:temporarily TR unknown Address: CUI wentieth century	ne-made, and unvire nails (n=23) ous metal plow particle. C. Garrow, Atlan	identified branchine reactions anta, GA, ta, G	ick fragments (resin (n=27); unices part, and strap (1=19), model dentified n=3)
(n=3); Herty Cup fra mortar (n=4); tin fra metal (n=9); non-ele Location of Collect Location of Field N Private Collections Name: Cultural Periods: _t Phases:unidentif	igments (n=234); machingments (n=1); cut and vectrical wire (n=4); ferrore ions:temporarily	ne-made, and unvire nails (n=23) ous metal plow particle. C Garrow, Atlandar TURAL AFFIN	identified branchine reart, machine anta, GA, ta, GA, Ta	ick fragments (resin (n=27); unices part, and strap (i=19), moderated in=3)

.

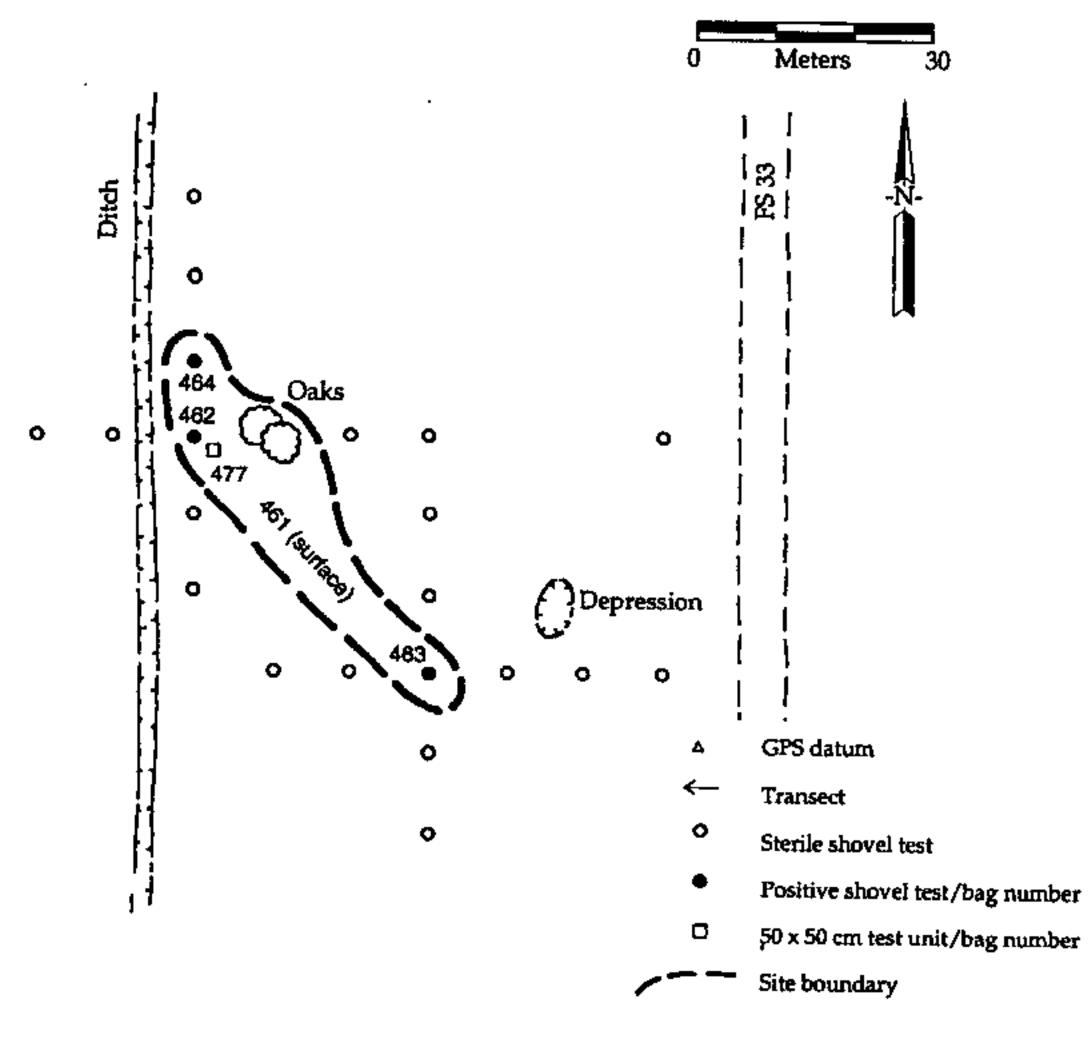
.

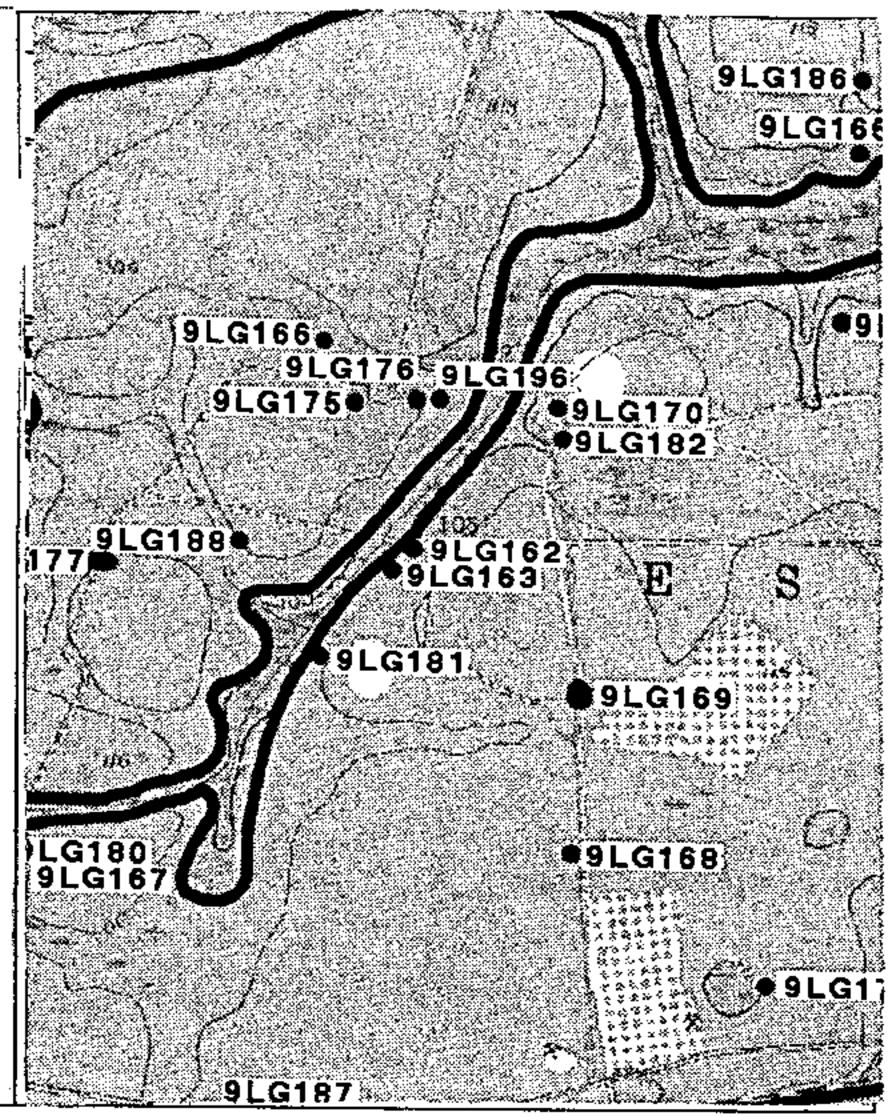
1990

Official Site Number: 9LG168

Official State
Site No. 9LG168

Institutional Site Number:	2012 - 3	Site Name:	E12-HS 3		
County: Long	Map Name:	Glennville	NE	USGS (or USNOAA
UTM Zone: 17 UTM Ea	st: 423595		UTM North: 3534	175	
Owner: United States Army	Ad	dress:			
Site Length: 60 meters	Width: 20	met	ers Elevation: +	- 34	meters
Orientation: 1. N-S 2. E-W	3. NE-SW	4. NW-SI	E 5. Round	6. Unknow	_
Kind of Investigation: 1. Survey	2. Testir	ng 3.	Excavation	4. Documenta	
5. Hearsay	y 6. Unkn	own 7.	Amateur		
Standing Architecture: 1. Presen	t <u>2. At</u>	sent			
Site Nature: 1. Plowzone 2.	Subsurface	3. Both	4. Only Surface	Known	
5. Unknown 6.	Underwater		<u>-</u>		
Midden: 1. Present 2. Absent	3. Unknov	vn Feati	ires: 1. Present	2. Absent	3. Unknown
Percent Disturbance: 1. None	2. Greater th				
Type of Site (Mound, Mill, Quan	ry, Lithic Scatt	ter, etc.): Pos	sible turpentine p	processing site	and the second
					-
Topography (Ridge, Terrace, etc): Upland flat			···	-
	· · · · · · · · · · · · · · · · · · ·				
Current Vegetation (Woods, Past	ure, etc.): Pine	e/scrub			
···, u		, <u>,</u>			
Additional Information:		· · · · · · · · · · · · · · · · · · ·			
					
	·	······	<u> </u>		





SKETCH MAP
(Include sites, roads, streams, landmarks)

OFFICIAL MAP (Xerox of proper map)

TANDAR DOUBLE A PRODUCT A NUMBER OF CASE

FORWI PREPARATION AND REVISION						
Date 10/22/97	Name Brandy K. Garrow	Institutional Affiliation TRC Garrow Associates, Inc.				
** .~ 	· · · · · · · · · · · · · · · · · · ·					

Official State
She No. 9 BN 250

Official Site Number: 98,250

Institutional Site Number: C9.3 Locus 14 Site	Name:
County: Bryan Map Name: Meldrim S	W <u>USGS</u> or USNOAA
UTM Zone: 17 UTM East: 457459	UTM North: 3548050
Owner: US Army Address: Fort S	Stewart
Site Length: 155 meters Width: 95 me	eters Elevation:+ - + 12.2 meters
Orientation: 1. N-S 2. E-W 3. NE-SW	4. NW-SE 5. Round 6. Unknown
Kind of Investigation: 1. Survey 2. Testing	3. Excavation 4. Documentary
5. Hearsay 6. Unknown	n 7. Amateur
Standing Architecture: 1. Present <u>2. Absent</u>	
Site Nature: 1. Plowzone 2. Subsurface	3. Both <u>4. Only Surface Known</u>
5. Unknown 6. Underwater	
Midden: 1.Present 2.Absent 3.Unknown Fea	atures: 1.Present 2.Absent <u>3.Unknown</u>
Percent Disturbance: 1. None 2. Greater than 50	3. Less than 50 4.Unknown
Type of Site (Mill, Mound, Quarry, Lithic, etc.): Historic	scatter with concrete foundation
Topography (Ridge, Terrace, etc.): Ridge	
Current Vegetation (Woods, Pasture, etc.): Pines with n	nixed hardwoods
Additional Information: This site probably represents	a house site with a nearby turpentine collection
center. The two activities areas are connected by an old la	ane. Some material was not collected.
	*45
	30
/ YO	
	Coccision of the Coccis
	Locus 228
	Locus 15 Locus 16
	Locus 17
	O Rio OT Locus 20
Legend . Positive walkover datum	Locus 23
- Positive walkover test	1.00 26
- Negative walkaver test - Positive shovel test - Negative shovel test - Positive shovel test	Tocasou Strickland Cem.
O - Negative shovel test - Site limits - Surface actifact - Surface actifact	Local Z8

SKETCH MAP

C - Concrete pod

S - Fence post

🔆 – Metal scatter

SITE MAP

(Include sites, roads, streams, landmarks)

OFFICIAL MAP
(Xerox of proper map)

State Site Number:	9Bn 250	Institutional Site Numbe	r: <u>C9.3 Locus 1</u>	4
Public Status:	 National Historic Georgia Register 	Landmark 4. Georgia Historic Trust	2. National Na 5. HABS	tural Landmark 6. HAER
National Register S 3. Rec	standing: 1. Dete commended Eligible	ermined Eligible 4. Nominated 5. Listed	2. Recommend 6. Unknown	
National Register I	Level of Significance:	1. Local	2. State	3. National
Preservation State 6 4. Submerge 9. <u>Graded</u>	•	 Undisturbed Vandalized 7. Destroyed 	 Cultivated Redeposited 	3. Eroded
Preservation Prosp	ects: 1. Safe 3. Unknown	2. Endangered by: Future milit	tary activity, and	logging
	RECOI	RD OF INVESTIGATIONS		
_	er Grover gical Investigations at l	Affiliation: Panamerican Construction Fort Stewart, D.O. 3	ıltants Date:	11/12/99
Artifacts Collected:	glass, whiteware, All	oany/Bristol stoneware		
Location of Field N	otes: CRM Office, Er	vironmental Division, DPW, For evironmental Division, DPW, For	ort Stewart	
	Addres	SS:	· <u></u>	
	CU	JLTURAL AFFINITY		
Cultural Periods: <u>F</u>	listoric		<u> </u>	
Phases: 19 th /20 th Ce	ntury			
•	FORM PRI	EPARATION AND REVISIO	N	
Date 2/8/99	Na Meghan A		Institutional Af anamerican Cons	
				

•	ARCHAEOLOGICAL S		Sita No. 317
State Site No.* <u>9MC</u> <u>3/7</u> Instit.Site No	Site Name	coscult Hammeck	The same of the sa
cation (County McIntesh	Lat	Long.	

ZONE

NORTHING

Address

ZONE EASTING

Remarks and Recommendations

Owner

EASTING

NORTHING

Description (Acreage			
Condition and Use; Intrusion	ns;Topography;Vegeta	tion; Erosion, Etc.) Site	E is situated
along the NW shoreline ex	f Cult Hammock. Sh	ell is exposed along	a 40m stretch
of the shoreline, 10-30cm	m thick. Scattered	low middens run 30m	inland. A
defunct still eccupies the	he southern end of	the site.	
· · · · · · · · · · · · · · · · · · ·			
·			
		· · · · · · · · · · · · · · · · · · ·	
	<u> </u>	·	<u> </u>
	 		

Map Reference USGS TOPO. SAPELO SOUND QUAD. 7.5 minute series 1954
Aerial Photo Reference

Sketch Map of Site**

Official Map

Cour Haynar

BARBOUR SILAND


*Show relationship to nearby sites, access roads, streams, and major landmarks, and indicate scale.

*Complete all categories even if unknown (U/K), unavilable (U/A), incomplete (I/C), or see attachment (S/A); explain if necessary.

RECORD OF MATERIALS

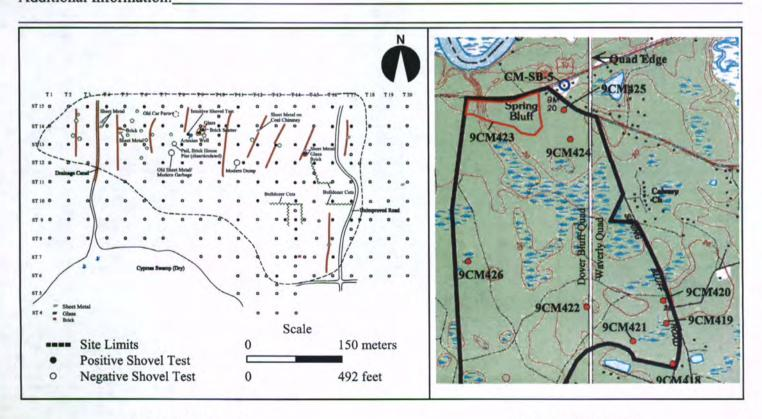
Collected by Survey <u>1 grit tem</u>	p. complicated stamp.		
		······································	
	Acc. No./Storag	e31114	UGA
ubsequent Collections ollector	Date	Acc	c.No./Storage
ollector			
rivate Collections ollector		•	
ype of Material	Address		
ollector ype of Material	Address		
cavation Record pervisor pervisor	Date	Acc	.No./Storage
ıblished Record	•		
			#
reliminary Classification	CULTURAL AFFINITY		
bsequent Classification		<u>-</u>	
NAT: ligible for Nomination (circle stification	IONAL REGISTER OF HISTOR appropriate response):	-	ated Registered
ltural Significance (circle apustification	ppropriate evaluation):	Local State	National
	FORM COMPLETION/UPDA	TE	
Name Prof. 8-84 C.B.DePratter PH		ontract/Proj. NSF	Punch Card Submit (Circle Response) Yes No Yes No
		· · · · · · · · · · · · · · · · · · ·	Yes No Yes No
		····	Yes No

	GEORGIA AJ	RCHAEOLOGIC.	AL SURVEY		fficial State
State Site No	9 Ci 28	Site N	ame السابات	15 BURG \$	te Na. 9c; 28
Instit.Site No	1 Ci 28 (SGC)	Site P			
Location and Descri	Lption (County<	CLINCH	Lat	L	ong.
UTM	17 355200	340635	<u> </u>	··	<u>.</u>
BRICK,	GLASS CERA	MIC AND	METALLIC	DEBRIS	SCATTERED
	& SE OF B	·			
1N F	IELD. REM	AINS OF	1974 & E	ARLY 10	TH CENTURY
TURR	ENTING STI	LL SETT	LENENT		26 m 4
	<u></u>				70M
SE MIKE RO	SERS FARGO	FOR M	ORE INFOR	MOTTAN	
Owner	Ad	dress			
Present Condition	······································				······································
					
		- <u>-</u>			
Remarks and Recomme	endations				
Map Reference C	0600	(256.	1961		
Aerial Photo Refer					
		Sketch Map			
					
	}				
		·	· <u></u>	<u> </u>	
Chara na la de la la de la company					
Show relationship indicate scale.	to nearby sites,	access roa	ds, streams,	and major la	andmarks, and
bserver	In	stit	· · · · · · · · · · · · · · · · · · ·	Date	
				Tron	iell_
				And	175



Official Site Number: 9CM423

Institution Site Number: RSW-8		Site Name:		
County: Camden	_ Map Name:	Waverly and Dover B	luff	USGS or USNOAA
UTM Zone: 17 UTM Eas	t: 439846	UTM Nort	h: 3441278	
Owner:		Address:		
Site Length: 525 meter	s Width: 300	meters Eleva	tion 7	meters
Orientation: 1. N-S 2. E	-W 3. NE-SW	4. NW-SE	5. Round	6. Unknown
Kinds of Investigation: 1. St			4. Document	tary
Standing Architecture: 1. Prosite Nature: 1. Plowzone 5. Unknown	2. Subsurface 3		Surface Know	/n
Midden: 1. <u>Present</u> 2. Abser Percent Disturbance: 1. None Type of Site (Mill, Mound, quarry,	3. Unknown 2. Greater than	3. Less than 5	60 4. Unk	nown
Topography (Ridge, Terrace, etc.)	marine terrace			
Current Vegetation (Woods, Pastunderstory of vines	ure, etc.): Pine and	hardwoods with live	oak hammock	s scattered throughout,
Additional Information:				



SKETCH MAP

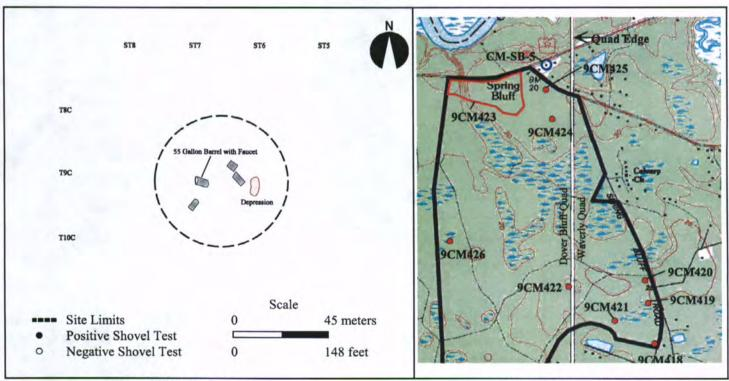
(Include sites, roads, streams, landmarks)

OFFICIAL MAP (Xerox of proper map)

State Site Numb	er: 9CM423 Institutiona	Site Number: RSW-8
Public Status:	National Historic Landmark Georgia Register	
	er Standing: 1. Determined Eligible nmended Eligible 4. Nominated	
National Registe	er Level of Significance: 1. Loca	1 2. State 3. National
4. Subme	tte (Select up to Two): 1. Undisturberged 5. Lake Flooded 6. Vanded 10. Razed	
Preservation Pro	ospects: 1. Safe 2. Endangere 3. Unknown	ed by: Development
	RECORD OF I	NVESTIGATION
Supervisor: Bet	th Gantt Affiliation: R	
Report Title: P	hase I Cultural Resource Survey of Sp	ring Bluff Tract, Camden County, Georgia
Other Reports:_		
Artifacts Collec		
Location of Col	lections: R. S. Webb & Associates, H	olly Springs, GA (temporary)
Location of Fiel	d Notes: R. S. Webb & Associates, H	olly Springs, GA (temporary)
Name:		
Cultural Periods	CULTURA s: Unknown Prehistoric and late 19 th /ea	AL AFFINITY arly to mid-20th century
Phases:		
	FORM PREPARA	TION AND REVISION
Date	Name	Institutional Affiliation
02-09-07	Lorrie Whittemore Jerome	R.S. Webb & Associates
	-	

Official Site Number: 9CM426

Institution Site Number: RSW-11 Site Name: USGS or USNOAA County: Camden Map Name: Waverly UTM Zone: 17 UTM East: 439617 UTM North: 3440252 Owner: Address: Site Length: 60 meters Width: 60 meters Elevation 8 6. Unknown Orientation: 1. N-S 2. E-W 3. NE-SW 4. NW-SE 5. Round Kinds of Investigation: 2. Testing 3. Excavation 4. Documentary 1. Survey 5. Hearsay 6. Unknown 7. Amateur Standing Architecture: 1. Present 2. Absent Site Nature: 1. Plowzone 2. Subsurface 3. Both 4. Only Surface Known 5. Unknown 6. Underwater Midden: 1. Present 2. Absent 3. Unknown Features: 1. Present 2. Absent 3. Unknown 3. Less than 50 Percent Disturbance: 1. None 2. Greater than 50 4. Unknown Type of Site (Mill, Mound, quarry, Lithic Scatter, etc.): naval store/portable turpentine still Topography (Ridge, Terrace, etc.): swamp Current Vegetation (Woods, Pasture, etc.): Pine and cypress with an understory of palmetto, titi, and sweet bay Additional Information: 55 gallon barrel with faucet with depressions in the ground where vats were located. No artifacts were collected.



SKETCH MAP

(Include sites, roads, streams, landmarks)

OFFICIAL MAP (Xerox of proper map)

State Site Numbe	r: 9CM426 Institutional	Site Number: RSW-11
Public Status:	 National Historic Landmark Georgia Register 4. Georgia Historic 	
National Register 3. Recomm	Standing: 1. Determined Eligible 2 mended Eligible 4. Nominated 5	. Recommended Ineligible . Listed 6. Unknown 7. Removed
National Register	Level of Significance: 1. Local	2. State 3. National
4. Submer	e (Select up to Two): 1. Undisturbed rged 5. Lake Flooded 6. Vanda 10. Razed	
Preservation Pros	spects: 1. Safe 2. Endangered 3. Unknown	by: Development
	RECORD OF IN	VESTIGATION
Supervisor: Beth		S. Webb & Associates Date: 02-09-07
		ring Bluff Tract, Camden County, Georgia
Artifacts Collect		
Location of Colle	ections: R. S. Webb & Associates, Ho	lly Springs, GA (temporary)
	ns:	lly Springs, GA (temporary)
Name:		
Cultural Periods	CULTURA: Mid-20th century	L AFFINITY
Phases:		
100		ION AND REVISION
Date	Name	Institutional Affiliation
02-09-07	Lorrie Whittemore Jerome	R.S. Webb & Associates

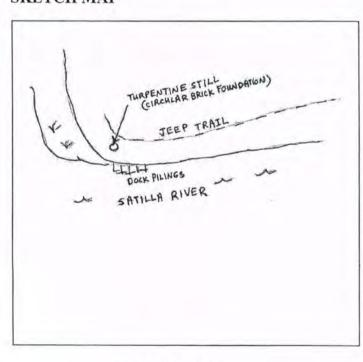
Official State
Site No. 9CM382

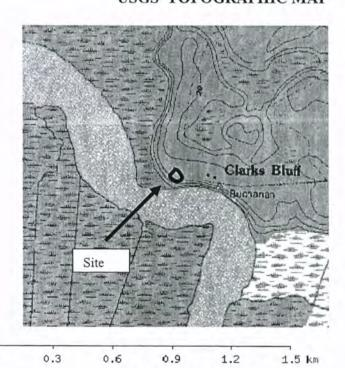
Official Site Number: 90m382

Institutional Site Number: CMCR094 Site Name: Clarks Bluff Turpentine Still County: Camden Map Name: Jerusalem (1:24,000) USGS or USNOAA UTM Zone: 17 UTM East: 422262E UTM North: 3423020N Owner: James Vann Address: PO Box 1090, Woodbine, GA 31569 Site Length: c. 30 meters Width: c. 30 meters Elevation: +- 5 meters Orientation: 1. N-S 2. E-W 3. NE-SW 4. NW-SE 5. Round 6. Unknown 2. Testing 3. Excavation 4. Documentary Kind of Investigation: 1. Survey 5. Hearsay 6. Unknown 7. Amateur Standing Architecture: 1. Present 2. Absent 2. Subsurface 3. Both 4. Only Surface Known Site Nature: 1. Plowzone 5. Unknown 6. Underwater Midden: 1. Present 2. Absent 3. Unknown Features: 1. Present 2. Absent 3. Unknown 1. None 2. Greater than 50 Percent Disturbance: 3. Less than 50 4. Unknown Type of Site (Mill, Mound, Quarry, Lithic Scatter, etc.): Turpentine still ruins with historic artifact scatter **Topography** (Ridge, Terrace, etc.): Low upland terrace overlooking Satilla River. Current Vegetation (Woods, Pasture, etc.): Mixed pine/hardwood, moderate underbrush... Additional Information: Circular brick structure about x courses high and 2-3 meters diameter. Surrounding surface scatter of bricks, whiteware, amethyst glass.

SKETCH MAP

USGS TOPOGRAPHIC MAP





SKETCH MAP (Include sites, roads, streams, landmarks)

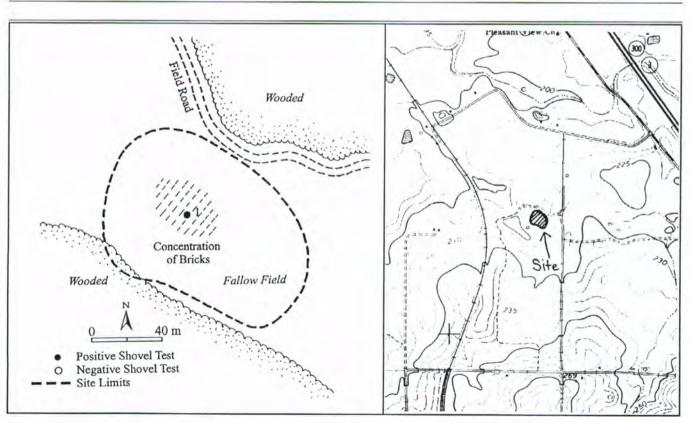
OFFICIAL MAP (Xerox of proper map)

State Site Number: 9Cm382 Institutional Site Number: CMCR094
Public Status: 1. National Historic Landmark 2. National Natural Landmark 3. Georgia Register 4. Georgia Historic Trust 5. HABS 6. HAER
National Register Standing: 1. Determined Eligible 2. Recommended Ineligible 3. Recommended Eligible 4. Nominated 5. Listed 6. Unknown 7. Removed
National Register Level of Significance: 1. Local 2. State 3. National
Preservation State (Select up to Two): 1. Undisturbed 2. Cultivated 3. Eroded 4. Submerged 5. Lake Flooded 6. Vandalized 7. Destroyed 8. Redeposited 9. Graded 10. Razed
Preservation Prospects: 1. Safe 2. Endangered by:
RECORD OF INVESTIGATIONS Supervisor: Carolyn Rock Affiliation: Valdosta State University Date: 2 Apr 2006 Report Title: An Archaeological Site Inventory and Survey of Camden County, Georgia
Other Reports:
Artifacts Collected: None collected. Noted were 3 whiteware fragments, 1 amethyst glass, several Herty cup fragments. Location of Collections: Location of Field Notes: temporarily at 128 Buntin St., Woodbine, GA 31569 Private Collections: None
Name:Address:
CULTURAL AFFINITY Cultural Periods: Historic
Phases: Late nineteenth - early twentieth century
FORM PREPARATION AND REVISION Date Name Institutional Affiliation 8 Apr 2006 Carolyn Rock Valdosta State University

•

Official Site Number: 9m2221

Institutional Site Number: FS 7 Site Name: County: Mitchell Map Name: Camilla USGS OR USNOAA UTM Zone: 19 UTM East: 0770606 UTM North: 3452664 Address: Site Length: 130 meters Width: 90 meters Elevation: +-66 meters Orientation: 1. N-S 2. E-W 3. NE-SW 4. NW-SE 5. Round 6. Unknown Kind of Investigation: 1. Survey 2. Testing 3. Excavation 4. Documentary 5. Hearsay 6. Unknown 7. Amateur Standing Architecture: 1. Present 2. Absent Site Nature: 1. Plowzone 2. Subsurface 3. Both 4. Only Surface Known 5. Unknown 6. Underwater Midden: 1. Present 2. Absent 3. Unknown Features: 1. Present 2. Absent 3. Unknown Percent Disturbance: 1. None 2. Greater than 50 3. Less than 50 4. Unknown Type of Site (Mill, Mound, Quarry, Lithic Scatter, etc.): House Topography (Ridge, Terrace, etc.): Upland flat Current Vegetation (Woods, Pasture, etc.): Floodplain Additional Information: According to the 1920 soils map and 1940s photos there used to be two houses located in this area. The artifacts are numerous and widely scattered and appear to be the remains of the two houses. The remains have been extensively plowed and smeared together. Artifact types range from amethyst glass to plastic checkers so the houses must have been occupied for several decades.



SKETCH MAP (Include sites, roads, streams, landmarks)

OFFICIAL MAP (Xerox of proper map)

eport Title: <u>Archeological Survey of a Proposed 265 Acre Industrial Park, Mitchell County, Georgia.</u>
ther Reports:
rtifacts Collected: 35 whiteware, 1 yellowware, 4 stoneware, 57 bottle glass, 1 milk glass,
depression glass, 1 UD metal, 1 head to ball peen hammer, 2 brick, 1 mortar, 1 plastic checker
ocation of Collections: Laboratory of Archeology, University of Georgia, Athens
ocation of Field Notes: Laboratory of Archeology, University of Georgia, Athens
rivate Collections:
lame:Address:
CULTURAL AFFINITY
Cultural Periods: late 19th to mid 20th century
'hases:

FORM PREPARATION AND REVISION

Date

Name

Institutional Affiliation

July 31, 2006 Thomas H. Gresham

Southeastern Archeological Services, Inc.

GEORGIA	Official State ARCHAEOLOGICAL SURVEY Site No. 9000
66	Site Name Turpentino Still

	Site N t.Site		90	- 66	Site Na Site Ph	me Turpe otos	ntrie S	
Locat UT	ion M Refer			arlton	Lat	Lon	g	
•	ZONE	EASTIN	6.00	3,41,91,00 NORTHING		STING	NORTHING	
Owner Address;Site Elevation, above sea level 36m ;Soil Type[s];Presen Condition and Use;Intrusions;Topography;Vegetation;Erosion,Etc.)								
	<u> </u>		mendations	3	• • • • • • • • • • • • • • • • • • •			
			rence	•	7	inner		
Sketc	h Map o	or 518	e**			Officia	и мар	
	•							
	•						· • · • · • · • · • · • · • · • · • · •	
			·					
			·					

^{**}Show relationship to nearby sites, access roads, streams, and major landmarks, and indicate scale.

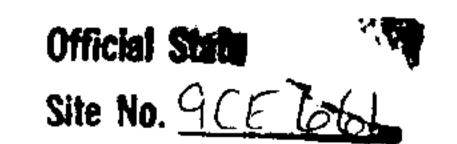
^{*}Complete all categories even if unknown (U/K), unavilable (U/A), incomplete (I/C), or see attachment (S/A); explain if necessary.

State	Site	No.	90-66
JLALL		1101	

Inst.	Site	No.	
T110 C .			

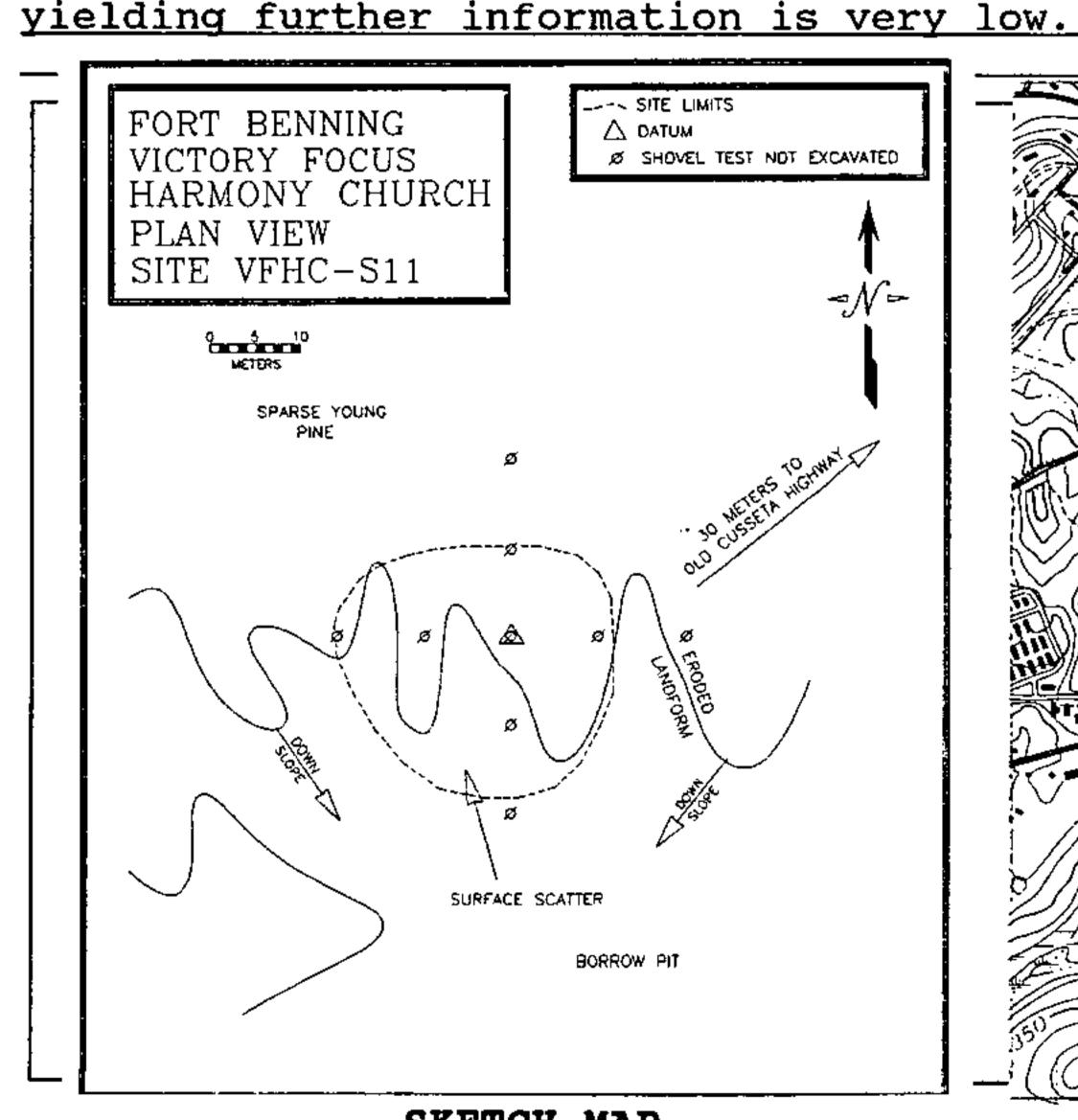
RECORD OF MATERIALS

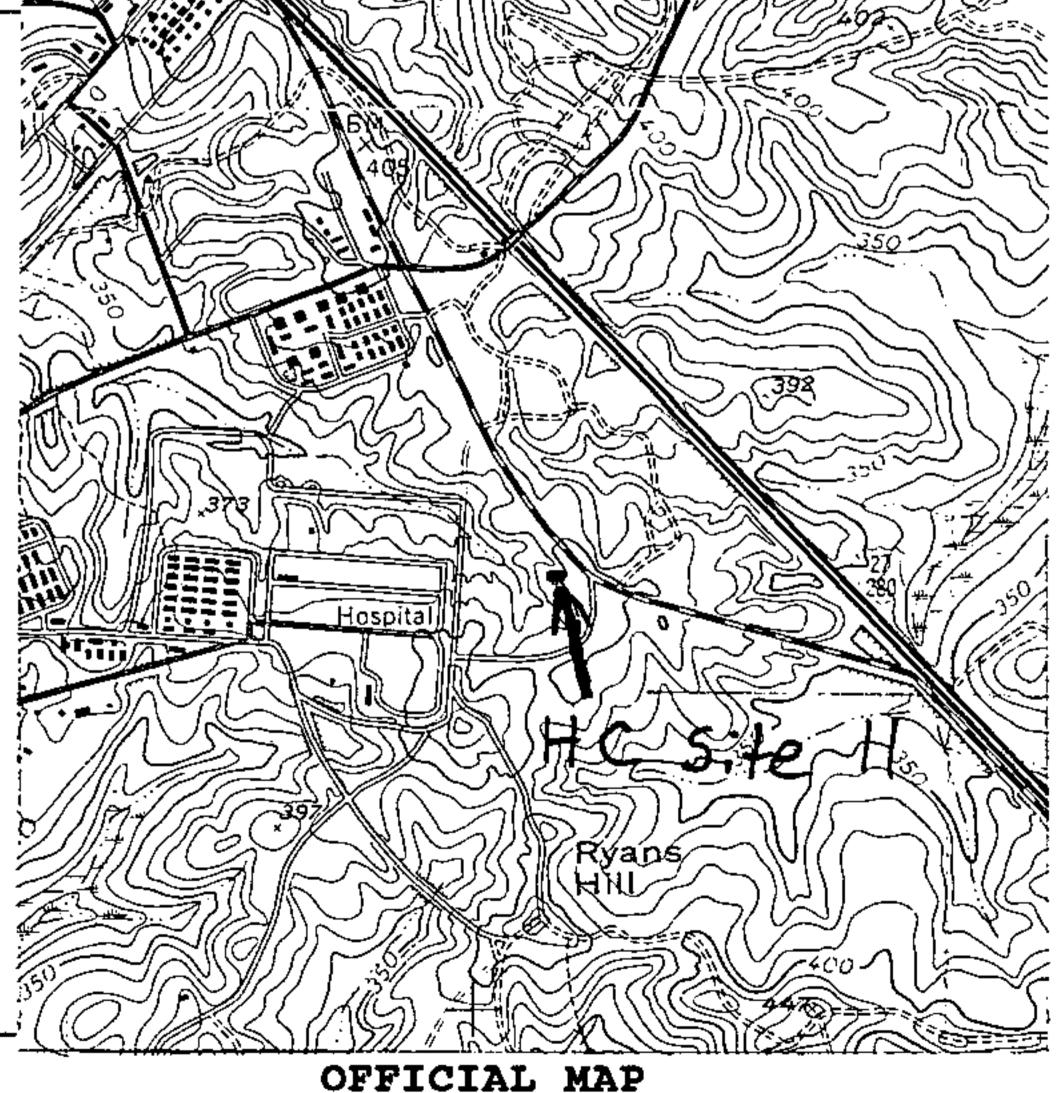
	Acc. No./Stora	ge	
Subsequent Collections		Acc.	No./Storage
collector			
Collector			
collector			
rivate Collections			
Collector	Address		
ype of Material			
201100tor	Address		<u> </u>
Collector Type of Material	AGGICSS		
., pe or materiar			
	Th	A	No./Storage
Excavation Record	Date	ACC .	
Supervisor Supervisor			
1955 ATOOT			
Published Record			
		<u></u>	
<u></u>	<u></u>	. <u></u>	·
	CULTURAL AFFINIT	Y	
Preliminary Classifica	ation		
Subsequent Classificat	ion		
our or question or account read			
	አያለምተለእነል፤ ወውሮተሮሞውው ለው ሀቸርጥ/	ገጽፐሮ ው፤ ልሮፑፍ	
	NATIONAL REGISTER OF HISTO	ORIC PLACES	
Eligible for Nominatio			ted Registered
	NATIONAL REGISTER OF HISTOn (circle appropriate response)		ted Registered
Eligible for Nomination Justification	on (circle appropriate response)		ted Registered
Justification	on (circle appropriate response)	Yes No Nomina	
Justification Cultural Significance	on (circle appropriate response)	Yes No Nomina	
Justification Cultural Significance	on (circle appropriate response)	Yes No Nomina	
Justification Cultural Significance	on (circle appropriate response)	Yes No Nomina	
Justification Cultural Significance	circle appropriate response) (circle appropriate evaluation)	Yes No Nomina Local State	
Justification Cultural Significance	on (circle appropriate response)	Yes No Nomina Local State	ational
Justification Cultural Significance Justification	circle appropriate response) (circle appropriate evaluation) FORM COMPLETION/UP	Yes No Nomina Local State N	ational Punch Card Submitt
Justification Cultural Significance Justification	circle appropriate response) (circle appropriate evaluation)	Yes No Nomina Local State	ational Punch Card Submitt
Justification Cultural Significance Justification	circle appropriate response) (circle appropriate evaluation) FORM COMPLETION/UP	Yes No Nomina Local State N	Punch Card Submitt (Circle Response) Yes No
Justification Cultural Significance Justification	circle appropriate response) (circle appropriate evaluation) FORM COMPLETION/UP	Yes No Nomina Local State N	Punch Card Submitt (Circle Response) Yes No Yes No Yes No
Justification Cultural Significance Justification	circle appropriate response) (circle appropriate evaluation) FORM COMPLETION/UP	Yes No Nomina Local State N	Punch Card Submitt (Circle Response) Yes No



Official Site Number: 966

Institutional Site Number: <u>HC-S-11</u> Site Name: ____ County: Chattahoochee Map Name: Cusseta, 7.5' USGS or USNOAA Owner: US Army Address: Ft. Benning Site Length: 33 meters Width: 30 meters Elevation: + - 119 meters Orientation: 1. N-S 2. E-W 3. NE-SW 4. NW-SE 5. Round 6. Unknown Kind of Investigation: 1. Survey 2. Testing 3. Excavation 4. Documentary 5. Hearsay 6. Unknown 7. Amateur Standing Architecture: 1. Present 2. Absent Site Nature: 1. Plowzone 2. Subsurface 3. Both 4. Only Surface Known 5. Unknown 6. Underwater Midden: 1.Present 2.Absent 3.Unknown Features: 1.Present 2.Absent 3.Unknown Percent Disturbance: 1. None 2. Greater than 50 3. Less than 50 4. Unknown Type of Site (Mill, Mound, Quarry, Lithic Scatter, etc.): historic turpentine processing site Topography (Ridge, Terrace, etc.): ridge side slope Current Vegetation (Woods, Pasture, etc.): <u>pines</u> Additional Information: This site consists of a concentration of turpentine vessel fragments found in a badly eroded borrow pit. Only turpentine vessel fragments were found. Site integrity is poor. The site's potential for





SKETCH MAP (Include sites, roads, streams, landmarks)

(Xerox of proper map)

State Site Number: 1 CE 66 Institutional Site Number: HC-S-11 Public Status: 1. National Historic Landmark 2. National Natural Landmark 3. Georgia Register 4. Georgia Historic Trust 5. HABS 6. HAER
National Register Standing: 1. Determined Eligible 2. Recommended Ineligible 3. Recommended Eligible 4. Nominated 5. Listed 6. Unknown 7. Removed
National Register Level of Significance: 1. Local 2. State 3. National
Preservation State (Select up to Two): 1. Undisturbed 2. Cultivated <u>3. Eroded</u> 4. Submerged 5. Lake Flooded 6. Vandalized 7. Destroyed 8. Redeposited 9. Graded 10. Razed
Preservation Prospects: 1. Safe 2. Endangered by: military use and logging 3. Unknown
RECORD OF INVESTIGATIONS Supervisor: Erwin Roemer Affiliation: Panamerican Consultants Date: 7/1/94
Report Title: Archaeological Survey of Selected Areas Within Ft. Benning, Chattahoochee and Muscogee Counties, Georgia: Victory Focus, Areas 1, 2,
and 3; South Harmony Church; and Two Parcels Within Lawson Army Airfield Other Reports:
Artifacts Collected: see report - turpentine vessel sherds
Location of Collections: Ft. Benning, Ga. Location of Field Notes: Ft. Benning, Ga. Private Collections:
Name:Address:
CULTURAL AFFINITY Cultural Periods: historic African/Euro-American; late 19th/early 20th century (?) Phases:
FORM PREPARATION AND REVISION Date Name Institutional Affiliation 5/25/94 Geoffrey Herbert Panamerican Consultants, Inc.

•

. .

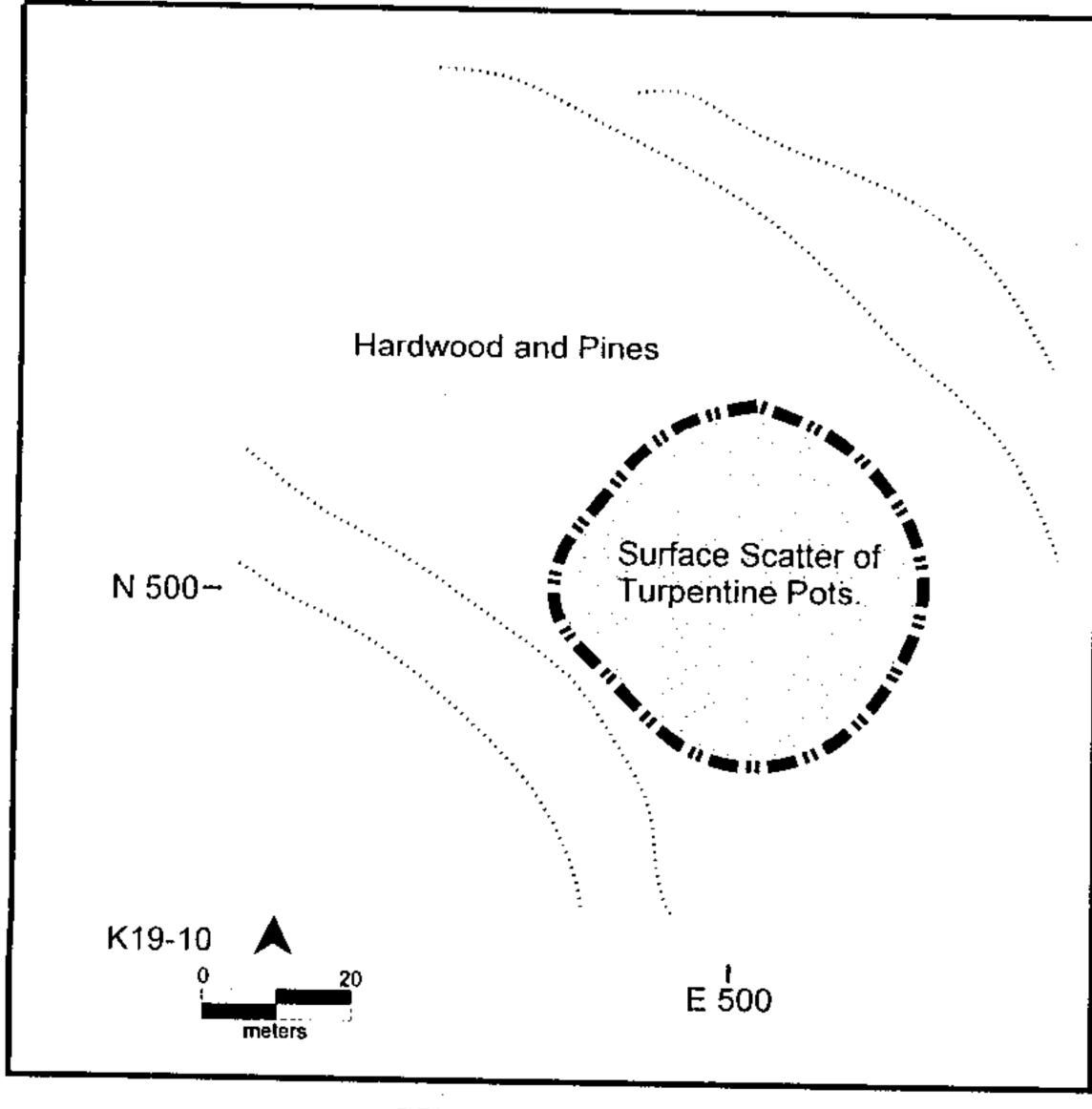
0

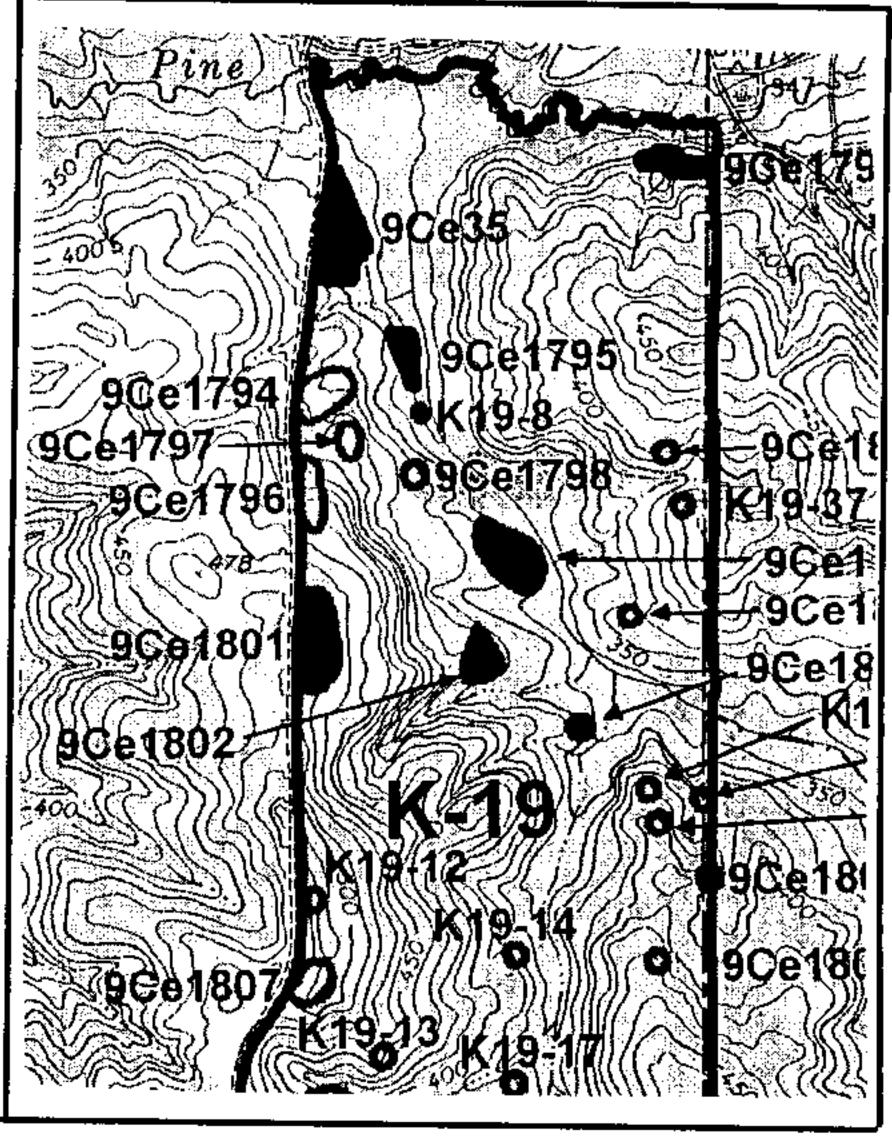
GEORGIA ARCHAEOLOGICAL SITE FORM 1994

Official State
Site No. 9CE1798

Official Site Number: 9 Ce 1798

Institutional Site Number: <u>K19-10</u> Site Name: <u>None</u>
County: Chattahoochee Map Name: Buena Vista NW USGS or USNOA
UTM Zone: 16
Owner: U.S. Army Address: Fort Benning, GA
Site Length: 50 meters Width: 50 meters Elevation: ± - 110 meter
Orientation: 1 N-S 2. E-W 3. NE-SW 4. NW-SE 5. Round 6. Unknown
Kind of Investigation: 1. Survey 2. Testing 3. Excavation 4. Documentary
5. Hearsay 6. Unknown 7. Amateur
Standing Architecture: 1. Present 2. Absent
Site Nature: 1. Plowzone 2. Subsurface 3. Both 4. Only Surface Known 5. Unknown 6. Underwater
Midden: 1.Present 2. <u>Absent</u> 3.Unknown Features: 1.Present <u>2.Absent</u> 3.Unknown
Percent Disturbance: 1. None <u>2. Greater than 50</u> 3. Less than 50 4. Unknown Type of Site (Mill, Mound, Quarry, Lithic Scatter, etc.): turpentine pot scatter
Topography (Ridge, Terrace, etc.): upper ridge slope
Current Vegetation (Woods, Pasture, etc.)open ground mixed pine and hardwood
Additional Information:





SKETCH MAP

(Include sites, roads, streams, landmarks)

OFFICIAL MAP (Xerox of proper map)

State Site Number:	9 Ce 1798	_ Institutional Site Number:K19-10
	ional Historic Landr rgia Register 4. C	mark 2. National Natural Landmark Georgia Historic Trust 5. HABS 6. HAER
National Register Star 3. Recommende	nding: 1. Determine de Eligible 4. Nomin	
National Register Lev	el of Significance:	1. Local 2. State 3. National
Preservation State (Set 4. Submerged 9. Graded 10	5. Lake Flooded	 Undisturbed Cultivated Eroded Vandalized Destroyed Redeposited
Preservation Prospect	s: 1. Safe 2. Enda 3. Unknown	ingered by: road construction/logging
Supervisor: Daniel E Report Title: "Cultura Reservation, Chattahoo	Elliott Affiliation Affiliation Affiliation Affiliation	D OF INVESTIGATIONS n: Southern Research-Ellerslie, GA Date: Feb 2001 ory of Compartment K-19, Fort Benning Military via"
Other Reports:	· · · · · · · · · · · · · · · · · · ·	
Artifacts Collected:	portions of 2 terra	cotta turpentine pots
Location of Field Not	es: same as above	GA
Name:		Address:
Cultural Periods:		LTURAL AFFINITY
Phases:		
T) = 4 =		EPARATION AND REVISION Institutional Affiliation
	Name D. Elliott/ D. Wells_	
	Tony Chirel	Southern Research, Ellerslie, GA

Official Site Number: 9Ce 1798



Institutional	Site Num	nber: <u>K19-10</u>	_ Site Name:	None			
County:	<u>Chattaho</u>	oochee	Map Name:	Buena Vista	a NW	USGS or US	SNOAA
UTM Zone:_	16	UTM East:	<u>71958</u>	<u>30UT</u>	'M North:	3590180	
Owner:	<u>U.S. Arr</u>	my	Addr	ress: Fort	Benning, G.	A	
Site Length:	50	meters Widt	th:50	met	ters Elevation	on:+ - 110	_ meter
Orientation:	1 N-S	2. E-W 3	3. NE-SW	4. NW-SE	5. Round	6. Unknown	
Kind of Inve	stigation:	1. Survey	2. Testin	.g 3. Ex	cavation	4. Documentary	
Standing Ar	ahitaatum			own 7. A	mateur		
		e: 1. Present one 2. Sub			1 - C	T =	
Ditt I THERE		one 2. Suo own 6. Uno		3. Bom 4.	Only Surfac	e Known	
Midden: 1.P		Absent 3.Un		stures: 1 Pre	sent 2 Abs	ent 3.Unknown	
Percent Dist						4.Unknown	
		und, Quarry, Li	ithic Scatter,	etc.): turpent	ine not scatte	er er	
	<u></u> -					<u></u>	
Topography	(Ridge, T	errace, etc.): up	per ridge slo	pe			
~ 4 \$7	· · · · · · · · · · · · · · · · · · ·			·			
Current veg	etation (v	Woods, Pasture,	, etc.) <u>open gr</u>	ound mixed p	ine and hard	lwood	<u></u>
Additional I		n:				-	
Audittonar 21	MUI Matio	П				· · · · · · · · · · · · · · · · · · ·	
					<u> </u>		
							
				*###\\\\\\\\\\\\\\\\\\\\\\\\\\\\\\\\\\		7	
	•			300		Pine 2	X X
				7800	A TO		<u> </u>
				57	一个一多	W. THE SEE	沙河
		•			400%		
					15	14-11111111111111111111111111111111111	
						二)「四个人	11/2/11
				My Jan	Mary C		
				1.09		SCIMINAL INC.	* (()
][[[\][\][\][\][\][\][\][\][\][\][\][\][2)7/
						RIMINITY COLL	KI PRO
					MINATO	915\\ \\ \\ \\ \\ \\ \\ \\ \\ \\ \\ \\ \\	
				עוניכר ניצו	$\Delta MM > MM$		
			•				

SKETCH MAP

(Include sites, roads, streams, landmarks)

OFFICIAL MAP (Xerox of proper map)

State Site Number	: <u>9Ce 1798</u>	Institutional	Site Number:	K19-10
	National Historic Land Georgia Register 4.		National Natural Trust 5. HAI	
National Register 3. Recomm	Standing: 1. Determinended Eligible 4. Non		. <u>Recommended I</u> ed 6. Unknowi	-
National Register	Level of Significance:	1. Local 2.	State 3. Natio	onal
4. Submerg	e (Select up to Two): ed 5. Lake Flooded 10. Razed	 Undisturbed Vandalized 	2. Cultivated 7. <u>Destroyed</u>	3. <u>Eroded</u> 8. Redeposited
Preservation Pros	pects: 1. Safe 2. End 3. Unknown	langered by:	road construction	n/logging
Report Title: "Cu	RECOlicit Affiliation of the Affiliation of the Itural Resources Inventation of Itural Resources Inventation I	tory of Compartn	earch-Ellerslie,GA	A Date: 10-1-98 enning Military
Other Reports:				
Artifacts Collecte	d: portions of 2 ter	ra cotta turpentin	e pots	
			· · · · · · · · · · · · · · · · · · ·	
Location of Field	-	<u>e</u>		
Name:		Address:		
Cultural Periods:	C 19 th or 20 th century	ULTURAL AF	FINITY	
Phases:				
		REPARATION	AND REVISION Institutions	al Affiliation
Date 10-20-98	Name <u>D. Elliott/ D. Well</u>	s		arch-Ellerslie, GA
		<u> </u>		

Official Site Number: 9CE657 (Revisit)

Revisit

Institutional Site Number: Site Name:

County: Chattahoochee Map Name: Cusseta USGS UTM Zone: 16S **UTM East:** 702153 UTM North: 3579934

Owner: U.S. Army Address: Fort Benning, Georgia

Site Length: 125 meters Width: 70 meters Elevation: + - 111 meters

Orientation: 1.N-S 2.E-W 3.NE-SW 4.NW-SE 5.Round 6.Unknown

Kind of Investigation: 1. Survey 2. Testing 3. Excavation 4. Documentary

5. Hearsay 6. Unknown 7. Amateur

Standing Architecture: 1. Present 2. Absent

1. Plowzone 2. Subsurface 3. Both 4. Only Surface Known Site Nature:

5.Unknown 6.Underwater

Midden: 1.Present 2.Absent 3.Unknown Features: 1.Present 2.Absent 3.Unknown Percent Disturbance: 1. None 2. Greater than 50 3. Less than 50 4. Unknown

Type of Site (Mill, Mound, Quarry, Lithic Scatter, etc.): Twentieth century

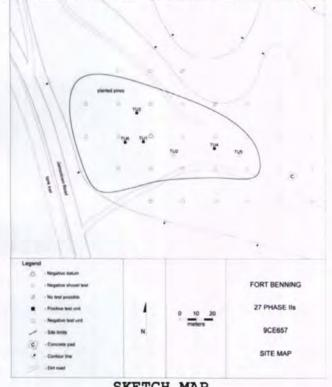
artifact scatter

Topography (Ridge, Terrace, etc.): Upland ridge

Current Vegetation (Woods, Pasture, etc.): Planted pines

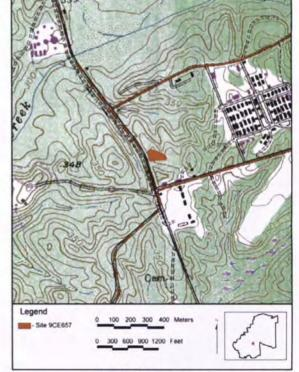
Additional Information:

Site 9CE657 represents a very light density twentieth century non-Indian artifact scatter. Site 9CE657 appears to have been selectively harvested and most of the mature pines noted in the original report are now gone. Visual and subsurface examinations showed the site to have been impacted by past logging events, road-related construction and maintenance, and military activities. As a result of severe erosion, there is little to no soil remaining on most parts of 9CE657. This site is effectively destroyed with little to no research potential remaining. Based on the quantity and the nature of the evidence recovered as well as the extent of damage and disturbance to the entire area, PCI recommends 9CE657 be considered ineligible for listing on the NRHP. As such, no additional archaeological research is warranted for this location.



SKETCH MAP

(Include sites, roads, streams, landmarks)



OFFICIAL MAP

(Xerox of proper map)

State Site Nu	mber: 9CE657	Institutio	onal Site	Name:
Public Status	: 1.National Histori	c Landmark 2	.National	Natural Landmark
3.0	Georgia Register 4.G	eorgia Histor	ic Trust	5.HABS 6.HAER
National Regi	ster Standing: 1.Dete	ermined Eligib	le 2.Reco	mmended Ineligible
	ended Eligible 4.Nomi			
National Regi	ster Level of Signif	icance: 1.Lo	cal 2.S	tate 3.National
Preservation	State (Select up to Two	o): 1.Undistur	bed 2.Cul	tivated 3.Eroded
	ged 5.Lake Flooded 6			
	10.Razed			
Preservation	Prospects: 1.Safe	2.Endangere	ed by: mil	itary activities
	3.Unknow	n		Georgia Archaeological Site File
	RECORD (OF INVESTIGAT	IONS	Report No. 4605
Supervisor:	Warren Carruth A			
_	April 22, 2008			,
Report Title				
9CE1500, 9CE1556, 9ME233, 9ME486, 9 Military Reservat	gation of 27 Sites (9CE44, 9 9CE1592, 9CE1788, 9CE1801, 9ME566, 9ME667, 9ME668, 9ME6 ion, Chattahoochee and Musc	9CE1889, 9CE2038 569, 9ME1056, 9ME1	9, 9CE2071, 90 226, and 9ME	CE2565, 9CE2601, 9ME23,
Artifacts Co.				
brick fragmen	nts, wire nails, whit	eware (hand p	painted an	d undecorated),
alkaline gla:	zed stoneware, aqua o	ontainer glas	ss, brass	shotgun shell head
Location of		Benning, GA		
Location of	Field Notes: Fort B	Benning, GA		
Private Coll	ections:			
Name:		Address:		
	CULT	TURAL AFFINITY	Y	
Cultural Per				
Twentieth ce	ntury			
Phases:				
	FORM PREPA	ARATION AND R		
Date	Name	I	nstitutio	nal Affiliation
11/11/08	Amy Carruth	P	'anamerica	n Consultants, Inc.
	-			

Sito N: GEE65#

GEORGIA ARCHAEOLOGICAL SITE FORM 1994

Official Site Number: 9(E657

Institutional Site Number: HC-S-7 Site Name: County: Chattahoochee Map Name: Cusseta, 7.5' USGS or USNOAA UTM Zone: 16 UTM East: 702180 UTM North: 3579930

Address: Ft. Benning Owner: US Army

Site Length: 140 meters Width: 90 meters Elevation: + - 122 2. E-W 3. NE-SW 4. NW-SE 5. Round 6. Unknown Orientation: 1. N-S Kind of Investigation: 1. Survey 2. Testing 3. Excavation 4. Documentary

5. Hearsay 6. Unknown 7. Amateur

Standing Architecture: 1. Present 2. Absent

Site Nature: 1. Plowzone 2. Subsurface 3. Both 4. Only Surface Known 5. Unknown 6. Underwater

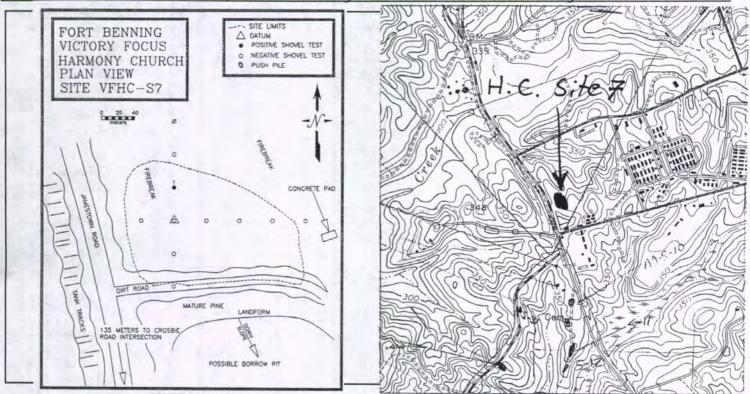
Midden: 1. Present 2. Absent 3. Unknown Features: 1. Present 2. Absent 3. Unknown Percent Disturbance: 1. None 2. Greater than 50 3. Less than 50 4. Unknown Type of Site (Mill, Mound, Quarry, Lithic Scatter, etc.): possible turpen-

tine processing site or historic homesite

Topography (Ridge, Terrace, etc.): upland ridge top

Current Vegetation (Woods, Pasture, etc.): woods (pines)

Additional Information: This site has an abundance of turpentine rendering ceramic vessel sherds. Scars on some pine tree trunks may indicate turpentine gathering, but this is not certain. Other artifacts such as whiteware, stoneware, glass and brick may indicate a house site. The site is on a SE-NW oriented ridge top overlooking the Mill Creek drainage.



SKETCH MAP (Include sites, roads, streams, landmarks)

(Xerox of proper map)

State Site Number: 1 CE 657 Institutional Site Number: HC-S-7

Public Status: 1. National Historic Landmark 2. National Natural Landmark 3. Georgia Register 4. Georgia Historic Trust 5. HABS 6. HAER National Register Standing: 1. Determined Eligible 2. Recommended Ineligible 3. Recommended Eligible 4. Nominated 5. Listed 6. Unknown 7. Removed National Register Level of Significance: 1. Local 2. State 3. National Preservation State (Select up to Two): 1. Undisturbed 2. Cultivated 3. Eroded 4. Submerged 5. Lake Flooded 6. Vandalized 7. Destroyed 8. Redeposited 9. Graded 10. Razed Preservation Prospects: 1. Safe 2. Endangered by: military use and logging 3. Unknown Georgia Archaeological Site File Report No. 4605 RECORD OF INVESTIGATIONS Supervisor: Erwin Roemer Affiliation: Panamerican Consultants Date: 7/1/94 Report Title: Archaeological Survey of Selected Areas Within Ft. Benning, Chattahoochee and Muscogee Counties, Georgia: Victory Focus, Areas 1, 2, and 3; South Harmony Church; and Two Parcels Within Lawson Army Airfield Other Reports: Artifacts Collected: see report - whiteware (plain, stamped, annular/handpainted, yellow glazed), turpentine jar fragments, stoneware, glass (clear and green), brick Location of Collections: Ft. Benning, Ga. Location of Field Notes: Ft. Benning, Ga. Private Collections: Address: Name: CULTURAL AFFINITY Cultural Periods: historic African/Euro-American; probably early twentieth century Phases: FORM PREPARATION AND REVISION Institutional Affiliation Date Name 5/25/94 Geoffrey Herbert Panamerican Consultants, Inc.

white service

Official Site Number:

Institutional Site Number: A14-TS#47 Site Name:

County: Chattahoochee Map Name: Ft. Benning GA-AL 7.5' USGS or USNOAA UTM Zone: 16 UTM East: 696940 UTM North: 3573480

Owner: U.S. ARMY Address: FT. BENNING

site Length: 20 meters Width: 10 meters Blevation: + - 68.6 meters

Orientation: 1 N-S 2. E-W 3. NE-SW 4. NW-SE 5. Round 6. Unknown Kind of Investigation: 1. Survey 2. Testing 3. Excavation 4. Documentary

5. Hearsay 6. Unknown 7. Amateur

Standing Architecture: 1. Present 2. Absent

site Nature: 1. Plowzone 2. Subsurface 3. Both 4. Only Surface Known

5. Unknown 6. Underwater

Midden: 1.Present 2.<u>Absent</u> 3.Unknown Features: 1.Present 2.Absent 3.<u>Unknown</u> Percent Disturbance: 1. None 2. Greater than 50 3. Less than 50 4.<u>Unknown</u>

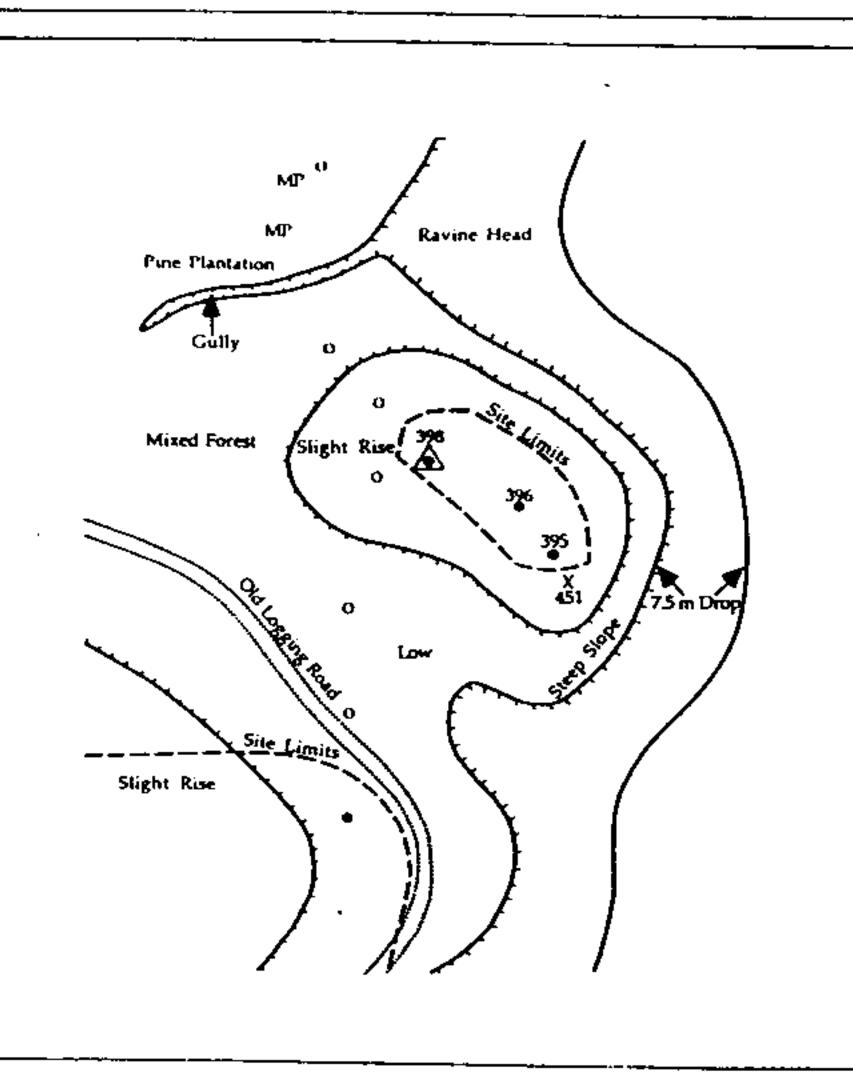
Type of Site (Mill, Mound, Quarry, Lithic Scatter, etc.): Open habitation

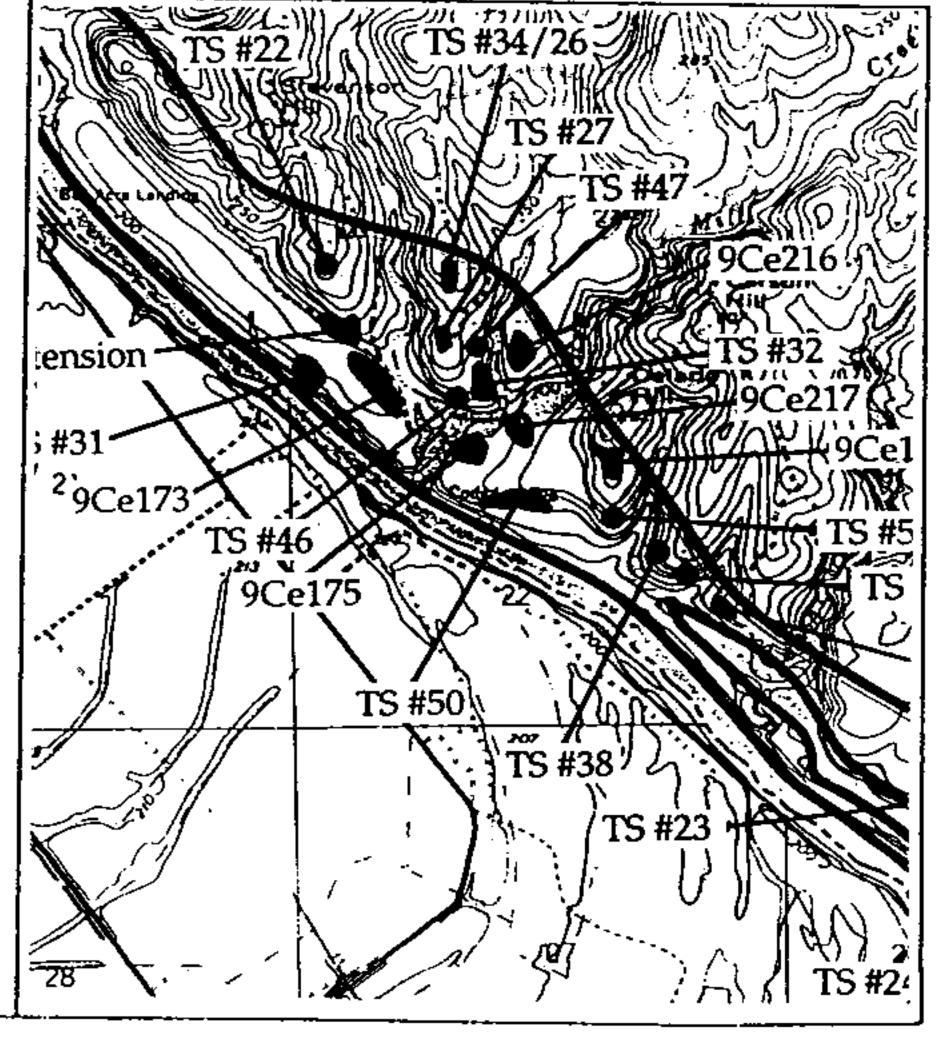
and historic turpentine collection site.

Topography (Ridge, Terrace, etc.): terrace edge

Current Vegetation (Woods, Pasture, etc.): mixed forest

Additional Information: A small site separated from site #32 by a low gully. Two shovel tests yielded decomposed red ochre, one shovel test produced a small steatite sherd and red ochre. This is a possible late archaic special function site. Some redware turpentine vessels are on the site's surface, a complete specimen was collected.





SKETCH MAP Include sites, roads, streams, landmarks)

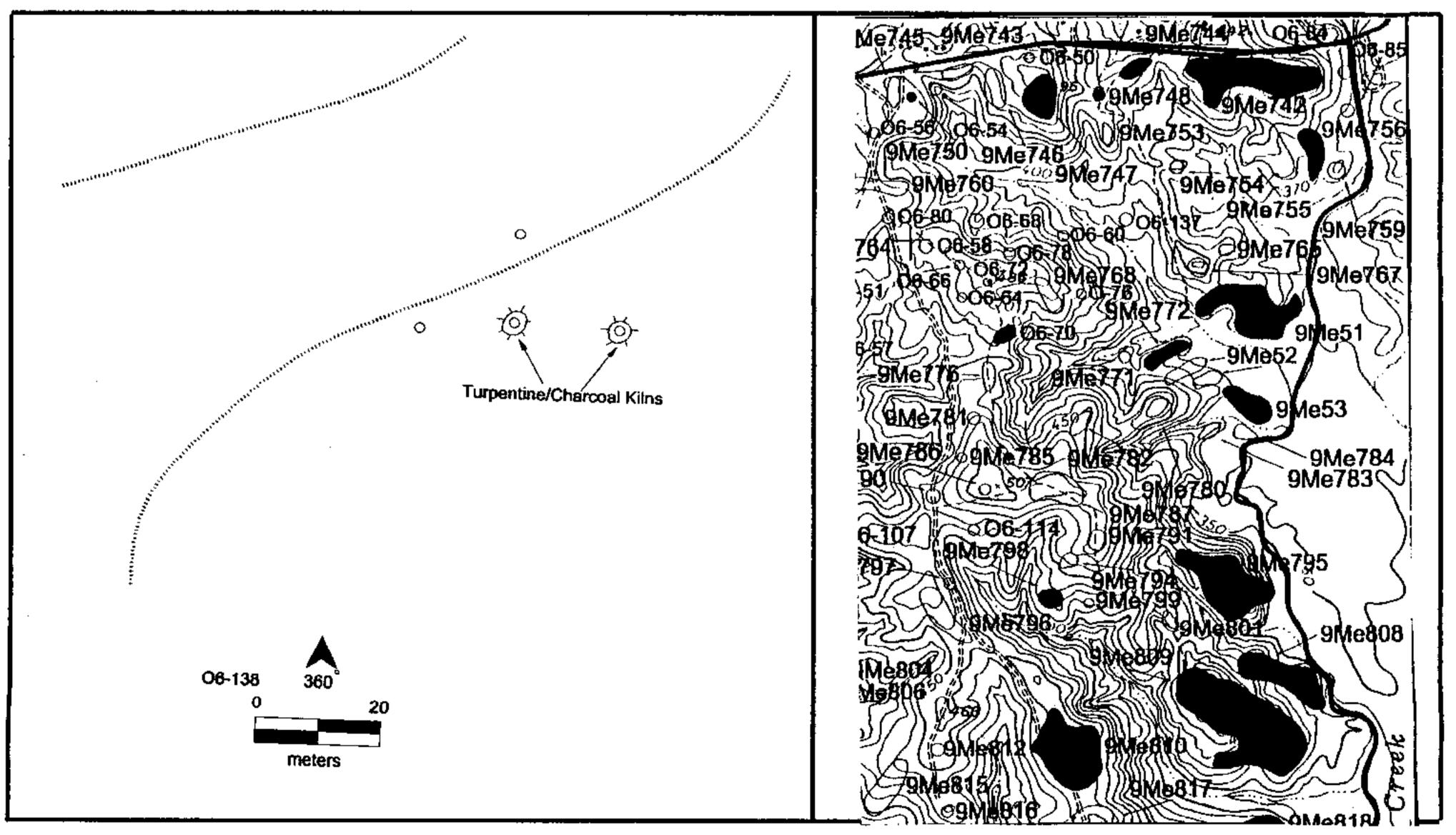
OFFICIAL MAP (Xerox of proper map)

Public Status: 1. National Historic Landmark 2. National Natural Landmark 3. Georgia Register 4. Georgia Historic Trust 5. HABS 6. HABR National Register Standing: 1. Determined Eligible 2. Recommended Ineligible 6. Unknown 7. Removed 6. Unknown 7. Removed 6. Unknown 7. Removed 9. Local 2. State 3. National Preservation State (Select up to Two): 1. Undisturbed 2. Cultivated 3. Eroded 4. Submerged 5. Lake Flooded 6. Vandalized 7. Destroyed 8. Redeposited 9. Graded 10. Razed Preservation Prospects: 1. Safe 2. Endangered by: erosion 3. Unknown Supervisor: C. Andrew Buchner CORD OF INVESTIGATIONS Affiliation: Panamerican Consultants Date: 12.4.95 Report Title: Marchaeological Survey of Fr. Renning Compartment A-14, Chattabuochee Co., Georgia. Other Reports: Artifacts Collected: 1 steetite sherd, red ochre, 1 fluted redware turpentine cup Location of Collections: Fr. Benning Location of Field Notes: Fr. Benning Private Collections: Name: Address: CULTURAL AFFINITY Cultural Periods: Lare Archaic/Culf Formational and late 19th - early 20th Century Historic.	State Site Number: 906716 Institutional Site Number
National Register Standing: 1. Determined Eligible 2. Recommended Ineligible 3. Recommended Eligible 4. Nominated 5. Listed 6. Unknown 7. Removed 6. Unknown 7. Removed 1. Local 2. State 3. National Preservation State (Select up to Two): 1. Undisturbed 2. Cultivated 3. Erodeed 4. Submerged 5. Lake Flooded 6. Vandalized 7. Destroyed 8. Redeposited 9. Graded 10. Razed 7. Destroyed 8. Redeposited 9. Graded 10. Razed Preservation Prospects: 1. Safe 2. Endangered by: _erosion 3. Unknown Supervisor: C. Andrev BuchnetCord Of Investigations Affiliation:Panamerican Consultants Report Title:Archaeolegical Survey of Fr. Renning Compartment A-14, Chattahuochec Cor, Georgia." Other Reports: Artifacts Collected:steatite_sherd, red_ochre, i fluted redware	Public Status: 1. National Historic Landmark 2 West Number: A14-TS#47
National Register Standing: 1. Determined Eligible 2. Recommended Ineligible 3. Recommended Eligible 4. Nominated 5. Listed 6. Unknown 7. Removed 6. Unknown 7. Removed 1. Local 2. State 3. National Preservation State (Select up to Two): 1. Undisturbed 2. Cultivated 3. Eroded 4. Submerged 5. Lake Flooded 6. Vandalized 7. Destroyed 8. Redeposited 9. Graded 10. Razed 7. Destroyed 8. Redeposited 9. Graded 10. Razed Preservation Prospects: 1. Safe 2. Endangered by: erosion 3. Unknown	-1
National Register Standing: 1. Determined Eligible 2. Recommended Ineligible 3. Recommended Eligible 4. Nominated 5. Listed 6. Unknown 7. Removed National Register Level of Significance: 1. Local 2. State 3. National Preservation State (Select up to Two): 1. Undisturbed 2. Cultivated 3. Eroded 4. Submerged 5. Lake Flooded 6. Vandalized 7. Destroyed 8. Redeposited 9. Graded 10. Razed Preservation Prospects: 1. Safe 2. Endangered by: erosion 3. Unknown 3. Unknown 3. Unknown 3. Unknown Affiliation: Panamerican Consultants Pate: 1-4-95 Report Title: "Archaeological Survey of Er. Renning Compartment A-14, Chattahouthee Co., Georgia." Other Reports: Artifacts Collected: steatise sherd, red other, 1 fluted redware rurpentine cup Location of Collections: Ft. Renning Location of Field Notes: Ft. Renning Private Collections: Private Collections: Ft. Renning Private Collections: Ft. Re	WA DEFEN
National Register Level of Significance: 1. Local 2. State 3. National Preservation State (Select up to Two): 1. Undisturbed 2. Cultivated 4. Submerged 5. Lake Flooded 6. Vandalized 7. Destroyed 8. Redeposited 9. Graded 10. Razed Preservation Prospects: 1. Safe 2. Endangered by: erasion 3. Unknown Supervisor: C. Andrew Buchner BECORD OF INVESTIGATIONS Report Title: "Archaeological Survey of Fr. Renning Compartment A-14, Chattahouchee Co., Georgia." Other Reports: Artifacts Collected: steatife sherd, red ochre, 1 fluted redware furpentine cup Location of Collections: Fr. Renning Location of Field Notes: Fr. Renning Private Collections: Pr. Renning Cultural Apprinity Cultural Periods: Late Archaeic/Gulf Formational and late 19th - early 20th Century Histority Phases: FORM PREPARATION AND REVISION Institutional Affiliation	National Register Standing: 1 Determined Bliefly -
National Register Level of Significance: 1. Local 2. State 3. National Preservation State (Select up to Two): 1. Undisturbed 2. Cultivated 4. Submerged 5. Lake Flooded 6. Vandalized 7. Destroyed 8. Redeposited 9. Graded 10. Razed Preservation Prospects: 1. Safe 2. Endangered by: erasion 3. Unknown Supervisor: C. Andrew Buchner BECORD OF INVESTIGATIONS Report Title: "Archaeological Survey of Fr. Renning Compartment A-14, Chattahouchee Co., Georgia." Other Reports: Artifacts Collected: steatife sherd, red ochre, 1 fluted redware furpentine cup Location of Collections: Fr. Renning Location of Field Notes: Fr. Renning Private Collections: Pr. Renning Cultural Apprinity Cultural Periods: Late Archaeic/Gulf Formational and late 19th - early 20th Century Histority Phases: FORM PREPARATION AND REVISION Institutional Affiliation	3 Percentage 2. Recommended Ineligible 3. Recommended Ineligible
National Register Level of Bignificance: 1. Local 2. State 3. National Preservation State (Select up to Two): 1. Undisturbed 2. Cultivated 3. Eroded 4. Submerged 5. Lake Flooded 6. Vandalized 7. Destroyed 8. Redeposited 9. Graded 10. Razed Preservation Prospects: 1. Safe 2. Endangered by: erosion 3. Unknown Supervisor: C. Andrew Buchner CORD OF INVESTIGATIONS Affiliation: Panamerican Consultants Date: 1-4-95. Report Title: "Archaeological Survey of Fr. Renning Compartment A-14, Chattabuchee Co., Georgia." Other Reports: Artifacts Collected: steatife sherd, red ochre, 1 fluted redware furpentine cup. Location of Collections: Fr. Renning Location of Field Notes: Fr. Renning Private Collections: CULTURAL AFFINITY Cultural Periods: Late Archaic/Gulf Formational and late 19th - early 20th Century Historic. Phases: FORM PREPARATION AND REVISION Institutional Affiliation	5. Mominated Elliqued Elliqued Elliqued 4. Nominated Elliqued
4. Submerged 5. Lake Flooded 6. Vandalized 7. Destroyed 8. Redeposited 9. Graded 10. Razed 7. Destroyed 8. Redeposited 9. Graded 10. Razed 7. Unknown 3. Unknown Supervisor: C. Andrew Buchnercord of Investigations Affiliation: Panamerican Consultants Date: 1-4-95 Report Title: "Archaeological Survey of Fr. Renning Compartment A-14, Chattahouchee Co., Georgia." Other Reports: Artifacts Collected: steatife sherd, red ochre, 1 fluted redware turpentine cup Location of Collections: Fr. Renning Location of Field Notes: Pr. Benning Private Collections: Cultural Affinity Cultural Periods: Late Archaic/Gulf Formational and late 19th - early 20th Century Historic. Phases: FORM PREPARATION AND REVISION Locational Affiliation	National Register Level of gignificance Removed
4. Submerged 5. Lake Flooded 6. Vandalized 7. Destroyed 8. Redeposited 9. Graded 10. Razed 7. Destroyed 8. Redeposited 9. Graded 10. Razed 7. Unknown 3. Unknown Supervisor: C. Andrew Buchnercord of Investigations Affiliation: Panamerican Consultants Date: 1-4-95 Report Title: "Archaeological Survey of Fr. Renning Compartment A-14, Chattahouchee Co., Georgia." Other Reports: Artifacts Collected: steatife sherd, red ochre, 1 fluted redware turpentine cup Location of Collections: Fr. Renning Location of Field Notes: Pr. Benning Private Collections: Cultural Affinity Cultural Periods: Late Archaic/Gulf Formational and late 19th - early 20th Century Historic. Phases: FORM PREPARATION AND REVISION Locational Affiliation	Preservation State (Select up to Mrs) : 1. Local 2. State 3. National
7. Destroyed 8. Redeposited 9. Graded 10. Razed Preservation Prospects: 1. Safe 2. Endangered by: erosion 3. Unknown Supervisor: C. Andrew Buchnercord OF INVESTIGATIONS Supervisor: Affiliation: Panamerican Consultants Date: 1=4-95 Report Title: "Archaeological Survey of Fr. Benning Compartment A-14, Chattahouchee Co., Georgia." Other Reports: Artifacts Collected: steatite sherd, red ochre, 1 fluted redware turpentine cup Location of Collections: Fr. Benning Private Collections: Name: Address: CULTURAL AFFINITY Cultural Periods: Lare Archaic/Gulf Formational and late 19th - early 20th Century Historic. Phases: FORM PREPARATION AND REVISION Institutional Affiliation	(*************************************
Preservation Prospects: 1. Safe 2. Endangered by: _erosion 3. Unknown 3. Unknown 3. Unknown 3. Unknown BuchnerCorp of Investigations Affiliation: Fanamerican Consultants Date: _1=4-95	** Dubmeryeu 3. Lake Flooded 6 Vandali3
Supervisor: C. Andrew Buchner CORD OF INVESTIGATIONS Affiliation: Panamerican Consultants Date: 1=4-95 Report Title: "Archaeological Survey of Fr. Benning Compartment A-14, Chattahouchee Co., Georgia." Other Reports: Artifacts Collected: 1 steatite sherd, red ochre, 1 fluted redware furpantine cup Location of Collections: Fr. Benning Location of Field Notes: Fr. Benning Private Collections: Name: Address: CULTURAL APFINITY Cultural Periods: Late Archaic/Gulf Formational and late 19th - early 20th Gentury Historic. Phases: FORM PREPARATION AND REVISION Institutional Affiliation	1 (164:) FAUNA () [14-1- ' 4
Supervisor: C. Andrew Buchneecord of Investigations Affiliation: Panamerican Consultants Report Title: "Archaeological Survey of Fr. Benning Compartment A-14, Chattahouchee Co., Georgia." Other Reports: Artifacts Collected: I steatire sherd, red ochre, I fluted redware rurpentine cup Location of Collections: Fr. Benning Location of Field Notes: Fr. Benning Private Collections: Name: Address: CULTURAL AFFINITY Cultural Periods: Lare Archaic/Gulf Formational and late 19th - early 20th Century Historic. Phases: FORM PREPARATION AND REVISION Institutional Affiliation	2. Endangered by:erosion
Date:	3. Unknown
Date:	
Report Title:Archaeological Survey of Ft. Benning Compartment A-14, Chattahouchee Co., Georgia." Other Reports: Artifacts Collected: steatite sherd, red ochre, i fluted redware turpentine cup Location of Collections: Fr. Benning Location of Field Notes: Fr. Benning Private Collections: Cultural Affinity Cultural Periods: Late Archaic/Gulf Formational and late 19th - early 20th Century Historic. Phases: FORM PREPARATION AND REVISION Date Name	C. Andrew Buchnercord OF INVESTIGATIONS
Report Title: "Archaeological Survey of Ft. Benning Compartment A-14, Chattahouchee Go., Georgia." Other Reports: Artifacts Collected: steatite sherd, red ochre, I fluted redware turpentine cup Location of Collections: Ft. Benning Location of Field Notes: Ft. Benning Private Collections: Cultural Periods: Lare Archaic/Gulf Formational and late 19th - early 20th Century Historic: Phases: FORM PREPARATION AND REVISION Institutional Affiliation	AIIIIIATION Panamerican Concultante
Other Reports: Artifacts Collected: steatite sherd, red ochre, I fluted redware furpentine cup Location of Collections: Ft. Renning Location of Field Notes: Ft. Benning Private Collections: Address: Name: Address: CULTURAL AFFINITY Cultural Periods: Late Archaic/Gulf Formational and late 19th - early 20th Century Historic. Phases: FORM PREPARATION AND REVISION Institutional Affiliation	1161.64° 1 / 0.5
Other Reports: Artifacts Collected: steatite sherd, red ochre, I fluted redware furpentine cup Location of Collections: Ft. Renning Location of Field Notes: Ft. Benning Private Collections: Address: Name: Address: CULTURAL AFFINITY Cultural Periods: Late Archaic/Gulf Formational and late 19th - early 20th Century Historic. Phases: FORM PREPARATION AND REVISION Institutional Affiliation	Report Title: "Archaeological Survey of Et. Benning Compartment A-14,
Artifacts Collected: steatite sherd, red ochre, l fluted redware turpentine cup Location of Collections: Fr. Benning Location of Field Notes: Fr. Benning Private Collections: Address: Name: Address: CULTURAL AFFINITY Cultural Periods: Lare Archaic/Gulf Formational and late 19th - early 20th Century Historic: Phases: FORM PREPARATION AND REVISION Date Name Institutional Affiliation Name	Chattahoochee Co., Georgia."
Artifacts Collected: steatite sherd, red ochre, l fluted redware turpentine cup Location of Collections: Fr. Benning Location of Field Notes: Fr. Benning Private Collections: Address: Name: Address: CULTURAL AFFINITY Cultural Periods: Lare Archaic/Gulf Formational and late 19th - early 20th Century Historic: Phases: FORM PREPARATION AND REVISION Date Name Institutional Affiliation Name	Other Berete
Location of Collections: Ft. Benning Location of Field Notes: Ft. Benning Private Collections: Name: Address: CULTURAL AFFINITY Cultural Periods: Lare Archaic/Gulf Formational and late 19th - early 20th Century Historic. Phases: FORM PREPARATION AND REVISION Institutional Affiliation	Other Reports:
Location of Collections: Ft. Benning Location of Field Notes: Ft. Benning Private Collections: Name: Address: CULTURAL AFFINITY Cultural Periods: Lare Archaic/Gulf Formational and late 19th - early 20th Century Historic. Phases: FORM PREPARATION AND REVISION Institutional Affiliation	7 x + i f o a + a 7
Location of Collections: Ft. Benning Location of Field Notes: Ft. Benning Private Collections: Name: Address: CULTURAL AFFINITY Cultural Periods: Lare Archaic/Gulf Formational and late 19th - early 20th Century Historic. Phases: FORM PREPARATION AND REVISION Institutional Affiliation	Artifacts Collected: 1 steatite sherd, red ochre, 1 fluted redware
Location of Collections: Fr. Benning Location of Field Notes: Fr. Benning Private Collections: Name: Address: CULTURAL AFFINITY Cultural Periods: Lare Archaic/Gulf Formational and late 19th - early 20th Century Historic. Phases: FORM PREPARATION AND REVISION Institutional Affiliation	turpentine cup
Private Collections: Address:	······································
Private Collections: Address:	
Private Collections: Address:	Location of Collections: <u>Ft. Benning</u>
Name: Address: CULTURAL AFFINITY Cultural Periods: Late Archaic/Gulf Formational and late 19th - early 20th Century Historic: Phases: FORM PREPARATION AND REVISION Institutional Affiliation	Location of field Notes: Ft Repping
CULTURAL AFFINITY Cultural Periods: Late Archaic/Gulf Formational and late 19th - early 20th Century Historic. Phases: FORM PREPARATION AND REVISION Institutional Affiliation	Private Collections:
CULTURAL AFFINITY Cultural Periods: Late Archaic/Gulf Formational and late 19th - early 20th Century Historic. Phases: FORM PREPARATION AND REVISION Institutional Affiliation	
CULTURAL AFFINITY Cultural Periods: Late Archaic/Gulf Formational and late 19th - early 20th Century Historic. Phases: FORM PREPARATION AND REVISION Institutional Affiliation	
CULTURAL AFFINITY Cultural Periods: Late Archaic/Gulf Formational and late 19th - early 20th Century Historic. Phases: FORM PREPARATION AND REVISION Institutional Affiliation	*To == 0
FORM PREPARATION AND REVISION Date Name Cultural Periods: Late Archaic/Gulf Formational and late 19th - early 20th Century Historic. Historic. Ristoric. Historic. Historic. Ristoric. Historic. Historic. Ristoric. Historic.	Name: Address:
FORM PREPARATION AND REVISION Date Name Cultural Periods: Late Archaic/Gulf Formational and late 19th - early 20th Century Historic. Historic. Ristoric. Historic. Historic. Ristoric. Historic. Historic. Ristoric. Historic.	
FORM PREPARATION AND REVISION Date Name Cultural Periods: Late Archaic/Gulf Formational and late 19th - early 20th Century Historic. Historic. Ristoric. Historic. Historic. Ristoric. Historic. Historic. Ristoric. Historic.	
Cultural Periods: Late Archaic/Gulf Formational and late 19th - early 20th Century Historic. Phases: FORM PREPARATION AND REVISION Institutional Affiliation	CULTURAL AFFINITY
Phases: FORM PREPARATION AND REVISION Institutional Affiliation	Cultural Periods: Late Archaic/Gulf Formational and late 19th - early 20th Century
FORM PREPARATION AND REVISION Date Name Institutional Affiliation	Historic
FORM PREPARATION AND REVISION Date Name Institutional Affiliation	
Date Name Institutional Affiliation	Phases:
Date Name Institutional Affiliation	
Date Name Institutional Affiliation	FORM PREPARATION AND REVISION
2-26-95 <u>C. Andrew Buchner</u> Panamerican Consultants, Inc.	
	<u>2-26-95 C. Andrew</u> Buchner Panamerican Consultants. Inc.

•

Official Site Number: 9Me754 < r < V + 5 + +)

Institutional Site Number:	06-138	Site Name:	
County: Muscogee	Map Name: <u> </u>	Midland	<u>USGS</u> or USNOAA
UTM Zone: 16 UTN	1 East: 708290	UTM North:_	3602710
Owner: U.S. Army	Addres	s: Fort Benning, GA	· · · · · · · · · · · · · · · · · · ·
Site Length: 25	meters Width:	meters Elevation: + -	119 meters
Orientation: 1 N-S 2.E-V	<u>V</u> 3. NE-SW	4. NW-SE 5. Roun	d 6. Unknown
Kind of Investigation: 1. Su	rvey 2. Testing	3. Excavation 4. Do	ocumentary
5. He	arsay 6. Unknow	n 7. Amateur	
Standing Architecture: 1. P	resent 2. Absen	<u>t</u>	
Site Nature: 1. Plowzone	2. Subsurface 3.	Both 4. Only Surface Kno	<u>wn</u>
5. Unknown	Underwater		
Midden: 1.Present 2.Absen	<u>t</u> 3.Unknown Fe a	tures: 1.Present 2.Absent	3.Unknown
Percent Disturbance: 1. None	2. Greater than 50	3. Less than 50 4. <u>U</u>	<u>nknown</u>
Type of Site (Mill, Mound, Qu	iarry, Lithic Scatter, et	c.): historic turpentine/tar k	<u>cilns</u>
<u> </u>			
Topography (Ridge, Terrace,	etc.): <u>finger ridge</u>		······································
			
Current Vegetation (Woods,	Pasture, etc.):3	0 year pine plantation with de	ense understory
Additional Information:		•	
above the Randall Creek drains	age. Four shovel tests	failed to produce any artifacts	· · · · · · · · · · · · · · · · · · ·
······································			



SKETCH MAP
(Include sites, roads, streams, landmarks)

OFFICIAL MAP
(Xerox of proper map)

State Site Number:	9Me754	Institutional Site Number:	06-138
		ark 2. National Natural orgia Historic Trust 5. HAB	
_	•	Eligible 2. Recommended Inted 5. Listed 6. <u>Unknown</u>	_
National Register L	evel of Significance: 1.	Local 2. State 3. Natio	nal
	5. Lake Flooded 6.	Undisturbed 2. <u>Cultivated</u> 3. Vandalized 7. Destroyed 8	
Preservation Prospe	ects: 1. Safe 2. Endang 3. <u>Unknown</u>	gered by:	
Report Title: "Culti	<u>l Elliott</u> Affiliation:	INVESTIGATIONS Southern Research-Ellerslie, GA Compartment 06, Fort Benning	
Other Reports:			
Artifacts Collected:	none		
		· · · · · · · · · · · · · · · · · · ·	
Location of Field N	otes: same as above		
Name:		Address:	
	CULTUF	RAL AFFINITY	
Phases:			
	<u> </u>		
		ATION AND REVISION	
Date 12-28-97 Brant	Name Loflin/Debra Wells	Institutional Southern Research-Ellerslie,	
	Cooper	Southern Research-Ellerslie,	


•

1994 Official Site Number: 9m E 754



Institutional	Site Numb	er:	<u>06-138</u>	Site I	Name:			
County:	Muscogee	<u>, </u>	Map Name:	<u>Midla</u>	<u>n</u> d		<u>U</u>	SGS or USNOAA
_								<u> 3602710</u>
Owner:	U.S. Arm	У	Add	ress:	Fort Benr	ning.	GA	
Site Length:_	20	meters	Width:	_5	_ meters F	Eleva	tion: <u>+</u>	<u>119</u> meters
Orientation:	1 N-S	2. <u>E-W</u>	3. NE-SW	4. N	W-SE		5. Round	6. Unknown
Kind of Inves	stigation:	1. Survey	2. Testin	ıg	3. Excavat	tion	4. Docu	mentary
		5. Hearsay	6. Unkn	own	7. Amateu	ur		
Standing Arc	chitecture:	1. Present	2. <u>Abs</u>	<u>ent</u>				
Site Nature:	1. Plowzon	ie 2. Su	bsurface	3. Both	4. <u>Only</u>	Surf	ace Known	;
	5. Unknow	m 6. Ur	nderwater					
Midden: 1.1	Present 2.	Absent 3.1	Jnknown F	'eatures	: 1.Present	t 2	.Absent	3.Unknown
Percent Distr	ırbance: 1.	None 2.	Greater than	50	3. Less tha	an 50	4. <u>Unkr</u>	<u>nown</u>
Type of Site (Mill, Mou	nd, Quarry, I	Lithic Scatter,	etc.):	<u>historic tı</u>	<u>irpent</u>	ine/tar kiln	<u>s</u>
	·-···							
Topography	(Ridge, Tei	rrace, etc.):	finger ridge		· <u>= </u> •.			,
Current Veg	etation (Wo	oods, Pasture	e, etc.):	30 yea	r pine plan	tation	with dense	e understory
					-			n a finger ridge
above the Rar	idali Creek	arainage. Fo	our snovel tes	us ramed	to produce	e any	artijacts	

SOUTHERN RESEARCH NEVER PROVIDED SKETCH MAP FOR THIS SITE



SKETCH MAP

(Include sites, roads, streams, landmarks)

OFFICIAL MAP (Xerox of proper map)

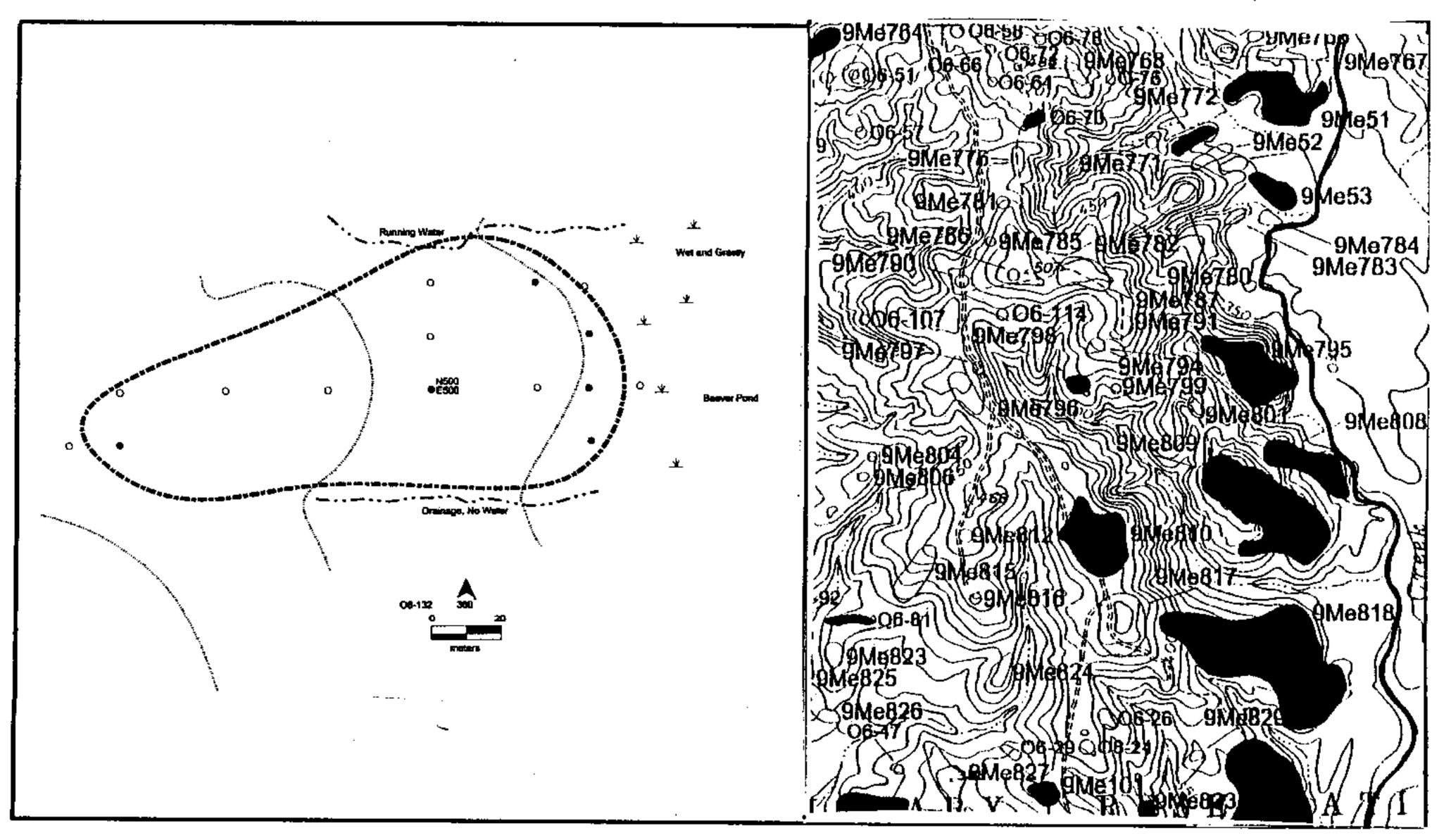
Si	
5	tate Site Number: 9ME 754 Institutional Site Number: 06-138
P	ublic Status: 1. National Historic Landmark 2. National Natural Landmark 3. Georgia Register 4. Georgia Historic Trust 5. HABS 6. HAE
N	ational Register Standing: 1. Determined Eligible 2. <u>Recommended Ineligible</u> 3. Recommended Eligible 4. Nominated 5. Listed 6. <u>Unknown</u> 7. Remove
N	ational Register Level of Significance: 1: Local 2. State 3. National
Pı	reservation State (Select up to Two): 1. Undisturbed 2. <u>Cultivated</u> 3. <u>Eroded</u> 4. Submerged 5. Lake Flooded 6. Vandalized 7. Destroyed 8. Redeposited 9. Graded 10. Razed
Pı	reservation Prospects: 1. Safe 2. Endangered by: <u>road construction/logging</u> 3. Unknown
R	RECORD OF INVESTIGATIONS Ipervisor: Daniel Elliott Affiliation: Southern Research-Ellerslie, GA Date: 12-2 eport Title: "Cultural Resources Inventory of Compartment 06, Fort Benning Military eservation, Muscogee County, Georgia"
$\frac{1}{0}$	ther Reports:
A 1	rtifacts Collected: none
L	ocation of Collections: Fort Benning, GA ocation of Field Notes: same as above rivate Collections:
_ N_ ₄	Address:
N	
	Address:CULTURAL AFFINITY ultural Periods:unknown historic
Cı	CULTURAL AFFINITY
Cı	CULTURAL AFFINITY ultural Periods: unknown historic nases:
Ct ————————————————————————————————————	ultural Periods: unknown historic

.

1994
Official Site Number: 9Me52 cevisit

Official State
Site No. 9 ME 5-2

Institutional Site Number: 06-132 Site Name: County: Muscogee Map Name: Midland USGS or USNOAA UTM Zone: 16 UTM East: 706030 UTM North: 3601540 Owner: U.S. Army Address: Fort Benning, GA Site Length: 130 meters Width: 40 meters Elevation: ± - 113 meters Orientation: 1 N-S 2. E-W 3. NE-SW 4. NW-SE 5. Round 6. Unknown Kind of Investigation: 1. Survey 2. Testing 3. Excavation 4. Documentary 5. Hearsay 6. Unknown 7. Amateur Standing Architecture: 1. Present 2. Absent Site Nature: 1. Plowzone 2. Subsurface 3. Both 4. Only Surface Known 5. Unknown 6. Underwater Midden: 1.Present 2.Absent 3.Unknown Features: 1.Present 2.Absent 3.Unknown Percent Disturbance: 1. None 2. Greater than 50 3. Less than 50 4. Unknown Type of Site (Mill, Mound, Quarry, Lithic Scatter, etc.): prehistoric camp and modern isolate Topography (Ridge, Terrace, etc.): ridge nose Current Vegetation (Woods, Pasture, etc.):_____ dense hardwood and pine saplings and underbrush Additional Information: This site consists of a moderate prehistoric camp and historic isolate on a ridge nose above the Randall Creek drainage. The site is deflated from cultivation. One artifact was recovered at 60 centimeters depth, but the remainder were in the plowzone.



SKETCH MAP (Include sites, roads, streams, landmarks)

OFFICIAL MAP (Xerox of proper map)

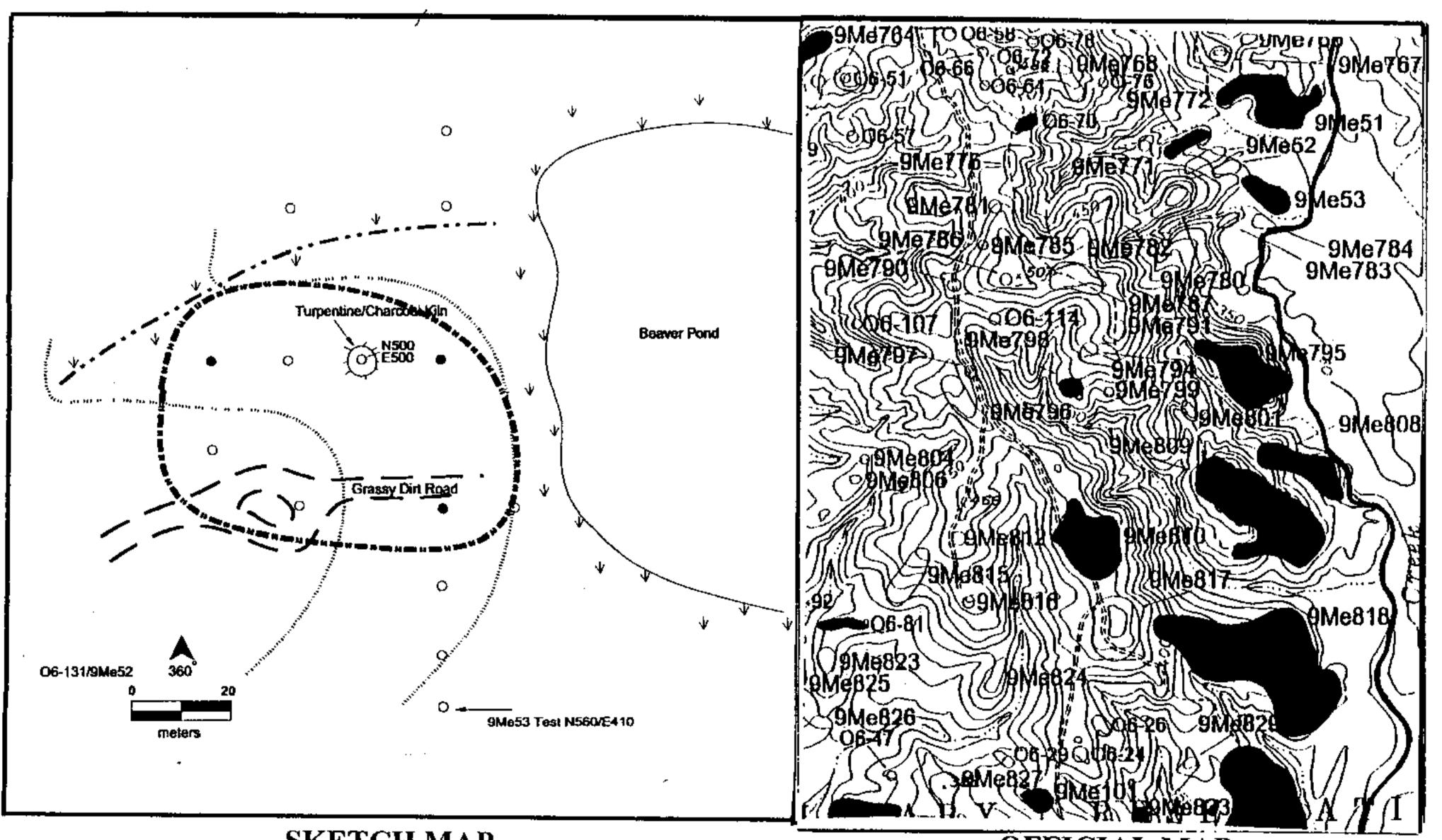
State Site Number:	9Me52b	Institutional Site Number:	06-
		k 2. National Natural Landma rgia Historic Trust 5. HABS 6.	rk HAER
_	-	Eligible 2. <u>Recommended Ineligible</u> ed 5. Listed 6. Unknown 7. Re	
National Register Le	vel of Significance: 1.	Local 2. State 3. National	
Preservation State (S 4. Submerged 9. Graded 1	5. Lake Flooded 6.	Undisturbed 2. Cultivated 3. <u>Eroded</u> Vandalized 7. Destroyed 8. Redepo	
Preservation Prospec	ts: 1. Safe 2. Endange 3. <u>Unknown</u>	ered by:	
Report Title: "Cultur	Elliott Affiliation: S	NVESTIGATIONS <u>outhern Research-Ellerslie, GA</u> Date: <u>Compartment 06, Fort Benning Militar</u>	
Other Reports:			<u> </u>
Artifacts Collected:	chert and quartz flakes,	2 plain sand tempered sherds and oyste	r shell
Location of Field Not	es: same as above		
Name:		Address:	<u>-</u>
Cultural Periods:	-	AL AFFINITY ic and modern	
Phases:			
	FORM PDFDADA	TION AND REVISION	
Date	Name	Institutional Affiliat	ion
12-28-97 Brant I	oflin/Debra Wells	Southern Research-Ellerslie, GA	
8-24-00 Leslie (Cooper	Southern Research-Ellerslie, GA	

1994

Official Site Number: 9Me52 revisit

Official State
Site No. 9ME52

Institutional Site N	umber:	06-131	_ Site Name:		
County: Musc					GS or USNOAA
UTM Zone : 16					
Owner: U.S.					· <u>-</u> ··-
Site Length: 60					
Orientation: 1 N-S	2. <u>E-W</u>	3. NE-SW	4. NW-SE	5. Round	6. Unknown
Kind of Investigation					
			wn 7. Amat		
Standing Architect	ure: 1. Present	2. <u>Abse</u>	<u>nt</u>		
Site Nature: 1. Ploy	wzone 2. Su	bsurface (3. Both 4. On	ly Surface Known	
5. Unl	known 6. Ur	ıderwater			
Midden: 1.Present	t 2.Absent 3.I	Jnknown Fe	atures: 1.Prese	ent 2.Absent	3.Unknown
Percent Disturbanc		Greater than 5		than 50 4.Unkno	
Type of Site (Mill, N	Mound, Quarry, I	ithic Scatter, o	etc.): <u>prehisto</u>	ric camp and histor	ic turpentine kiln
Topography (Ridge	, Terrace, etc.):_	ridge n	ose		
Current Vegetation	(Woods, Pasture	e, etc.):	mixed pine and	hardwood	
Additional Informa	tion: This sit	e consists of a	shallow prehisto	oric lithic scatter and	d historic
turpentine kiln on a 1	idge nose above	the Randall Ci	eek drainage. T	he prehistoric com	ponent is in the
plowzone, with artifa	acts deposited no	deeper than 35	centimeters. T	ne historic kiln is 4	X 4 meters in
diameter and full of		<u> </u>			



SKETCH MAP

(Include sites, roads, streams, landmarks)

OFFICIAL MAP
(Xerox of proper map)

	umber:						
Public State		tional Histori				al Landmark	. —
	3. Geo	orgia Register	4. Georgia	Historic Tru	st 5. H	ABS 6. H	AE
National Re	egister Sta	nding: 1. De	termined Eligil	ole 2. Re	commended	l Ineligible	
	_	- - -	. Nominated			-	ov
National Re	egister Lev	el of Signific	ance: 1. Loca	d 2. State	3. Na	tional	
4. Su	-		o): 1. Und oded 6. Van	isturbed 2 dalized 7.			ted
Preservatio	n Prospec	ts: 1. Safe 2 3. <u>Unknow</u>	2. Endangered <u>m</u>	by:			··••
Report Title	e: "Cultur	Elliott Aff	ORD OF INVillation: South Survey of Comorgia"	ern Researc	n-Ellerslie,C		
Other Repo	orts:						
		•					
Artifacts Co	ollected:	quartz flak	es and 1 plain s	sand tempere	ed sherd		
Artifacts Co	ollected:	quartz flak	es and 1 plain s	sand tempere	ed sherd		
Artifacts Co	ollected:	quartz flak	es and 1 plain s	sand tempere	ed sherd		
		- 	nning, GA				
Location of	Collection	ns: <u>Fort Ber</u>		, , , , , , , , , , , , , , , , , , ,			-
Location of Location of	Collection Field Not	ns: Fort Ber	nning, GA				•
Location of Location of	Collection Field Not	ns: Fort Ber	ning, GA above				•
Location of Location of	Collection Field Not	ns: Fort Ber	ning, GA above				-
Location of Location of Private Col	Collection Field Not lections:	ns: Fort Ber	nning, GA above				
Location of Location of Private Col	Collection Field Not lections:	ns: Fort Ber	nning, GA above Add	ress:			
Location of Location of Private Col	Collection Field Not lections:	ns: Fort Ber	nning, GA above Add	ress:			
Location of Location of Private Col	Collection Field Not lections:	ns: Fort Ber	nning, GA above Add	ress:			
Location of Location of Private Col Name: Cultural Pe	Collection Field Not lections:	ns: Fort Bet same as unknow	nning, GA above Add CULTURAL n prehistoric as	ress:AFFINITY nd unknown	historic		
Location of Location of Private Col Name: Cultural Pe	Collection Field Not lections:	ns: Fort Bet same as unknow	nning, GA above Add	ress:AFFINITY nd unknown	historic		
Location of Location of Private Col Name: Cultural Pe	Collection Field Not lections:	ns: Fort Bet same as unknow	nning, GA above Add CULTURAL n prehistoric as	ress:AFFINITY nd unknown	historic		
Location of Location of Private Col Name: Cultural Pe	Collection Field Not lections:	ns: Fort Bet same as unknow	nning, GA above Add CULTURAL n prehistoric as	ress:AFFINITY nd unknown	historic		
Location of Location of Private Col Name: Cultural Pe	Collection Field Not lections:	ns: Fort Berses: same as	above Add CULTURAL n prehistoric a	ress:AFFINITY nd unknown	historic		
Location of Location of Private Col Name:	Collection Field Not lections:	unknow FORM P	nning, GA above Add CULTURAL n prehistoric as	ress:AFFINITY nd unknown	historic		
Location of Location of Private Col Name: Cultural Pe	Collection Field Not lections:	ns: Fort Berses: same as	Add CULTURAL n prehistoric at	ress:AFFINITY nd unknown	historic	al Affiliatio	

.

.

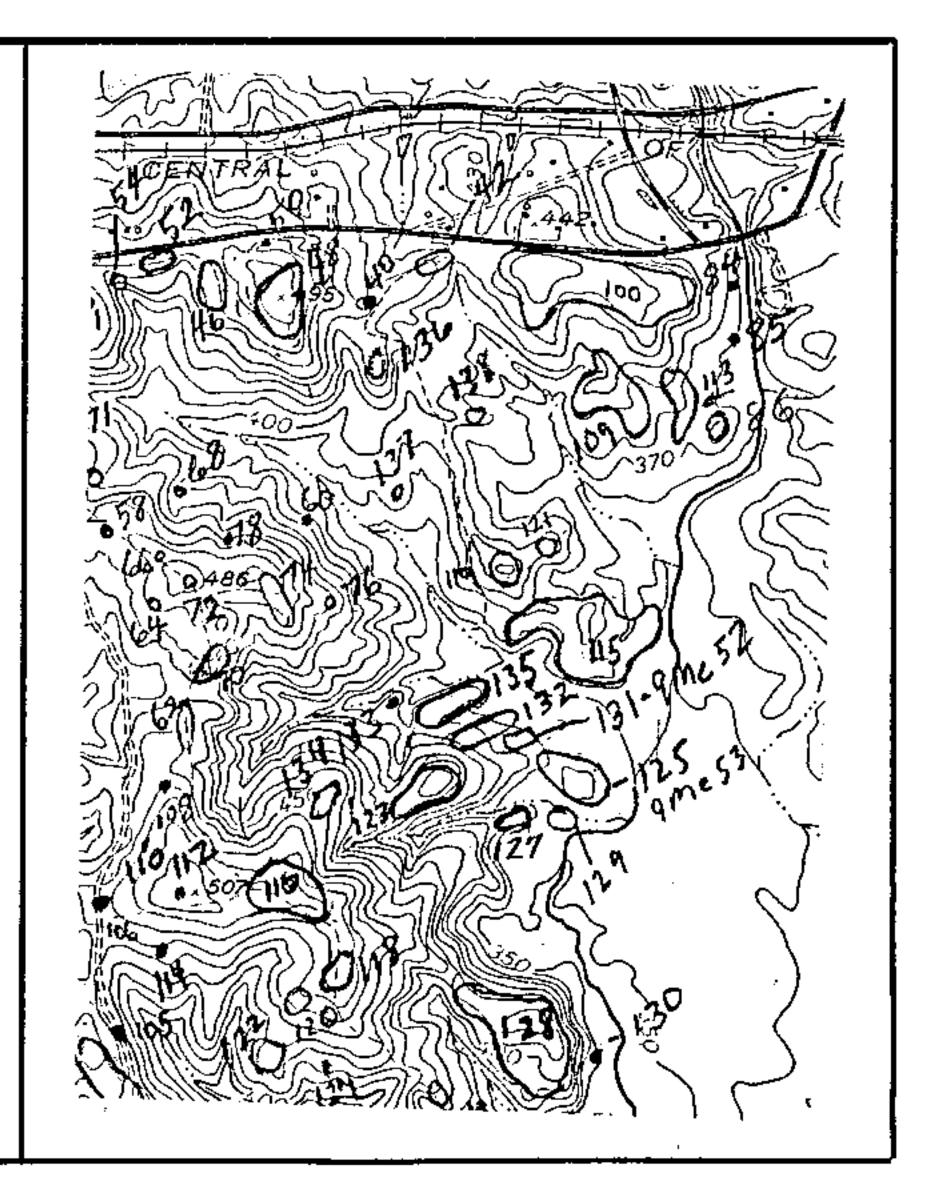
.

1994 Official Site Number: 9Me52

Official State

Institutional	Site Numb	er:	<u>06-131</u>	_Site Name:		·
County:	Muscogee	<u> </u>	Map Name:_	Midland	US	<u>GS</u> or USNOAA
UTM Zone:_	16	UTM East	708440)	_UTM North:	3601990
Owner:	U.S. Arm	У	Addre	ess: Fort Be	enning, GA	<u></u>
Site Length:	60	meters	Width:	30 meters	s Elevation: <u>+</u> -	110 meters
Orientation:	1 N-S	2. <u>E-W</u>	3. NE-SW	4. <u>NW-SE</u>	5. Round	6. Unknown
Kind of Inves	stigation:	1. Survey	2. Testing	3. Exca	vation 4. Docum	entary
		5. Hearsay	6. Unkno	wn 7. Ama	ateur	
Standing Arc	chitecture:	1. Present	2. <u>Abse</u>	<u>nt</u>		
					nly Surface Known	
	5. Unknow	/n 6. Ur	nderwater			•
Midden: 1.1	Present 2.	Absent 3.U	Jnknown Fe	atures: 1.Pres	ent 2. <u>Absent</u>	3.Unknown
Percent Distu	irbance: 1.	None 2 .	Greater than 5	<u>0</u> 3. Less	than 50 4.Unkno	wn
Type of Site ((Mill, Mou	nd, Quarry, I	Lithic Scatter, e	tc.): <u>prehist</u>	oric camp and histori	c turpentine kiln
Topography	(Ridge, Ter	race, etc.):	ridge n	ose		
Current Vege	etation (We	oods, Pasture	e, etc.):	mixed pine and	d hardwood	
				-	toric lithic scatter and	
_	_				The prehistoric comp	
•		-	deeper than 35	centimeters. T	The historic kiln is 4	X 4 meters in
diameter and t	<u>full of char</u>	coal.			-	

SOUTHERN RESEARCH NEVER PROVIDED SKETCH MAP FOR THIS SITE




SKETCH MAP

State Site I	Number:_	9Me52				, , , , , , , , , , , , , , , , , , , 	
Public Stat		Vational Historic eorgia Register			ational Natur rust 5. H		
National R 3. R	egister St ecommen	tanding: 1. Det ded Eligible 4.	ermined Eli Nominated	gible 2. <u>F</u> 5. Listed	ecommende 6. Unkno	<u>d Ineligil</u> wn 7.	<u>ble</u> Removed
National R	egister L	evel of Significa	ance: 1. Lo	ocal · 2. Sta	te 3. Na	ational	
4. Si	ıbmerged	Select up to Two 5. Lake Floo 10. Razed	o): 1. Ui oded 6. Va	ndisturbed andalized 7			
Preservatio	n Prospe	ects: 1. Safe 2	-	d by: <u>ro</u>	ad constructi	ion/loggi	ng
Report Titl	e: <u>"Cultu</u>	RECC Elliott Affi ral Resources In ee County, Geor	liation: Sou		ch-Ellerslie,		
		· · · · · · · · · · · · · · · · · · ·					··
·							
Artifacts Control of Location of	ollected:_ Collection	quartz flake ons: Fort Beni otes: same as a	s and 1 plain	n sand tempe	red sherd		
Location of Private Col	Collections:	quartz flake ons: Fort Beni otes: same as a	s and 1 plain	n sand tempe	red sherd		
Location of Location of Private Col	Collections:	ons: Fort Beni otes: same as a	s and 1 plain ning, GA above Ad ULTURAI	dress:	red sherd		
Location of Location of Private Col	Collections:	ons: Fort Benderal Same as a	ning, GA above Ad ULTURAI prehistoric	dress:	red sherd		

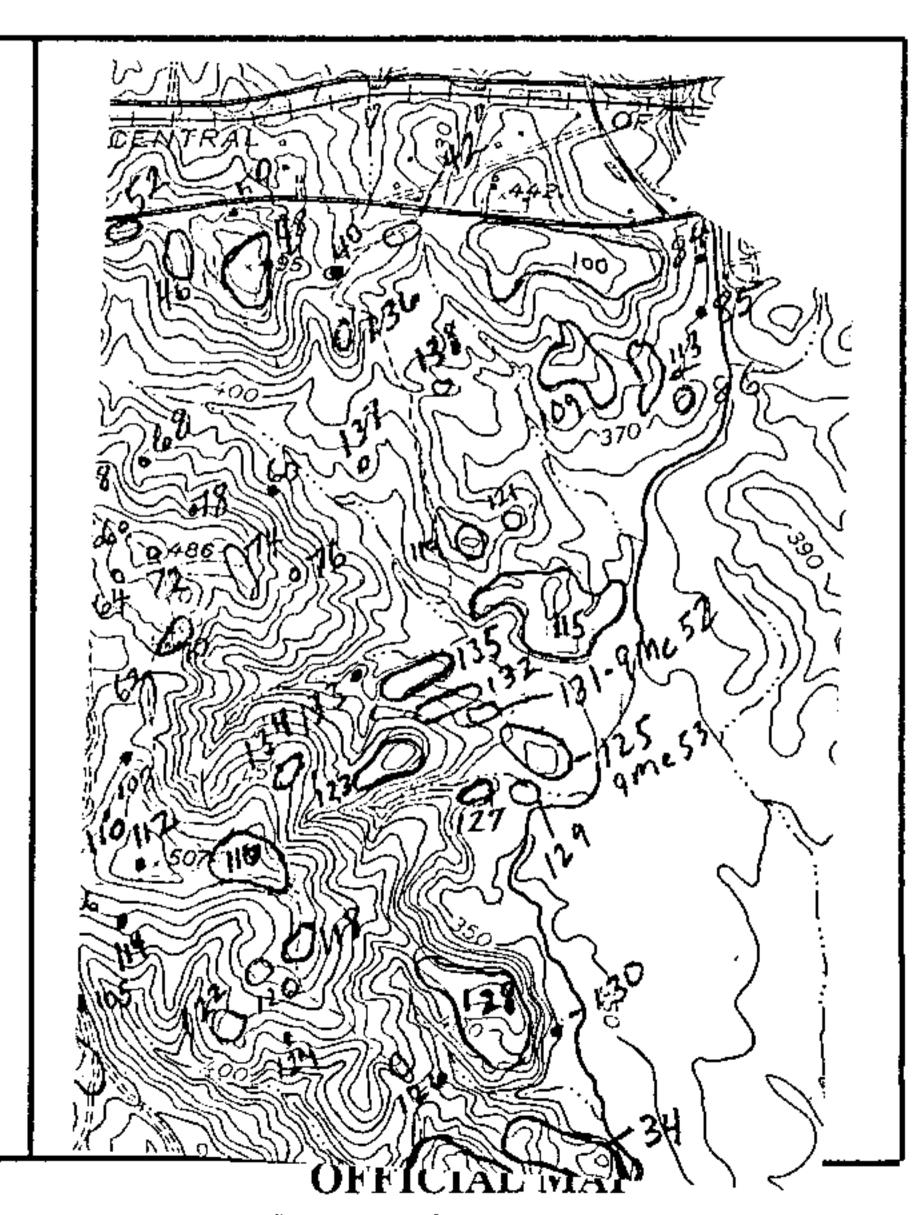
. . . •

Official Site Number: 9M€52



Institutional	Site Numb	er:	06-132	_Site Nam	e:			
County:	Muscogee	<u>- </u>	Map Name:_	Midland		<u>U</u> :	SGS or US	NOAA
UTM Zone:_	16	_UTM East:	70603 (9 70434	<u>√O</u> UTM	I North:	360152	FO:3(0)1000
Owner:	U.S. Arm	У	Addre	ess: <u>Fo</u>	<u>rt Benning</u>	, GA		
Site Length:	130	meters	Width:	<u>40</u> m	eters Elev	ation: <u>+</u>	113	_ meters
Orientation:								nown
Kind of Inves	tigation:					4. Docu	mentary	
		•	6. Unkno		Amateur			
Standing Arc	hitecture:	1. Present	2. <u>Abse</u>	<u>nt</u>				
Site Nature:				B. Both	4. Only Su	rface Known		
		vn 6. Un			D	2. 4 1	2 1 1-1	
Midden: 1.H	_		Jnknown Fe					wn
Percent Distu						0 4.Unkr		
Type of Site (Mill, Mou	nd, Quarry, L	Lithic Scatter, e	etc.): <u>pre</u>	<u>chistoric ca</u>	mp and mod	ern isolate	
Topography ((Ridge, Te	race, etc.):	ridge n	ose				
Current Vege	etation (W	oods, Pasture	e, etc.):	dense hard	lwood and	pine saplings	s and under	brush
Additional In ridge nose aborecovered at 6	ve the Ran	dall Creek d	rainage. The s	ite is defla	ted from cu	ıltivation. Or		

SOUTHERN RESEARCH NEVER PROVIDED SKETCH MAP FOR THIS SITE



SKETCH MAP

(Include sites, roads, streams, landmarks)

(Xerox of proper map)

State Site Number: 914252 Ins	titutional Site Number:_	06-132
Public Status: 1. National Historic Landmark 3. Georgia Register 4. Georgia		
National Register Standing: 1. Determined Elig 3. Recommended Eligible 4. Nominated	ible 2. <u>Recommended</u> 5. Listed 6. Unknow	Ineligible n 7. Removed
National Register Level of Significance: 1. Loc	al 2. State 3. Nati	onal
Preservation State (Select up to Two): 1. Und 4. Submerged 5. Lake Flooded 6. Van 9. Graded 10. Razed	disturbed 2. Cultivated dalized 7. Destroyed	3. <u>Eroded</u> 8. Redeposited
Preservation Prospects: 1. Safe 2. Endangered 3. Unknown	by: <u>road constructio</u>	n/logging
RECORD OF INV Supervisor: Daniel Elliott Affiliation: Sout Report Title: "Cultural Resources Inventory of C Reservation, Muscogee County, Georgia"	hern Research-Ellerslie, Ga	
Other Reports:		<u> </u>
Artifacts Collected: chert and quartz flakes, 2 pl	ain sand tempered sherds a	and oyster shell
Location of Collections: Fort Benning, GA Location of Field Notes: same as above Private Collections:		
Name: Add	lress:	
CULTURAL Cultural Periods: unknown prehistoric a		
Phases:		
FORM PREPARATION Date Name 12-28-97 Brant Loflin/Debra Wells Section 12-28-97	ON AND REVISION Institutional outhern Research-Ellerslie	

•

Official State
Site No. 9M052

GEORGIA ARCHAEOLOGICAL SURVEY

ate Site I stit.Site		53 52	Site	*** *********************************	·—·—····	
cation UTM Refer	(County	360,20,0 NORTHING	Lat	PhotosI.or	NORTHING	
Owner Descript Condition	ion (Acreage_on and Use;Int	;Site	ressElevation, aborgraphy;Vegetat	ve sea level ion;Erosion,E	;Soil	Type(s)
p Reference	Recommendation Reference	S	eorgia Archaeologic ite File 573 eport No.	:81		
tetch Map	ot Site**			Offici	al Map	

**Show relationship to nearby sites, access roads, streams, and major landmarks, and indicate scale.

^{*}Complete all categories even if unknown (U/K), unavilable (U/A), incomplete (I/C), or see attachment (S/A); explain if necessary.

Inst. Site No.	_			
# 11 12 C C C C C C C C C C C C C C C C C	Inst.	Site	No.	

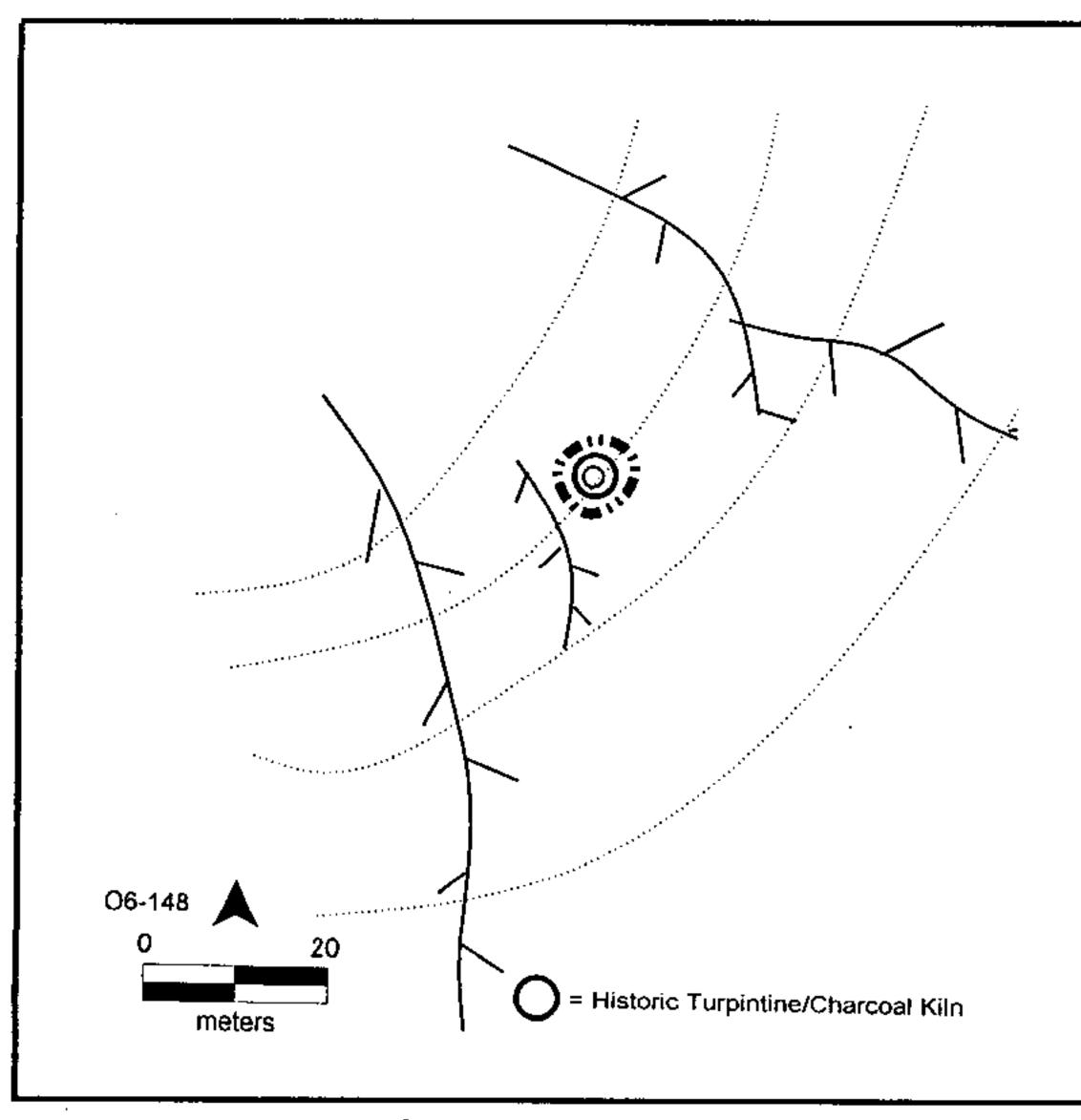
RECORD OF MATERIALS

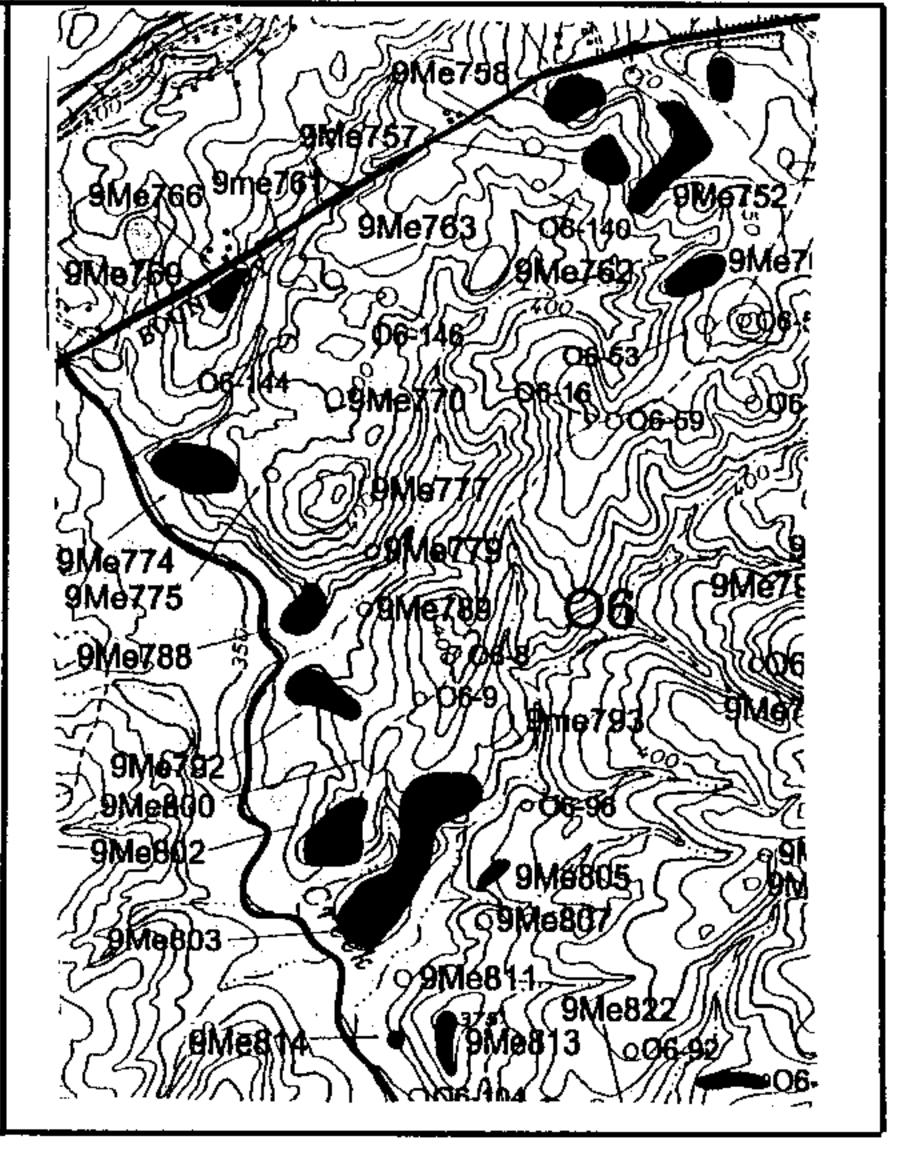
Correct	ed by Survey	—,¬»·•————————————————————————————————————	
			
		Acc. No./Storage	
Subseque	ent Collections	Date	c.No./Storage
Collecto	or		
Collecto			
Private	Collections		
Collect		Address	
Type of	Material		
Collect	or_	Address	·
Type of	Material		
	lon Record	Date Acc	.No./Storage
Supervis Supervis	sor		
Supervis	sor		
Publishe	ed Record		
······································	· · · · · · · · · · · · · · · · · · ·	- 	
		· · · · · · · · · · · · · · · · · · ·	
		CULTURAL AFFINITY	
Prelimir	nary Classificati	lon	
			
Subseque	ent Classificatio)n	
	······	· · · · · · · · · · · · · · · · · · ·	
······································	······································	37. M. T. Carles - D. F. Carles - C. T. Carles - C.	· · · · · · · · · · · · · · · · · · ·
		NATIONAL REGISTER OF HISTORIC PLACES	
Eligible	for Nomination	(circle appropriate response): Yes No Nomir	ated Registers
Justific	cation		
			,
Cultural	Significance (c	circle appropriate evaluation): Local State	National
Cultural Justific	Significance (cation_	circle appropriate evaluation): Local State	National
Cultural	Significance (cation_	eircle appropriate evaluation): Local State	National
Cultural	Significance (cation		National
Cultural	Significance (cation	rircle appropriate evaluation): Local State FORM COMPLETION/UPDATE	
Justific	Significance (cation		National Punch Card Sub (Circle Respon
Justific	ation	FORM COMPLETION/UPDATE	Punch Card Sub (Circle Respon
Justific	ation	FORM COMPLETION/UPDATE	Punch Card Sub (Circle Respondence Yes No.
Justific	ation	FORM COMPLETION/UPDATE	Punch Card Sub (Circle Respondance Yes No. 1922
Cultural	ation	FORM COMPLETION/UPDATE	Punch Card Sub (Circle Respondance Yes No.

Official Site Number: 9Me779

Official State
Site No. 9ME 779

Institutional Site Number	er: <u>06-148</u>	Site Name:_		
County: Muscogee				
UTM Zone: 16	UTM East:	6180	_UTM North:	3601690
Owner: U.S. Army	<u></u>	ddress: Fort B	enning, GA	- •
Site Length: 5				
Orientation: 1 N-S	2. E-W 3. NE-SW	4. NW-SE	5. Round	6. Unknown
Kind of Investigation:	1. <u>Survey</u> 2. Te	sting 3. Exca	vation 4. <u>Docum</u>	nentary
	5. Hearsay 6. Un	nknown 7. Am	ateur	
Standing Architecture:				
Site Nature: 1. Plowzone	e 2. Subsurface	3. <u>Both</u> 4. <u>C</u>	nly Surface Known	
5. Unknow	n 6. Underwater		•	
Midden: 1.Present 2.A	Absent 3.Unknown	Features: 1.Pres	sent 2.Absent	3.Unknown
Percent Disturbance: 1.	None 2. Greater th	an 50 3. Less	than 50 4.Unkne	own
Type of Site (Mill, Moun	d, Quarry, Lithic Scat	ter, etc.): histori	c turpentine/tar kiln	
Topography (Ridge, Ter	race, etc.): sid	le slope of main rid	ge	·
	 			
Current Vegetation (Wo	ods, Pasture, etc.): ma	ture loblolly pine s	stand with dense und	erstory
Additional Information:	This site is a histo	<u>ric kiln on a main</u>	ridge top above the F	Randall Creek
drainage. The kiln is 4x4	meters in diameter an	d approximately 30) -40 centimeters hig	h. A shovel test in
the kiln demonstrated is v	vas full of charcoal.			





SKETCH MAP

(Include sites, roads, streams, landmarks)

OFFICIAL MAP
(Xerox of proper map)

State Site Number	: <u>9Me779</u>	Institutional Site Number:	
D., L. 1:	Mational Historia I and	orle 2 Nictional Nictional Landauce	l.
		ark 2. National Natural Landmar	
3. (Georgia Register 4. Ge	orgia Historic Trust 5. HABS 6.	HAEK
National Register 9	Standing: 1. Determined	Eligible 2. <u>Recommended Ineligible</u>	
_		ated 5. Listed 6. Unknown 7. Re	moved
J. Recomme	maca Engible 4. I volima	ited 5. Disted 6. Olikhovii 7. Ite	moved
National Register	Level of Significance: 1	Local 2. State 3. National	
Preservation State	(Select up to Two): 1	. Undisturbed 2. Cultivated 3. Eroded	
	•	. Vandalized 7. Destroyed 8. Redepo	sited
9. Graded			
Duccomication Ducce	nanta 1 Safa - 2 Endand	ranad bree	
rreservation Prosp	pects: 1. Safe 2. Endang 3. <u>Unknown</u>	gered by:	
	J. <u>CHRIQ WII</u>		
	RECORD OF	INVESTIGATIONS	
Supervisor:Dani	el Elliott Affiliation:	Southern Research-Ellerslie, GA Date:_	10-99
_		Compartment 06, Fort Benning Military	
	gee County, Georgia"		
	····		
Other Reports:			
•			
Artifacts Collected	: none		
Artifacts Collected	: none		
Artifacts Collected			
Artifacts Collected			-
Artifacts Collected Location of Collect	tions: Fort Benning, GA		-
Artifacts Collected Location of Collect Location of Field N	tions: Fort Benning, GA Notes: same as above		-
Artifacts Collected Location of Collect Location of Field N	tions: Fort Benning, GA Notes: same as above		-
Artifacts Collected Location of Collect Location of Field N	tions: Fort Benning, GA Notes: same as above		-
Artifacts Collected Location of Collect Location of Field N Private Collections	tions: Fort Benning, GA Notes: same as above		
Artifacts Collected Location of Collect Location of Field N Private Collections	tions: Fort Benning, GA Notes: same as above	Address:	
Artifacts Collected Location of Collect Location of Field N Private Collections Name:	tions: Fort Benning, GA Notes: same as above s: CULTUI	Address:	
Artifacts Collected Location of Collect Location of Field N Private Collections Name:	tions: Fort Benning, GA Notes: same as above s: CULTUI	Address:	
Artifacts Collected Location of Collect Location of Field N Private Collections Name:	tions: Fort Benning, GA Notes: same as above s: CULTUI	Address:	
Location of Collected Location of Field N Private Collections Name: Cultural Periods:	tions: Fort Benning, GA Notes: same as above s: CULTUI	Address:	
Location of Collected Location of Field N Private Collections Name: Cultural Periods:	tions: Fort Benning, GA Notes: same as above S: CULTUI unknown prehis	Address:	
Location of Collected Location of Field N Private Collections Name: Cultural Periods:	tions: Fort Benning, GA Notes: same as above S: CULTUI unknown prehis	Address:	
Location of Collected Location of Field N Private Collections Name: Cultural Periods:	tions: Fort Benning, GA Notes: same as above S: CULTUI unknown prehis	Address:	
Location of Collected Location of Field N Private Collections Name: Cultural Periods: Phases:	rions: Fort Benning, GANotes: same as above CULTUI unknown prehis FORM PREPARA	Address: RAL AFFINITY storic ATION AND REVISION	
Location of Collected Location of Field N Private Collections Name: Cultural Periods: Phases: Date	rions: Fort Benning, GANotes: same as above CULTUI unknown prehis FORM PREPARA Name	Address: RAL AFFINITY storic ATION AND REVISION Institutional Affiliation	
Location of Collected Location of Field N Private Collections Name: Cultural Periods: Phases: Date	rions: Fort Benning, GANotes: same as above CULTUI unknown prehis FORM PREPARA	Address: RAL AFFINITY storic ATION AND REVISION	

.

.

Official State

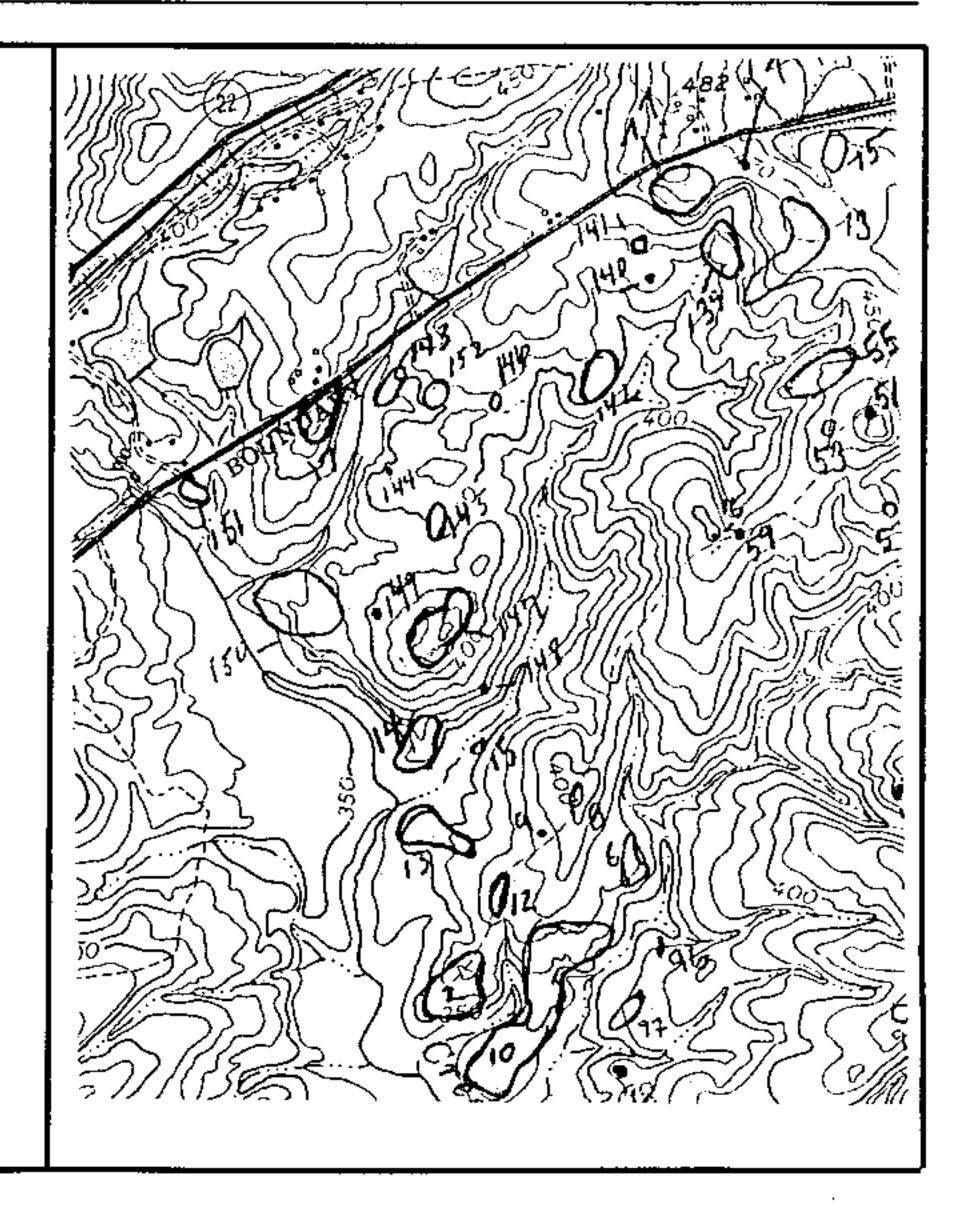
GEORGIA ARCHAEOLOGICAL SITE FORM

1994 Official Site Number: 9ME 779

Site	No.	911	IE:	779
				Parkers on the second of the s

Institutional Site Number:	<u>06-148</u>	_ Site Name:		
County: Muscogee	Map Name:_	Midland		<u>USGS</u> or USNOAA
UTM Zone: 16 UTM	East: 706180	<u>U</u> T	M North:_	3601690
Owner: U.S. Army	Addre	ess: Fort Bennin	ıg, GA	
Site Length: 5	neters Width:	5 meters Ele	evation: <u>+</u> -	113 meters
Orientation: 1 N-S 2. E-V	V 3. NE-SW	4. NW-SE	5. <u>Roun</u>	<u>d</u> 6. Unknown
Kind of Investigation: 1. Su	<u>rvey</u> 2. Testing	3. Excavation	n 4. Do	cumentary
5. He	arsay 6. Unkno	wn 7. Amateur		
Standing Architecture: 1. Pr	resent 2. Abse	<u>nt</u>		
Site Nature: 1. Plowzone	2. Subsurface 3	8. <u>Both</u> 4. <u>Only 8</u>	Surface Kno	<u>wn</u>
5. Unknown	Underwater			
Midden: 1.Present 2.Absent	3.Unknown Fe	atures: 1.Present	2.Absent	3.Unknown
Percent Disturbance: 1. None	2. Greater than 5	3. Less than	50 4.U ₁	nknown
Type of Site (Mill, Mound, Qu	arry, Lithic Scatter, e	etc.): historic tur	<u>entine/tar k</u>	iln
				<u> </u>
Topography (Ridge, Terrace, e	etc.): side slo	pe of main ridge		
	î,	· · · · - · ·		
Current Vegetation (Woods, F	asture, etc.): <u>mature</u>	loblolly pine stand	with dense	understory
	·		· · · ·	
Additional Information:T		-	•	
drainage. The kiln is 4x4 meter	_ ,	proximately 30 -40	<u>centimeters</u>	high. A shovel test in
the kiln demonstrated is was ful	l of charcoal.		<u> </u>	<u> </u>

SOUTHERN RESEARCH **NEVER PROVIDED SKETCH** MAP FOR THIS SITE



SKETCH MAP

(Include sites, roads, streams, landmarks)

OFFICIAL MAP (Xerox of proper map)

	er: 9ME 779 Institutional Site Number: 06-148
	 National Historic Landmark Georgia Register Georgia Historic Trust HABS HAER
	er Standing: 1. Determined Eligible 2. Recommended Ineligible mended Eligible 4. Nominated 5. Listed 6. Unknown 7. Removed
National Registe	er Level of Significance: 1. Local 2. State 3. National
4. Submer	te (Select up to Two): 1. Undisturbed 2. <u>Cultivated</u> 3. <u>Eroded</u> rged 5. Lake Flooded 6. Vandalized 7. Destroyed 8. Redeposited 10. Razed
Preservation Pro	ospects: 1. Safe 2. Endangered by: <u>road construction/logging</u> 3. Unknown
	RECORD OF INVESTIGATIONS
Supervisor: Da	aniel Elliott Affiliation: Southern Research-Ellerslie, GA Date: 12-28-97
	Cultural Resources Inventory of Compartment 06, Fort Benning Military
	cogee County, Georgia"
Other Reports:_	
· · · · · · · · · · · · · · · · · · ·	····
	ted:none
Artifacts Collect	······································
Artifacts Collect	
Artifacts Collect	
Location of Colle	ections: Fort Benning, GA d Notes: same as above
Location of Colle	ections: Fort Benning, GA
Location of Colle	ections: Fort Benning, GA d Notes: same as above
Location of Colle	ections: Fort Benning, GA d Notes: same as above
Location of Collection Private Collection	ections: Fort Benning, GA d Notes: same as above
Location of Collection Private Collection	ections: Fort Benning, GA d Notes: same as above
Location of Collection Private Collection	ections: Fort Benning, GA d Notes: same as above
Location of Collection Location of Field Private Collection Name:	ections: Fort Benning, GA d Notes: same as above ons: Address: CULTURAL AFFINITY
Location of Collection Location of Field Private Collection Name:	ections: Fort Benning, GA d Notes: same as above ons: Address: CULTURAL AFFINITY
Location of Collection Location of Field Private Collection Name:	ections: Fort Benning, GA d Notes: same as above ons: Address: CULTURAL AFFINITY
Location of Collection of Field Private Collection Name: Cultural Periods	ections: Fort Benning, GA d Notes: same as above ons: Address: CULTURAL AFFINITY
Location of Collection of Field Private Collection Name: Cultural Periods	ections: Fort Benning, GA d Notes: same as above ons: Address: CULTURAL AFFINITY s: unknown prehistoric

Date	Name	Institutional Affiliation
12-28-97	Brant Loflin/Debra Wells	Southern Research-Ellerslie, GA
		<u></u>
		

O

indicate scale.

GEORGIA ARCHAEOLOGICAL SURVEY

te Site No.* 9 Li 48 tit.Site No. AMNH 111	Site Name North Mound Site Photos
ation (County Liberty	Lat. Long)
UTM References	
1 148,6115,0 13,510,417	2.5 8
PONE EASTING MORTHING	ZONE EASTING NORTHING
c 4186/1/0 35047	
Owner SCI Foundation Inc. Add	iress P.O.Box 207 Z Midway, Ga. 31320
Description (Acreage;Site	Elevation, above sea level 1.5m/; Soil Type[s]; Present
Condition and Use; Intrusions; Topo	ography;Vegetation;Erosion,Etc.)
4 T •	
Located just north o	f AMNH transect C-6, in the center of the isla
in North Pasture. It	is approx. 50 m. southeast of North Beach Rus.
1 mile nor	th of the main compound.
The second and 11st th	ought to be a burial mound but excavacion
	dorn feature. An undecaved wood <u>structure</u>
Depart found collanged	inside of a pit. The only cultural material
were several metal f	ragments. It was discovered that this is the
site of a relatively	recent turpentine rendering station.
arks and Recommendations	
Reference USGS TOPO mi	nute series Sapelo Sound, Ga. 5+ CAth 7.5
ial Photo Reference	
etch Map of Site**	Official Map
	TANC TO
1 47	
METERS	
0 20 40	
	ALL SILVERS
	416
Vo	
Vor.	
North a	114 SID SIII
TVORTAL S	
VORTH BERT	510 510
Voc. III Gracu	Artesian C ioe Su Well W
TORTH THE SERVICE	510710
TORTH BERCH	510710
Torrai Sere	510 510
Torra Serie	Artesian Well w
Torra Refer	Artesian Well w
Torra Brack	Artesian Well w
Torra Street	Artesian Well w
Torrit No kitt	Artesian Well w
TOPTH SEPTE	Artesian Well w
Torra Street	Artesian Well 419
TORTH SERVER	Artesian Well 419
TOPTH.	Artesian Well w

*Complete all categories even if unknown (U/K), unavilable (U/A), incomplete (I/C), or see attachment (S/A): explain if necessary.

RECORD OF MATERIALS

Collected by Survey		······································	
·	· · · · · · · · · · · · · · · · · · ·	· · · · · · · · · · · · · · · · · · ·	
	Acc. No./Stor	age	
Subsequent Collections Collector Collector Collector	Date	Ac	No./Storage
Private Collections Collector Type of Material	Address		
Collector Type of Material	Address		
Excavation Record Supervisor D.H. Thomas (AMNH) Supervisor	Date 3/1975	28.0/66,869	.No./Storage
ublished RecordNone	_		
······································			
reliminary Classification Modern ubsequent Classification			
ligible for Nomination (circle appropr	EGISTER OF HISTO	Yes No Nomin	ated (Registered)
ustification SCI was registered	as a National	Historic Land	dmark in 1970.
ultural Significance (circle appropria ustification_	te evaluation):	Local State	National
	•		
FORM	COMPLETION/UPD	ATE	
Name Prof. Status 1987 D. Peter Curat. ass't.		Contract/Proj. SCI_Foundation	
			Yes No
			Yes No
			Yes No

GEORGIA ARCHAEOLOGICAL SURVEY

Site	number:	2,48	•	ı	. 1	a l	Ш
			_ •			n r	7-7

site name: Burial mds (?) at the North End

Photo number:

Location: St. Catherines Is.

Owner:

History of site area:

Agricultural history:

Soil:


General remarks: Moore

	• •	·	·	
	<u>.</u>			
			<u>, , , , , , , , , , , , , , , , , , , </u>	
	•			

Observer:

Date:





RECORD OF MATERIALS

Collected by survey //c	ore	• • •
Subsequent collections:		
Collector	Date	Acc. No.
Collector	Dațe	Acc. No.
Collector	Date	Acc. No.
Private Collections:		
OwnerAd	dress	Material
Owner Ad	dress	Material
Excavation Record:		
Supervisor	Date	Museum
Supervisor	Date	Museum
Publication Record: Moore 1897 p. 8	39	
	CULTURAL AFFINITY	
Classification of site	·	
Relationships to others in	n area	
Other observations		
		· /
		

1997 Official Site Number: 911609

Official State Site Na. 921600

Institutional Site Number: NRMU E4.1 Locus 7

Map Name: Taylor's Creek, GA County: Liberty

USGS or USNOAA

UTM East: 435417 UTM North: 3536498 UTM Zone: 17

Address: Owner: US Army

Site Length: 45 meters Width: 30 meters Elevation: + - 18.9 meters

Orientation: 1 N-S 2. E-W 3. NE-SW 4. NW-SE 5. Round 6. Unknown

Kind of Investigation: 1. Survey 2. Testing 3. Excavation 4. Documentary

5. Hearsay 6. Unknown 7. Amateur

Standing Architecture: 1. Present 2. Absent

Site Nature: 1. Plowzone 2. Subsurface 3. Both 4. Only Surface Known

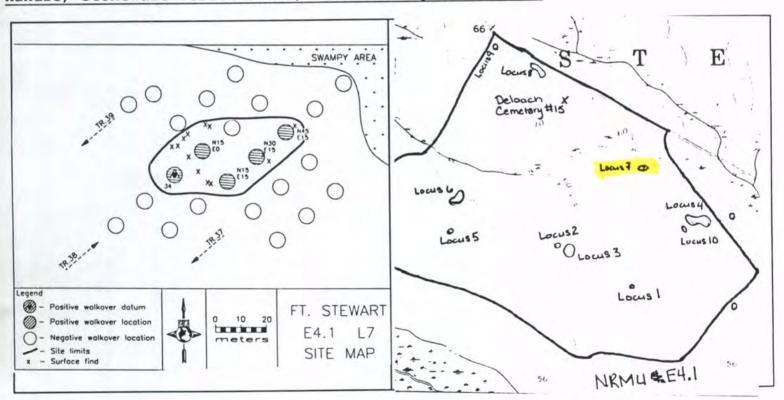
5. Unknown 6. Underwater

Midden: 1.Present 2.Absent 3.Unknown Features: 1.Present 2.Absent 3.Unknown Percent Disturbance: 1. None 2. Greater than 50 3. Less than 50 4. Unknown Type of Site (Mill, Mound, Quarry, Lithic, etc.): Historic Artifact Scatter,

Turpentine Camp

Topography (Ridge, Terrace, etc.): Terrace

Current Vegetation (Woods, Pasture, etc.): Pine Forest with scattered Hardwoods Additional Information: Cultural material observed on surface consisted of a broken iron pot, an iron kettle, an iron hoe, other undifferentiated iron fragments, whiteware, glass, metal turpentine cups, a stoneware jug top w/ strap handle, stoneware vessel bases, an a brown glass bottle.



SKETCH MAP

OFFICIAL MAP

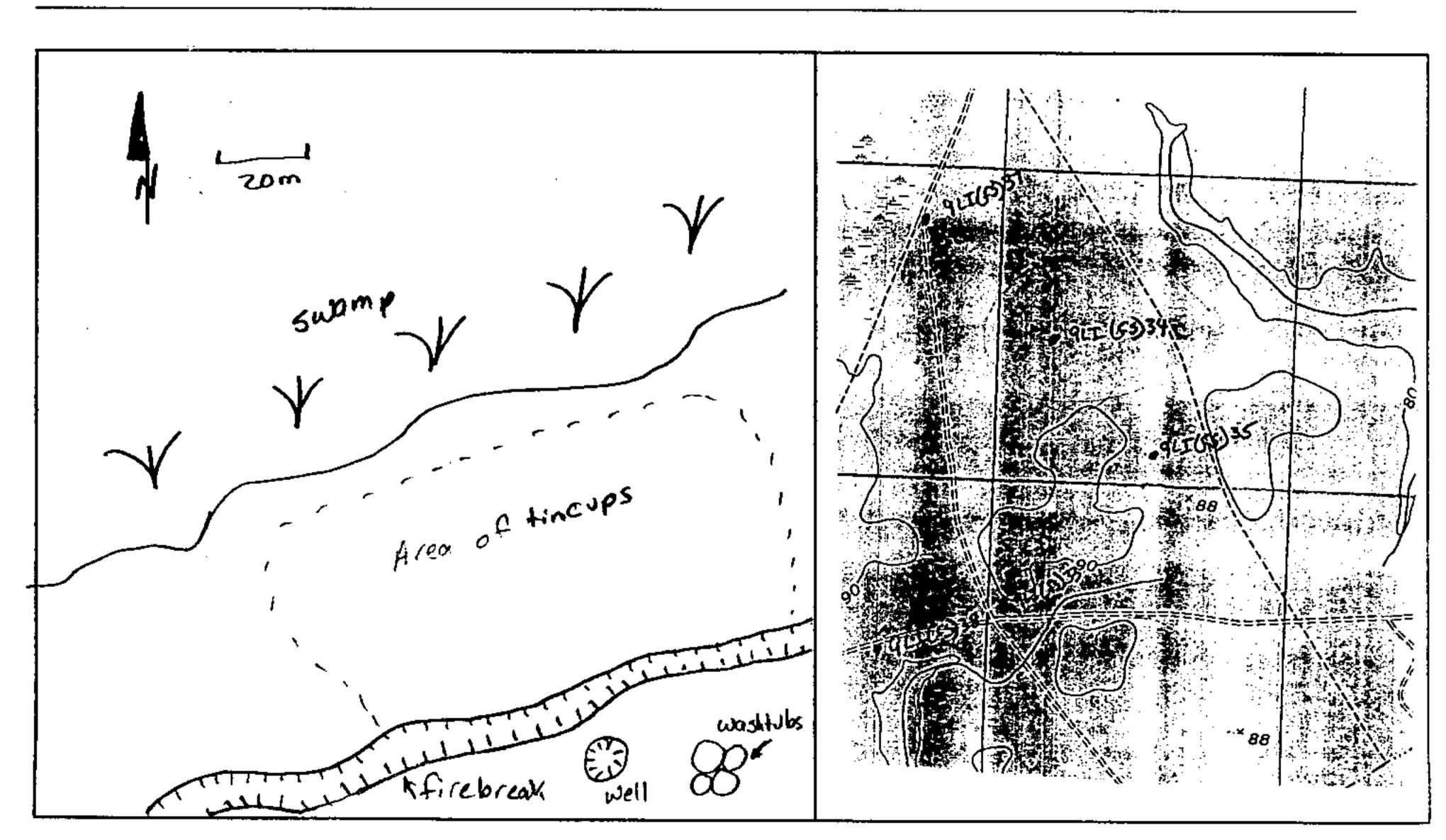
(Include sites, roads, streams, landmarks) (Xerox of proper map)

State Site Number: 94 609 Institutional Site Number: NRMU E4.1 Locus 7 Public Status: 1. National Historic Landmark 2. National Natural Landmark 3. Georgia Register 4. Georgia Historic Trust 5. HABS 6. HAER National Register Standing: 1. Determined Eligible 2. Recommended Ineligible 3. Recommended Eligible 4. Nominated 5. Listed 6. Unknown 7. Removed National Register Level of Significance: 1. Local 2. State 3. National Preservation State (Select up to Two): 1. Undisturbed 2. Cultivated 3. Eroded 4. Submerged 5. Lake Flooded 6. Vandalized 7. Destroyed 8. Redeposited 9. Graded 10. Razed Preservation Prospects: 1. Safe 2. Endangered by: Future military activity, and logging 3. Unknown RECORD OF INVESTIGATIONS Supervisor: Jim Ambrosino Affiliation: PCI Date: 6-15-99 Report A Phase I Archaeological Survey of 9732.6 Acres at Fort Stewart Military Reservation, Georgia Georgia Archaeological Other Reports: Site File Artifacts Collected: glass, stoneware Report No._5209 Location of Collections: Fort Stewart, GA Location of Field Notes: Fort Stewart, GA Private Collections: Address: Name: CULTURAL AFFINITY Cultural Periods: Mid 20th Century Historic Phases: FORM PREPARATION AND REVISION

Date Name Institutional Affiliation
5-10-99 Meghan Ambrosino Panamerican Consultants, Inc.

Official Site Number: 9Li 546

Institutional Site Number: 9LI(FS)34 Site Name:
County: Liberty Map Name: Willie USGS OR USNOAA
UTM Zone: 17
Owner: U.S. Army Address: Fort Stewart
Site Length: 30 meters Width: 30 meters Elevation: + - +25 meters
Orientation: 1. N-S 2. E-W 3. NE-SW 4. NW-SE 5. Round 6. Unknown
Kind of Investigation: 1. Survey 2. Testing 3. Excavation 4. Documentary
5. Hearsay 6. Unknown 7. Amateur
Standing Architecture: 1. Present 2. Absent
Site Nature: 1. Plowzone 2. Subsurface 3. Both 4. Only Surface Known
5. Unknown 6. Underwater
Midden: 1. Present 2. Absent 3. Unknown Features: 1. Present 2. Absent 3. Unknown
Percent Disturbance: 1. None 2. Greater than 50 3. Less than 50 4. Unknown
Type of Site(Mill, Mound, Quarry, Lithic Scatter, etc.): Turpentine harvest and transfer site 2.75
Topography (Ridge, Terrace, etc.): edge of swamp
Current Vegetation (Woods, Pasture, etc.): pine forest
Additional Information: Turpentine cup fragments rusting out of stumps



SKETCH MAP (Include sites, roads, streams, landmarks)

OFFICIAL MAP
(Xerox of proper map)

State Site Number:_	9LI 34L	Institutional Site Number:	9LI(FS)34	<u> </u>
Public Status:	 National Historic I Georgia Register 	Landmark 4. Georgia Historic Trust	2. National Nati 5. HABS	ıral Landmark 6. HAER
National Register St 3. Rec	anding: 1. Des ommended Eligible	termined Eligible 4. Nominated 5. Listed	2. Recommende 6. Unknown	ed Ineligible 7. Removed
National Register Le	evel of Significance:	1. Local	2. State	3. National
Preservation State (2) 4. Submerged 9. Graded	Select up to Two): 5. Lake Flooded 10. Razed	1. Undisturbed 6. Vandalized 7. Destroyed	 Cultivated Redeposited 	
Preservation Prospe	cts: 1. Safe	2. Endangered by: military ac	<u>tivities</u> 3. Unkn	own
of Archaeology Report No. \(\frac{4\psi}{4\psi} \right Supervisor: \(\text{Dave M} \) Report Title: \(\)		D OF INVESTIGATIONS ion: Southern Research/Fort S	tewart_Date: 23	8 Mar 95
Other Reports:				
Artifacts Collected:_shallow well		d: galvanized wash tubs, turpenti	ne cup fragment	s, glass, bricks,
	otes: <u>CRM Office, I</u>	ffice, Environmental Division, Environmental Division, DPW,	Fort Stewart	art :
Name:		ddress:		<u></u>
Cultural Periods:		LTURAL AFFINITY		
Phases: Early 20th	n century			
	FORM PRI	EPARATION AND REVISIO	N	
Date		Name	Institutiona	l Affiliation
28 Mar 95	Dave l	McKivergan	Southern Res	earch
<u>. —</u>			<u> </u>	·

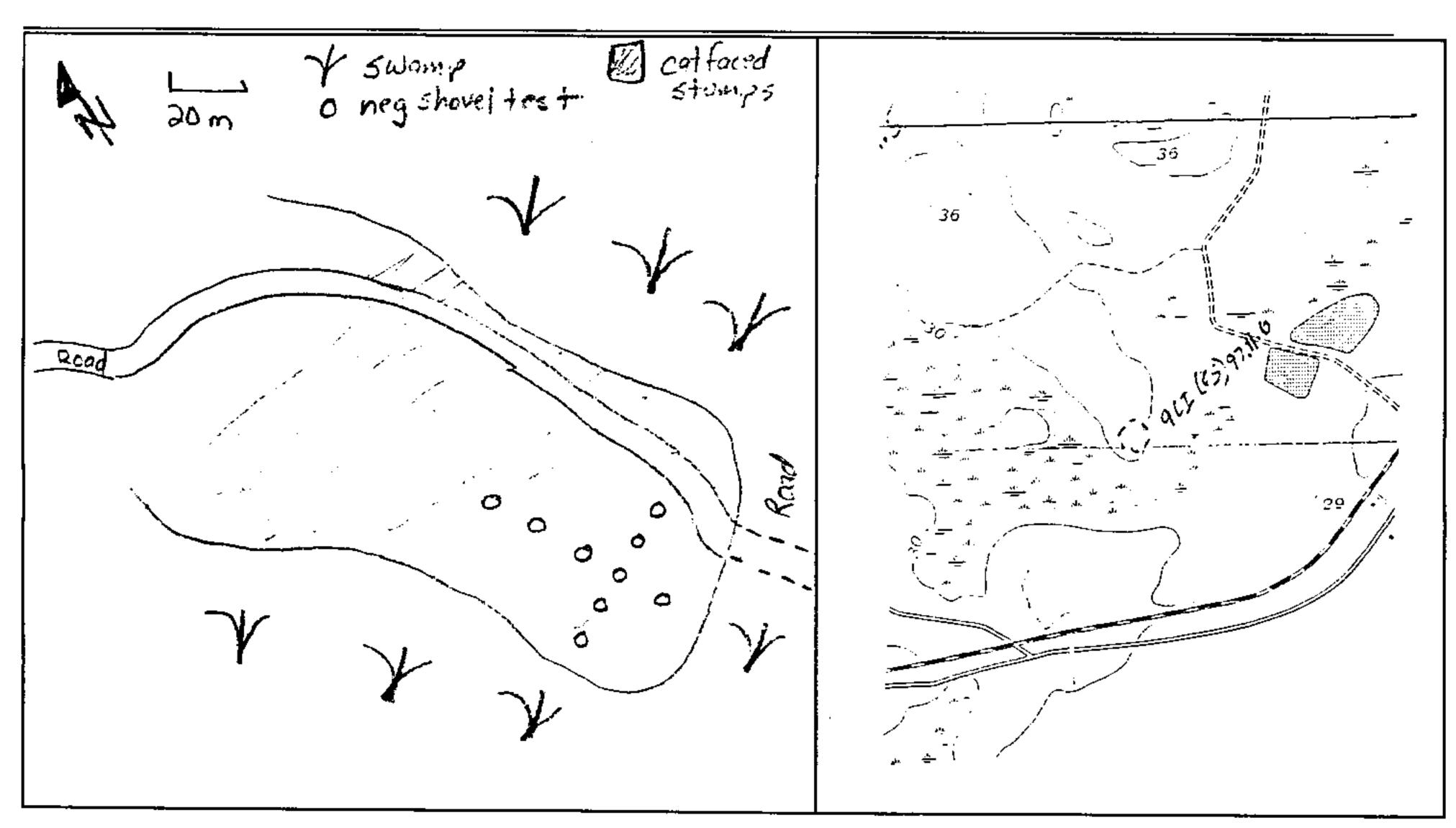
4

P*

Official Site Number: 91505

ufficial State
Site No. 9 L 1505

Institutional Site Number <u>9LI(FS)97.11.6</u> Site Name: County: Liberty Map Name: Trinity **USGS** OR USNOAA UTM Zone: 17 UTM East: 450450 UTM North: 3534020 Owner: U.S. Army Address: Fort Stewart Site Length: 100 meters Width: 100 meters Elevation: +-___ +10 meters Orientation: 1. N-S 2. E-W 3. NE-SW 4. NW-SE 5. Round 6. Unknown Kind of Investigation: 1. Survey 2. Testing 3. Excavation 4. Documentary 5. Hearsay 6. Unknown 7. Amateur Standing Architecture: 1. Present 2. Absent Site Nature: 1. Plowzone 2. Subsurface 3. Both 4. Only Surface Known 5. Unknown 6. Underwater Midden: 1. Present 2. Absent 3. Unknown Features: 1. Present 2. Absent 3. Unknown Percent Disturbance: 1. None 2. Greater than 50 3. Less than 50 4. Unknown Type of Site(Mill, Mound, Quarry, Lithic Scatter, etc.): pine tar harvesting area Topography (Ridge, Terrace, etc.): island in swamp Current Vegetation (Woods, Pasture, etc.): hardwood forest (most pines have been removed) Additional Information: Site is denoted by cat face pine stumps



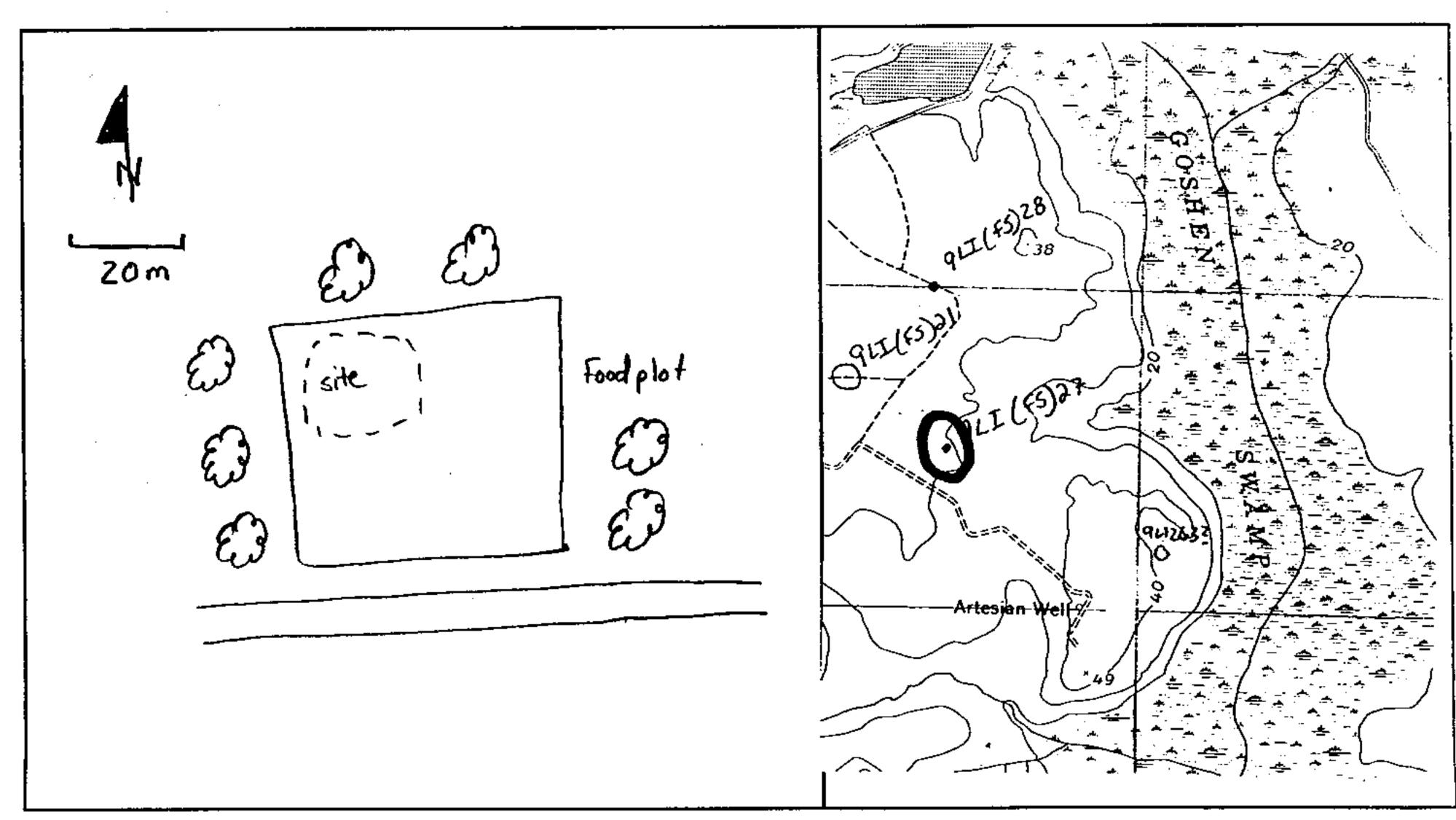
SKETCH MAP (Include sites, roads, streams, landmarks)

OFFICIAL MAP
(Xerox of proper map)

State Site Number:_	9 Li 505	Institutional Site Num	ıber: <u>9LI(FS)97</u>	<u>.11.6</u>
Public Status: 1. National Historic		_andmark	2. National Natural Landmark	
	3. Georgia Register	4. Georgia Historic Trust	5. HABS	6. HAER
National Register St	anding: 1. Det	ermined Eligible	2. Recommende	ed Ineligible
3. Rec	ommended Eligible	4. Nominated 5. Listed	6. Unknown	7. Removed
National Register Le	evel of Significance:	1. Local	2. State	3. National
Preservation State (State 4. Submerged 9. Graded	Select up to Two): 5. Lake Flooded 10. Razed	 Undisturbed Vandalized 7. Destroyed 	2. Cultivated 8. Redeposited	3. Eroded
Preservation Prospe	cts: 1. Safe	2. Endangered by: military ac	tivities 3. Unkn	own
	RECO	ORD OF INVESTIGATIONS	S	
Supervisor: <u>David N</u> Report Title: <u>B1 I</u>		tion: Bregman and Company	Date:	1/12/97
Other Reports:			<u> </u>	<u> </u>
Artifacts Collected:_	tin stri	ps and nails (noted but not coll	ected), melted g	lass
Location of Collection	ns: PWBC, Environr	nental		
Location of Field No		nental		
Private Collections:_	None, Known	-···· ·	_	
		··· · · · · · · · · · · · · · · · · ·		Name:
	Address:			
Cultural Periods: H		CULTURAL AFFINITY		
				Dhoses lete
19th/early 20th century	· · · · · · · · · · · · · · · · · · ·	· · · · · · · · · · · · · · · · · · ·		Phases:_late
· · · · · · · · · · · · · · · · · · ·	FORM PI	REPARATION AND REVIS		_
Date		Name	Institutional	Affiliation
1/12/98	David N	1cKivergan	Bregman and	Co.
····				

1990 Official Site Number: 91333

Institutional Site Number: 9LI(FS)27 Site Name: Aqueduct
County: Liberty Map Name: Trinity USGS OR USNOAA
UTM Zone: 17 UTM East: 474410 447441 UTM North: 3529600
Owner: U.S. ArmyAddress: Fort Stewart
Site Length: 20 meters Width: 20 meters Elevation: +- +13 meters
Orientation: 1. N-S 2. E-W 3. NE-SW 4. NW-SE 5. Round <u>6. Unknown</u>
Kind of Investigation: 1. Survey 2. Testing 3. Excavation 4. Documentary
5. Hearsay 6. Unknown 7. Amateur
Standing Architecture: 1. Present 2. Absent
Site Nature: 1. Plowzone 2. Subsurface 3. Both 4. Only Surface Known
5. Unknown 6. Underwater
Midden: 1. Present 2. Absent 3. Unknown Features: 1. Present 2. Absent 3. Unknown
Percent Disturbance: 1. None 2. Greater than 50 3. Less than 50 4. Unknown
Type of Site(Mill, Mound, Quarry, Lithic Scatter, etc.): turpentine harvest area
Topography (Ridge, Terrace, etc.): flood plain
Current Vegetation (Woods, Pasture, etc.): Wildlife food plot
<u> </u>
Additional Information:



SKETCH MAP (Include sites, roads, streams, landmarks)

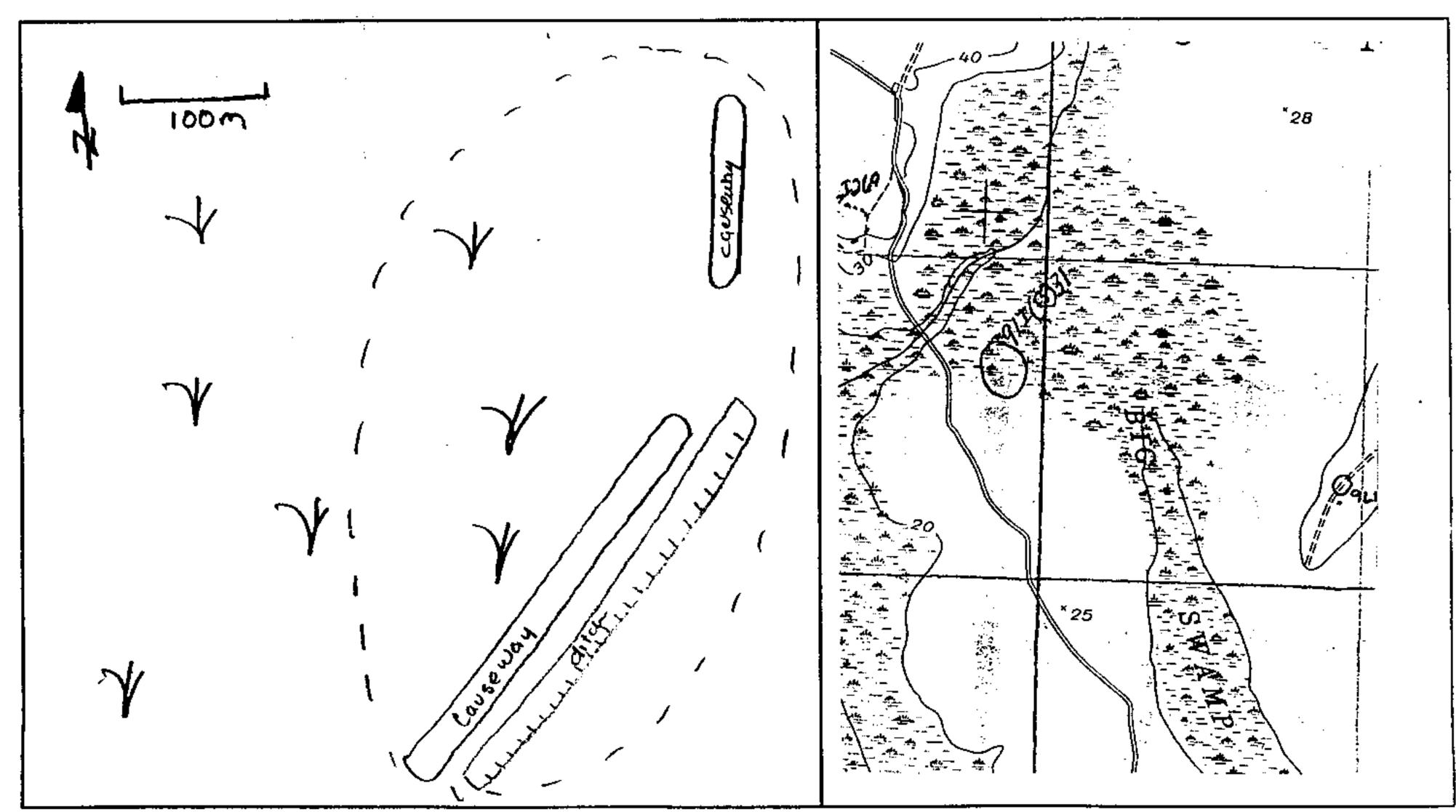
OFFICIAL MAP (Xerox of proper map)

State Site Number: 91333 Institu	tional Site Number: 9LI(FS)	27
Public Status: 1. National Historic Lands 3. Georgia Registe	mark 2. Na er 4. Georgia Historic Trust	tional Natural Landmark 5. HABS 6. HAER
National Register Standing: 1. Determine 3. Recommended Eligible	ned Eligible <u>2. Re</u> 4. Nominated 5. Listed	commended Ineligible 6. Unknown 7. Removed
National Register Level of Significance:	1. Local	2. State 3. National
Preservation State (Select up to Two): 4. Submerged 5. Lake Flooded 9. Graded 10. Razed	 Undisturbed Vandalized 7. Destroyed 	2. Cultivated8. Redeposited
Preservation Prospects: 1. Saie	2. Endangered by: military	activities 3 Unknown
RECO	RD OF INVESTIGATIONS	
Supervisor: <u>Dave McKivergan</u> Affili Report Title:	iation: Southern Research/Fort	Stewart Date: 16 FEB 95
Other Reports:		
Artifacts Collected: 10 Herty Cup frag	gments	
Location of Collections: CRM Of Location of Field Notes: CRM Office Private Collections: none	fice, Environmental Division, I	
Name:Address	•	
	ULTURAL AFFINITY	
Phases: early 20th century		
FORM PR	REPARATION AND REVISIO	N
Date	Name	Institutional Affiliation
17 Feb 1995 Dave	McKivergan	Southern Research

1990

Official Site Number: 911332

nstitutional Site Number: 9LI(FS)31 Site Name:Site Name:
County: Liberty Map Name: Trinity USGS OR USNOAA
TM Zone: 17 UTM East: 448880 UTM North: 3530660
Owner: U.S. Army Address: Fort Stewart
ite Length: 500 meters Width: 500 meters Elevation: + - +1 meters
Orientation: 1. N-S 2. E-W 3. NE-SW 4. NW-SE <u>5. Round</u> 6. Unknown
Kind of Investigation: 1. Survey 2. Testing 3. Excavation 4. Documentary
5. Hearsay 6. Unknown 7. Amateur
tanding Architecture: 1. Present <u>2. Absent</u>
ite Nature: 1. Plowzone 2. Subsurface 3. Both 4. Only Surface Known
5. Unknown 6. Underwater
Midden: 1. Present 2. Absent <u>3. Unknown</u> Features: 1. Present 2. Absent <u>3. Unknown</u>
Percent Disturbance: 1. None 2. Greater than 50 3. Less than 50 4. Unknown
Type of Site(Mill, Mound, Quarry, Lithic Scatter, etc.): Pine sap (for turpentine) harvest area
· · · · · · · · · · · · · · · · · · ·
Topography (Ridge, Terrace, etc.): very low island in swamp
Current Vegetation (Woods, Pasture, etc.): Mixed pines and hardwoods
Additional Information: Very wet, elevation low and soils poorly drained

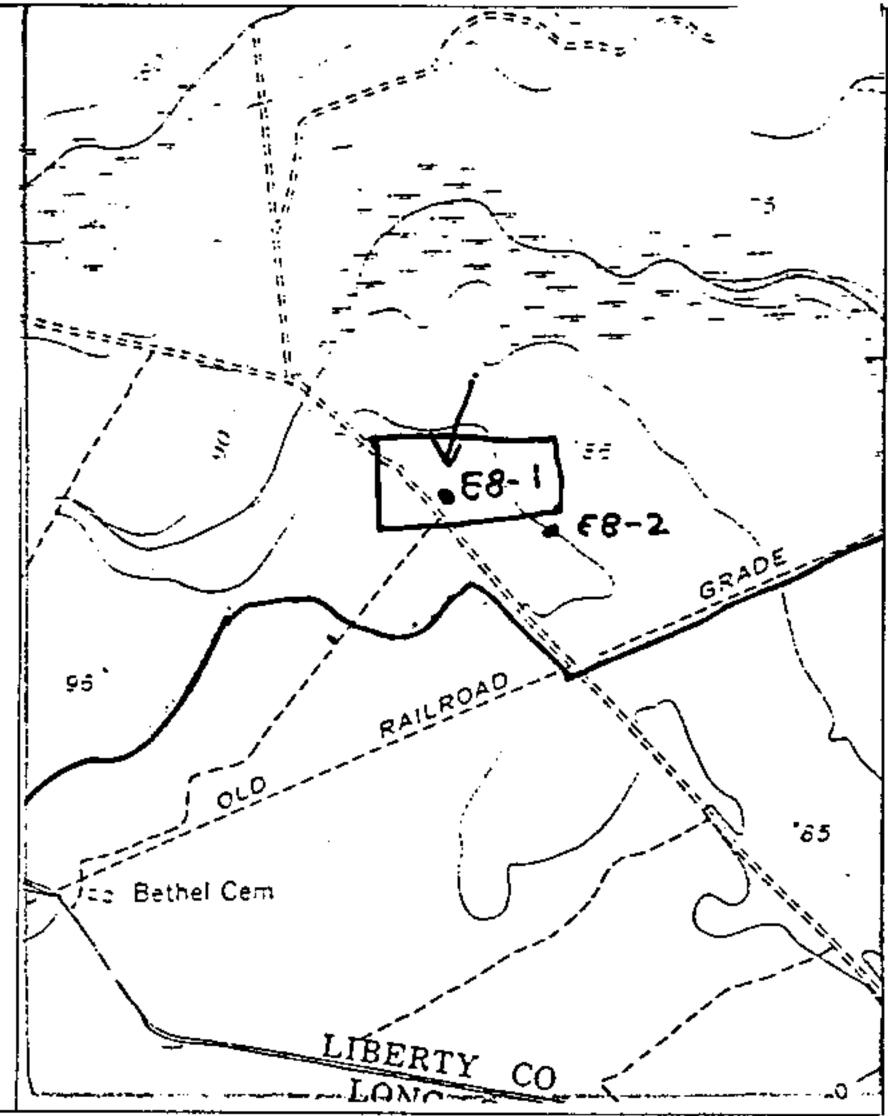


SKETCH MAP (Include sites, roads, streams, landmarks)

OFFICIAL MAP (Xerox of proper map)

State Site Number:	911332	Institutional Site Number:	9LI(FS)31
Public Status:	 National Historic Georgia Register 	Landmark 4. Georgia Historic Trust	2. National Natural Landmark5. HABS6. HAER
National Register St 3. Rec	tanding: 1. Det commended Eligible	termined Eligible 4. Nominated 5. Listed	2. Recommended Ineligible6. Unknown 7. Removed
National Register Le	evel of Significance:	1. Local	2. State 3. National
Preservation State (4. Submerged 9. Graded	5. Lake Flooded	1. Undisturbed 6. Vandalized 7. Destroyed	2. Cultivated3. Eroded8. Redeposited
Preservation Prospe	ects: 1. Safe	2. Endangered by: military ac	tivities 3. Unknown
	RECOR	D OF INVESTIGATIONS	
- · · ·	cKivergan Affiliat	ion: Southern Research/Fort S	tewart Date: 21 Mar 95
Other Reports:			· · · · · · · · · · · · · · · · · · ·
Artifacts Collected:	None, causeway	segments and scarred pine stu	mps were noted.
	otes: <u>CRM Office, E</u>	Environmental Division, DPW,	Fort Stewart
Name:	A	ddress:	
Cultural Periods:		LTURAL AFFINITY	
Phases:Late 19th	century/early 20th cen	ntury	
	FORM PRE	PARATION AND REVISIO	N
Date		Name	Institutional Affiliation
22 Mar 95	Dave N	/IcKivergan	Southern Research
		<u> </u>	

		1990		uiticial State
O -	Official Site Nu		EN1211	Site No. 9LT322
Institutional Site Number:	2008 - 1	Site Name:		
County: Liberty	Map Name	Glennville	NE	<u>USGS</u> or USNOAA
UTM Zone: 17 UTM I	East: 427695		UTM North: 3539	195
Owner: United States Army	Ad	dress:		·
Site Length: 200 meters	Width: 30	me	ters Elevation: +	- 24 meters
Orientation: 1. N-S 2. E-V	$W = 3. \overline{NE-SW}$	<u>4. NW-S</u>	E 5. Round	6. Unknown
Kind of Investigation: 1. Surve	y 2. Testii	ng 3.	Excavation	4. Documentary
5. Hears	ay 6. Unkn	own 7.	Amateur	
Standing Architecture: 1. Prese	nt <u>2. Al</u>	osent		
Site Nature: 1. Plowzone 2.	Subsurface	3. Both	4. Only Surface	<u>Known</u>
5. Unknown 6.	Underwater			
Midden: 1. Present 2. Absen	t 3. Unknov	wn Feat	ires: 1. Present	2. Absent 3. Unknown
Percent Disturbance: 1. None	2. Greater th	<u>1an 50%</u>	3. Less than 509	4. Unknown
Type of Site (Mound, Mill, Qua	rry, Lithic Scat	ter, etc.): His	storic with well	
Topography (Ridge, Terrace, et	c.): Level, near	road		
Current Vegetation (Woods, Pa	sture, etc.): Pine	e, hardwood	3	
Additional Information:				
				
			· · · · · · · · · · · · · · · · · · ·	
				——————————————————————————————————————
		Į		
		Ŀ		-5



And the same of th

OFFICIAL MAP (Xerox of proper map)

State Site Number: 4474 94732 Institutional Site Number:	2008 - 1
Public Status: 1. National Historic Landmark 2. National Natural Landmark 3. Georgia Register 4. Georgia Historic Trust 5. HABS 6. HAB	ΞR
National Register Standing: 1. Determined Eligible 3. Recommend Eligible 4. Nominated 5. Listed 6. Unknown	7. Removed
National Register Level of Significance: 1. Local 2. State 3. National	
Preservation State (select up to two): 1. Undisturbed 2. Cultivated 3. Erode 4. Submerged 5. Lake Flooded 6. Vandalized 7. Destroyed 9. Graded 10. Razed	ed 8. Redeposited
Preservation Prospects: 1. Safe 2. Endangered by: military activity	
Georgia Archaeological 3. Unknown Site File Google	
RECORD OF INVESTIGATIONS Supervisor: Christopher T. Espenshade Affiliation: TRC Garrow Associates, Inc.	Date: 10/29/97
Report Title: A Good Look At Fort Stewart: Archaeological Survey of 18,352 Acres, Fort S	. <u> </u>
Georgia.	·
Other Reports:	
Artifacts Collected: See attached catalog	
Location of Collections: TRC Garrow Associates, Inc., 3772 Pleasantdale Rd., Ste. 200, A Location of Field Notes: TRC Garrow Associates, Inc., 3772 Pleasantdale Rd., Ste. 200, Private Collections: Unknown	
Name: Address:	
CULTURAL AFFINITY Cultural Periods: Late 19th-early 20th centuries	<u>-</u>
Phases:	· · · · · · · · · · · · · · · · · · ·
	<u></u>
Date Name 10/29/97 Ready K. Garrow TRC Garrow Associates, Inc.	ation

1990 Official Site Number: 94322

Institutional Site Number 9LI(FS)41 Site	Name:
County: Liberty Map Name: Glennville	NE USGS OR USNOAA
UTM Zone: 17	UTM North: 3539100
Owner: U.S. Army Address: Fort Stewart	
Site Length: 20 meters Width: 20 meters	
Orientation: 1. N-S 2. E-W 3. NE-SW 4. NV	
Kind of Investigation: 1. Survey 2. Testing 3. Excav	ation 4. Documentary
5. Hearsay 6. Unknown 7. Amateur	
Standing Architecture: 1. Present 2. Absent	
	I. Only Surface Known
5. Unknown 6. Underwater	
Midden: 1. Present 2. Absent 3. Unknown Features: 1. 1	Present 2. Absent 3. <u>Unknown</u>
Percent Disturbance: 1. None 2. Greater than 50 3. Less th	
Type of Site(Mill, Mound, Quarry, Lithic Scatter, etc.): hou	use site
Tonognophy (Didge Tempers etc.)	
Topography (Ridge, Terrace, etc.): terrace	
Current Vagatation (Waada Dagtura etc.). mirrad hard-	
Current Vegetation (Woods, Pasture, etc.): mixed hardwo	ods, live oaks
Additional Information: Brick cubble	
Additional information. Driggs 70006	······································
M	
$\frac{9A}{200}$	
	OLE (ES) BC
1 (X) (3) (3) (X)	GRADE
51 C V V	
	RAILROAD - ALT (55)42
x*	OLD .
	Buttiel Com
\\\\\\\\\\\\\\\\\\\\\\\\\\\\\\\\\\\\\\	Bettier Child
old railroad bed	LIREDO
\\ \frac{30}{\}	LONG CO
	· · · · · · · · · · · · · · · · · · ·

SKETCH MAP (Include sites, roads, streams, landmarks)

OFFICIAL MAP (Xerox of proper map)

National Register Stand 3. Recom National Register Leve Preservation State (Seld 4. Submerged 5. 9. Graded Preservation Prospects Supervisor: Dave McK Report Title: Other Reports: Artifacts Collected: no	National Historic I Georgia Register ding: 1. Detended Eligible I of Significance: ect up to Two): Lake Flooded 10. Razed : 1. Safe RECORI iverganAffiliat	4. Georgia Historic Trust termined Eligible 4. Nominated 5. Listed 1. Local 1. Undisturbed 6. Vandalized 7. Destroyed 2. Endangered by: military action: Bregman and Co./Fort Steel	ctivities 3. Unknown ewart Date: 7 June 95
National Register Stand 3. Recom National Register Leve Preservation State (Self 4: Submerged 5. 9. Graded Preservation Prospects Supervisor: Dave McK Report Title: Other Reports: Artifacts Collected: not	ding: 1. Determined Eligible l of Significance: ect up to Two): Lake Flooded 10. Razed : 1. Safe RECORT iverganAffiliat	termined Eligible 4. Nominated 5. Listed 1. Local 1. Undisturbed 6. Vandalized 7. Destroyed 2. Endangered by: military action: Bregman and Co./Fort Steel	2. Recommended Ineligible 6. Unknown 7. Removed 2. State 3. National 2. Cultivated 3. Eroded 8. Redeposited ctivities 3. Unknown ewart Date: 7 June 95
National Register Leve Preservation State (Self 4: Submerged 5: 9: Graded Preservation Prospects Supervisor: Dave McK Report Title: Other Reports: Artifacts Collected: no	mended Eligible I of Significance: ect up to Two): Lake Flooded 10. Razed : 1. Safe RECORI ivergan Affiliat	4. Nominated 5. Listed 1. Local 1. Undisturbed 6. Vandalized 7. Destroyed 2. Endangered by: military action: Bregman and Co./Fort Steel	 6. Unknown 7. Removed 2. State 3. National 2. Cultivated 8. Redeposited 3. Eroded ctivities 3. Unknown
National Register Leve Preservation State (Self 4: Submerged 5: 9: Graded Preservation Prospects Supervisor: Dave McK Report Title: Other Reports: Artifacts Collected: no	mended Eligible I of Significance: ect up to Two): Lake Flooded 10. Razed : 1. Safe RECOR iverganAffiliat	1. Local 1. Undisturbed 6. Vandalized 7. Destroyed 2. Endangered by: military action: Bregman and Co./Fort Steel	2. State 3. National 2. Cultivated 3. Eroded 8. Redeposited ctivities 3. Unknown ewart Date: 7 June 95
Preservation State (Sel- 4. Submerged 5. 9. Graded Preservation Prospects Supervisor: Dave McK Report Title: Other Reports: Artifacts Collected: no	ect up to Two): Lake Flooded 10. Razed : 1. Safe RECORI	1. Undisturbed 6. Vandalized 7. Destroyed 2. Endangered by: military as D OF INVESTIGATIONS ion: Bregman and Co./Fort Ste	2. Cultivated 3. Eroded 8. Redeposited ctivities 3. Unknown ewart Date: 7 June 95
4. Submerged 5. 9. Graded Preservation Prospects Supervisor: Dave McK Report Title: Other Reports: Artifacts Collected: no	Lake Flooded 10. Razed 1. Safe RECOR ivergan Affiliat	6. Vandalized 7. Destroyed 2. Endangered by: military action D OF INVESTIGATIONS ion: Bregman and Co./Fort Ste	8. Redeposited ctivities 3. Unknown ewart Date: 7 June 95
Supervisor: <u>Dave McK</u> Report Title: Other Reports: Artifacts Collected: no	RECOR ivergan Affiliat	D OF INVESTIGATIONS ion: Bregman and Co./Fort Ste	ewart_Date: 7 June 95
Report Title:Other Reports: Artifacts Collected:_no	ivergan Affiliat	ion: Bregman and Co./Fort Ste	
Report Title:Other Reports: Artifacts Collected:_no			
Artifacts Collected: no		<u> </u>	
	ne	<u> </u>	
Leastion of Collection		<u> </u>	
Location of Field Notes	s: <u>CRM Office, I</u>	fice, Environmental Division, Environmental Division, DPW.	Fort Stewart
Name:	Ad	dress:	
	CU	LTURAL AFFINITY	
Cultural Periods: his	toric		
Phases: late 19th/ea	rly 20th centuries		
	FORM PRE	PARATION AND REVISIO	N
Date		Name	Institutional Affiliation
9 June 95	Dave N	McKivergan	Bregman and Co. Inc.

•

X

Official Site Number: 94117

Official State Site No. 94161

Institutional Site Number: B9.4 Locus 5 Site Name:

County: Liberty Map Name: Taylors Creek, GA USGS or USNOAA

UTM Zone: 17 UTM East: 439202 UTM North: 3535391

Owner: US Army Address:

Site Length: 260 meters Width: 170 meters Elevation: + - 22.2 meters Orientation: 1 N-S 2. E-W 3. NE-SW 4. NW-SE 5. Round 6. Unknown Kind of Investigation: 1. Survey 2. Testing 3. Excavation 4. Documentary

5. Hearsay 6. Unknown 7. Amateur

Standing Architecture: 1. Present 2. Absent

Site Nature: 1. Plowzone 2. Subsurface 3. Both 4. Only Surface Known

5. Unknown 6. Underwater

Midden: 1. Present 2. Absent 3. Unknown Features: 1. Present 2. Absent 3. Unknown Percent Disturbance: 1. None 2. Greater than 50 3. Less than 50 4. Unknown

Type of Site: Historic turpentine camp with distillery

Topography (Ridge, Terrace, etc.): Terrace

Current Vegetation: Pine Forest with scattered Hardwoods

Additional Information: The northern half of the site was subjected to bulldozing probably in the 1940s. It appears that the bulldozer just knocked down the structures and did not clear the area. As such, a concentration of material in one push pile appears to be the remains of the distillery. Other parts of the site appear to have concentrations of domestic material and may represent the living quarters. A representative sample of surface material was collected. Some surface finds are identified on the map. Items such as car

parts, a sewing machine stand, and a gate post were left. O Locus 3

SKETCH MAP

(Include sites, roads, streams, landmarks) (Xerox of proper map)

OFFICIAL MAP

State Site Number: 9Lile 7 Institutional Site Number: B9.4 Locus 5 Public Status: 1. National Historic Landmark 2. National Natural Landmark 3. Georgia Register 4. Georgia Historic Trust 5. HABS 6. HAER National Register Standing: 1. Determined Eligible 2. Recommended Ineligible 3. Recommended Eligible 4. Nominated 5. Listed 6. Unknown 7. Removed National Register Level of Significance: 1. Local 2. State 3. National Preservation State (Select up to Two): 1. Undisturbed 2. Cultivated 3. Eroded 4. Submerged 5. Lake Flooded 6. Vandalized 7. Destroyed 8. Redeposited 9. Graded 10. Razed Preservation Prospects: 1. Safe 2. Endangered by: Future military activity, and logging 3. Unknown RECORD OF INVESTIGATIONS Supervisor: Jim Ambrosino Affiliation: PCI Date: 7-15-99 Report A Phase I Archaeological Survey of 9732.6 Acres at Fort Stewart Military Reservation, Georgia Other Reports: Artifacts Collected: brick, nails, historic ceramics, stoneware, glass, 1924 GA liscence plate, spoon, condiment bottle, brass door latch, mason jars Georgia Archaeological Location of Collections: Fort Stewart, GA Site File Location of Field Notes: Fort Stewart, GA 5209 Report No ._ Private Collections: Address: Name: CULTURAL AFFINITY Cultural Periods: Historic Phases: 1920s

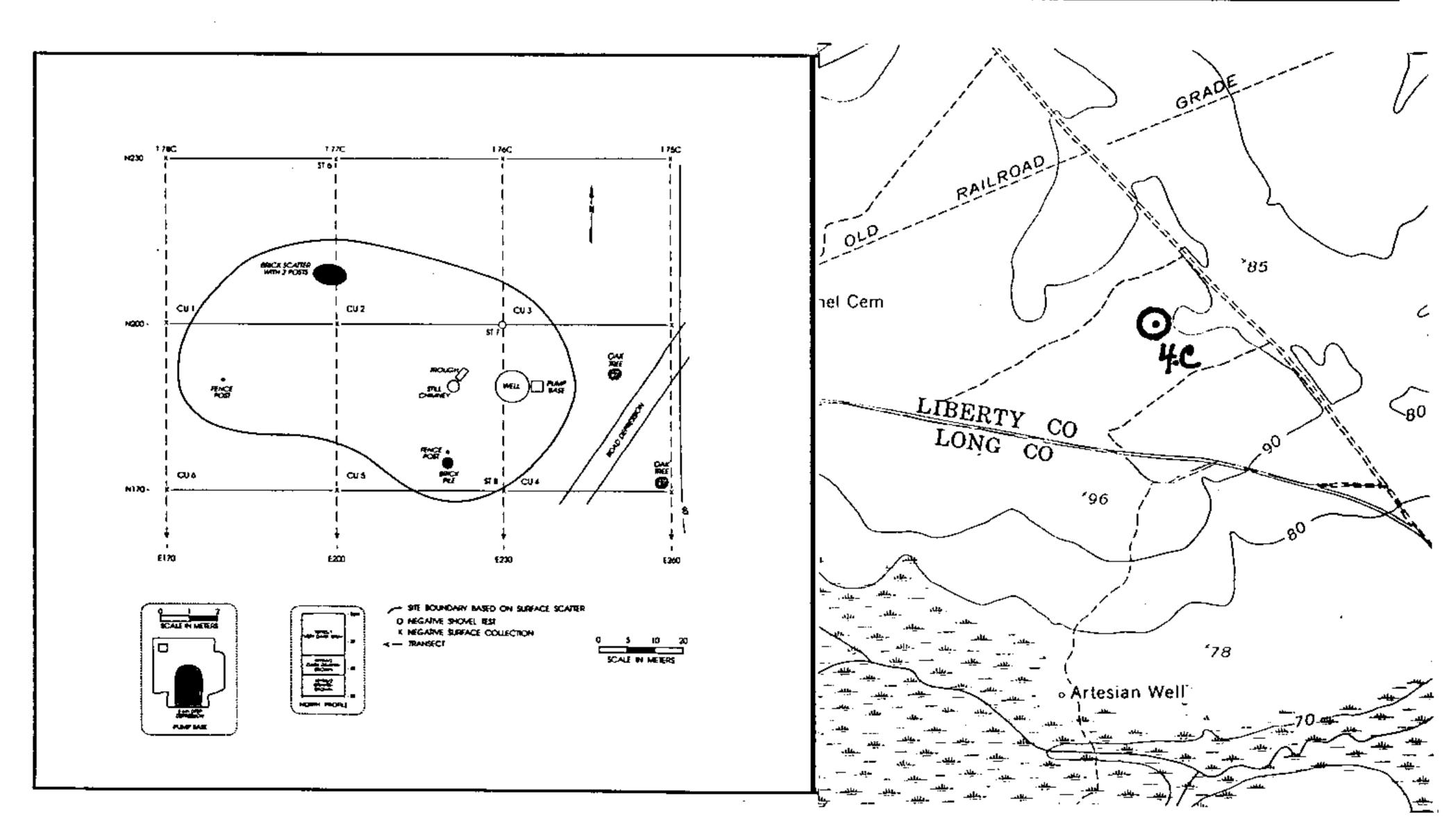
FORM PREPARATION AND REVISION

Institutional Affiliation Name Date Panamerican Consultants, Inc. 4-10-99 Jim Ambrosino

Official Site Number: 9L1395

Official State
Site No. 947 395

Institutional Site Number: 4-6	CSite Name:	
County:LibertyMap N	ame:Glennville NE	USGS or USNOAA
UTM Zone: 17 UTM East: 4282	280UTM	North: 3538200
Owner: US Government	Address:Fort Stewart	, Georgia
Site Length: 1 meters Wie	dth:1meters Elevati	ons: + - 28 meters
Orientation: 1. N-S 2. E-W	3. NE-SW 4. NW-SI	5. Round 6. Unknown
Kind of Investigation: 1. Surve	ey 2 Testing 3. Excava	tions 4. Documentary
5. Hears	say 6. Unknown 7. Amate	ur
Standing Architecture: 1. Prese	nt 2. Absent	
Site Nature: 1. Plowzone 2	2. Subsurface 3. Both	4. Only Surface Known
5	Unknown 6. Under	water
Midden: 1. Present 2. Absent 3	. Unknown Features: 1. Pre	sent 2. Absent 3. Unknown
Percent Disturbance: 1. None	2. Greater than 50 3.	Less than 50 4. Unknown
Type of Site (Mill, Mound, Quarry,	Lithic Scatter, etc.): Histori	<u>c turpentine still</u>
Topography (Ridge, Terrace, etc.)_	Terrace	
		· · · · · · · · · · · · · · · · · · ·
Current Vegetation (Woods, Pasture	e, etc.): <u>Farm Pine and Ha</u> r	rdwood
		
Additional Information:	······································	



State Site Number:9LI395	Institutional Site Number:4-C_
Public Status: 1. National Historic Landma 3. Georgia Register 4	ark 2. National Natural Landmark . Georgia Historic Trust 5. HABS 6. HA
National Register Standing: 1. Determined 3. Recommended Eligible 4. Nomi	Eligible 2. Recommended Ineligible nated 5. Listed 6. Unknown 7. Removed
National Register Level of Significance: 1	. Local 2. State 3. National
Preservation State (Select up to Two): 1. U 4. Submerged 5. Lake Flooded 6.	Undisturbed 2. Cultivated 3. Eroded Vandalized 7. Destroyed 8. Redeposite
Preservation Prospects: 1. Safe 2. Endar Georgia Archaeological 3. Unknown Site File Report No. 1830	
RECORD OF Supervisor: William B. Barr Affiliation	INVESTIGATIONS on: Chicora Foundation Date: 4/10/9
Report Title: <u>Fort Stewart 3: An Archaeol</u> Survey Tracts "A" through "L," Liberty, I	ogical Survey of 3,115 Ha Encompassing
Survey Tracts A through L, Discrett	TOTAL TELEVISION OF THE PARTY O
Other Reports: None Artifacts Collected: Processed Resin	
	ranch, ENRD, DPW, Fort Stewart Branch, ENRD, DPW, Fort Stewart
Artifacts Collected: Processed Resin Location of Collections: Environmental B Location of Field Notes: Environmental E Private Collections:	Branch, ENRD, DPW, Fort Stewart
Artifacts Collected: Processed Resin Location of Collections: Environmental B Location of Field Notes: Environmental E Private Collections: Addres	s:
Artifacts Collected: Processed Resin Location of Collections: Environmental B Location of Field Notes: Environmental E Private Collections: Addres	Branch, ENRD, DPW, Fort Stewart
Artifacts Collected: Processed Resin Location of Collections: Environmental B Location of Field Notes: Environmental E Private Collections: Address Name: Address	s:
Artifacts Collected: Processed Resin Location of Collections: Environmental B Location of Field Notes: Environmental E Private Collections: Name: Address CULTU Cultural Periods: Unknown FORM PREPER	s:
Artifacts Collected: Processed Resin Location of Collections: Environmental B Location of Field Notes: Environmental E Private Collections: Name: Address CULTU Cultural Periods: Unknown Phases:	s:

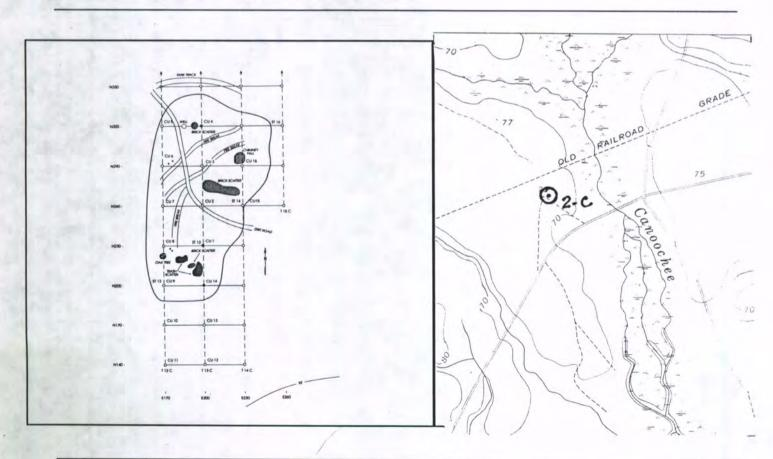
•

•

Official Site Number: 9LI393

Official State
Site No. 9 LI 393

Institutional Site Number: 2-C Site Name:
Institutional Site Number: 2-C Site Name: USGS or USNOAA County: Liberty Map Name: Taylors Creek USGS or USNOAA
UTM Zone: 17 UTM East: 430140 UTM North: 3539480
Owner: US GovernmentAddress: Fort Stewart, Georgia
Site Length: 1 meters Width: 1 meters Elevations: + - 23 meters
Orientation: 1. N-S 2. E-W 3. NE-SW 4. NW-SE 5. Round 6. Unknown
Kind of Investigation: 1. Survey 2 Testing 3. Excavations 4. Documentary
5. Hearsay 6. Unknown 7. Amateur
Standing Architecture: 1. Present 2. Absent
Site Nature: 1. Plowzone 2. Subsurface 3. Both 4. Only Surface Known
5. Unknown 6. Underwater
Midden: 1. Present 2. Absent 3. Unknown Features: 1. Present 2. Absent 3. Unknown
Percent Disturbance: 1. None 2. Greater than 50 3. Less than 50 4. Unknown
Type of Site (Mill, Mound, Quarry, Lithic Scatter, etc.): Historic turpentine still
Site File
Topography (Ridge, Terrace, etc.) Terrace
Current Vegetation (Woods, Pasture, etc.): Farm Pine and Hardwood
Additional Information:



	nber:9LI393	***	stitutional Site Nu	imber:_2-C_
ublic Status:	 National Historic Land Georgia Register 	ark 2. Natio 4. Georgia His	nal Natural Landr toric Trust 5. HA	nark ABS 6. HA
National Regi 3. Reco	ster Standing: 1. Determine ommended Eligible 4. Nom	d Eligible 2 inated 5. Lis	Recommended I sted 6. Unknown	neligible 7. Removed
National Regi	ster Level of Significance:	1. Local 2	. State 3. Na	tional
Preservation S 4. Submer	State (Select up to Two): 1. rged 5. Lake Flooded 6.	Undisturbed Vandalized	2. Cultivated7. Destroyed	3. Eroded 8. Redeposi
Preservation !	Prospects: 1. Safe 2. Enda	angered by:N	Military impacts	
Georgia Arch	aeological 3. Unknown		Georgia Arch	A CONTRACTOR OF THE PARTY OF TH
Report No. 15	RECORD O	E INVESTICA	Site File Report No. TIONS Foundation	5220
Supervisor: \	William B. Barr Affiliat Fort Stewart 3: An Archaeol	ACART CHARLET	AND DESCRIPTION OF THE PARTY OF	
Location of C	Collections: Environmental Field Notes: Environmental ections:	Branch, ENRI	D, DPW, Fort Stew	vart vart
Location of C	Collections: Environmental Field Notes: Environmental ections:	Branch, ENRI Branch, ENRI	D, DPW, Fort Stew D, DPW, Fort Stew	vart
Location of C	Collections: Environmental Field Notes: Environmental ections:	Branch, ENRI	D, DPW, Fort Stew D, DPW, Fort Stew	vart
Location of C Location of I Private Colle Name:	Collections: Environmental Field Notes: Environmental ections:	Branch, ENRI Branch, ENRI	D, DPW, Fort Stew D, DPW, Fort Stew	vart
Location of C Location of I Private Colle Name:	Collections: Environmental Field Notes: Environmental ections: Addre	Branch, ENRI Branch, ENRI	D, DPW, Fort Stew D, DPW, Fort Stew	vart
Location of C Location of I Private Colle Name: Cultural Per	Collections: Environmental Field Notes: Environmental ections:	Branch, ENRI Branch, ENRI ess:	D, DPW, Fort Stew D, DPW, Fort Stev	vart
Location of C Location of I Private Colle Name: Cultural Per	Collections: Environmental Field Notes: Environmental ections: Addre	Branch, ENRI Branch, ENRI ess:	D, DPW, Fort Stew D, DPW, Fort Stev	vart

* 197 %