VALCOUR BAY RESEARCH PROJECT:

1999-2002 Results from the Archaeological Investigation of a Revolutionary War Battlefield in Lake Champlain, Clinton County, New York

PREPARED FOR:

American Battlefield Protection Program Heritage Preservation Services National Park Service 1849 C Street NW (NC330) Washington, DC 20240 Naval Historical Center 805 Kidder Breese Street SE Washington Navy Yard, DC 20374

New York State Museum 3097 Cultural Education Center Albany, NY 12230

PREPARED BY:



4472 Basin Harbor Road, Vergennes, VT 05491 802-475-2022 • www.lcmm.org • info@lcmm.org

BY:

Arthur B. Cohn Adam I. Kane Christopher R. Sabick Edwin R. Scollon

JUNE 2003

Cover Image courtesy of the National Archives of Canada



ABSTRACT

This report presents the results from the 1999 through 2002 field seasons of the Valcour Bay Research Project (VBRP): a Phase I underwater archaeological investigation of the submerged battlefield at Valcour Bay, in Lake Champlain. Valcour Bay is located in Clinton County, New York, between the town of Peru and Valcour Island.

On October 11, 1776, General Benedict Arnold engaged the British Navy in perhaps the most important naval contest of the American Revolution. After an intensive five-hour battle with heavy casualties on both sides, darkness finally ended the conflict. With some 60 men killed and wounded on the American side and three-quarters of their ammunition gone, Arnold and his officers executed a daring nighttime escape past a British blockade. Two days later, on October 13, the British fleet caught up with Arnold and a second running battle ensued. Outgunned and surrounded, Arnold deprived the British of battle prizes by intentionally destroying five of his own vessels in the spot known today as "Arnold's Bay" and escaped south to Fort Ticonderoga. This engagement deposited an invaluable collection of Revolutionary War materials on the bottomlands of Lake Champlain.

For more than a century, the submerged battlefield at Valcour Island has seen numerous efforts to locate and raise archaeological materials. This collecting has lead to the dispersal of a priceless archaeological collection around the region and nation. Many of these recovered artifacts are destroyed as they degrade from lack of conservation treatment and poor storage conditions.

In 1999, New York State Police diver Edwin Scollon discovered a cannon believed to be from the Battle of Valcour Island. This discovery triggered the beginning of the Valcour Bay Research Project (VBRP). The VBRP is a cooperative effort between a dedicated team of volunteer sport divers and the Lake Champlain Maritime Museum (LCMM). The VBRP is designed to systematically map the submerged Valcour Island battlefield, while providing sport divers a way to channel their interest in history and archaeology into a formally permitted project.

The artifact scatter thus far mapped is largely the result of the explosion of a cannon onboard the gunboat *New York*. At the end of the 2002 field season a total of 125,000ft² (11,613m²) of bottomlands had been surveyed, locating 52 Revolutionary War era artifacts. Twenty-two artifacts were recovered from the site in 2001, and are currently displayed in the LCMM exhibit "Valcour Bay Research Project: Rediscovering a Moment in Time."



DEDICATION

The Valcour Bay Research Project could not have succeeded without its dedicated team of volunteers. Foremost among these individuals is Edwin Scollon. In 1999 while diving in Valcour Bay, Ed found the muzzle section of a broken cannon. Realizing the significance of his discovery, he consulted with researchers at the Lake Champlain Maritime Museum and officials at the New York State Museum. The Valcour Bay Research Project came into being from In the four years since that period, Ed, the co-principal these meetings. investigator for the VBRP, has not only logged hundreds of hours of bottom time in Valcour Bay, but just as importantly has spent countless hours at his computer constructing the project's written record. He has also made great efforts to bring

the results of his work to the public through numerous presentations.

More than just the founder of the VBRP, however, Ed is a community leader. In 1988, Ed became a New York State Trooper, and shortly thereafter joined the New York State Police dive team. As a State Trooper, Ed also finds himself patrolling Lake Champlain as a member of the NYSP Troop B Boat Patrol. Under Ed's quiet leadership, the VBRP has grown and succeeded beyond anyone's expectations.

Since 1999, Ed has worked at building a solid volunteer team for the VBRP. The collective skills of this group strengthen the project immensely. The VBRP volunteers come from all walks of life and bring their unique talents to the project. These specialized skills include diving, photography, web-site design, videography, wood working, and boat handling, to name a few. The following volunteers have all contributed in their Ed Scollon addressing the crowd at the own way to the VBRP: Terry Aubin, Tim 2001 artifact raising (photograph by John Aubin, Todd Bissonette, Matt Booth, Butler). John Butler, Dan Carpenter, Greg



Durocher, Jerry Forkey, Chris Fox, Roger Harwood, Richard Heilman, Doug Jones, Tom Keefe, Phil LaMarche, Bill Leege, Sarah Lyman, Dennis O'Neil, Jim Millard, Scott Padeni, Steve Nye, Dan Rock, Desi Recicot, John Tomkins, and



Tony Tyrell.



ACKNOWLEDGEMENTS

The Valcour Bay Research Project could not have happened without the support and funding from a number of State, Federal, and Regional institutions. A project of this complexity also requires community support; the VBRP has enjoyed an outpouring of encouragement from people throughout the Champlain Valley.

Funding from the American Battlefield Protection Program (ABPP) of the National Park Service (NPS) was instrumental in implementing the 2001 field season and in writing this report. The VBRP was also supported financially by a Department of Defense Legacy Program grant administered by the Naval Historical Center (NHC). William Dudley, Robert Neyland, Barbara Voulgaris of the NHC provided invaluable assistance to this project.

Many New York State agencies and employees have provided advice, encouragement, and permits to facilitate this project. We are especially grateful for the support of the New York State Museum (NYSM), New York Office of General Services (NYOGS), New York Office of Parks, Recreation, and Historic Preservation (NYOPRHP), and New York Department of Environmental Conservation (NYDEC).

The VBRP has enjoyed the strong support of the Office's of U.S. Senator Patrick J. Leahy, Vermont, and U.S. Senator Hillary R. Clinton, New York. They have provided leadership and guidance instrumental to designing and implementing this project. Our sincere gratitude also goes out to New York State Senator Ronald B. Stafford for his long-standing support for historic preservation activities and his important support of this project.

We are grateful to the Lake Champlain Basin Program (LCBP), the Clinton County Historical Association (CCHA), and the Fort Ticonderoga Museum for their cooperation and ongoing support of this project.

Thanks to the New York State Police and the Clinton County Sheriffs Department for their ongoing support.

A dedicated team of historians engaged in new research about the Battle of Valcour Island, expanding our understanding of those events. They are Robert Maguire, Peter Barranco, Russel Bellico, George Quintal, Christopher Fox, and Art Cohn. We were particularly indebted to Dan Lacroix and Marilyn Day of the Westford (Mass.) Historical Society for their work transcribing the Jonas Holden pension documents.

The 2001 artifact recovery could not have occurred without the special support provided by the Lake Champlain Transportation Company (LCTC). LCTC



donated the vessel and personnel making the recovery possible. We are especially thankful to Ray Pecor, Trey Pecor, Henry Sorrel, Monica Lalime, Captain B.J. Bombard, Bill Dumbleton, John Paul, and Russell Fox for their generous and talented support. The crane for the cannon recovery was graciously donated and ably operated by Barrett's Tree Service and the family of Gary Barrett.

An extraordinary contribution of food for the three hundred members of the public during the cannon raising was provided in style by Breakwaters Restaurant on Burlington's Historic King Street Dock. We thank Kim and Al Gobeille and their team for helping to make the day even more memorable.

Our special thanks to the United States Coast Guard, Station Burlington. They provided invaluable assistance in the difficult recovery of the cannon and other on-water activities. Our thanks to BMCS James Steudle, BM1 Robert Wooten, MK1 Ed Anderson, BM3 Stephanie Junczak, FA Jamish Vega, and SN Denny Doyne.

Many thanks to our friends Eric Bessette and Erin Juhl at Shadow and Light Design of Burlington and Jim Millard of Historic Lakes (www.historiclakes.org) for their thoughtful work in helping to share this project with the public.

We are grateful to our Lake Champlain Maritime Museum colleagues Jane Vincent, Brenda Hughes, Laurie Eddy, Eloise Beil, Andréa Kane, Adam Kane, Pierre LaRocque, and Chris Sabick who provided support during the recovery operation. We greatly appreciate the tireless work of the Lake Champlain Maritime Museum's Conservation Laboratory personnel. Chris Sabick, Gordon Caywood, Billie-Jo Coke, Sara Brigadier, Adam Loven, and Rob Wilczynski made great efforts to preserve and document the recovered artifacts.

Our particular thanks go out to our dedicated, talented, and expanding dive team, without whom the Valcour Bay Research Project would not have succeeded. Foremost among the volunteers is co-principal investigator Edwin Scollon. His discovery of the cannon triggered the VBRP, and his dedication has inspired and brought together an extraordinary group of regional divers. Volunteer divers Terry Aubin, Tim Aubin, Todd Bissonette, Matt Booth, John Butler, Dan Carpenter, Greg Durocher, Jerry Forkey, Chris Fox, Roger Harwood, Doug Jones, Tom Keefe, Phil LaMarche, Bill Leege, Sarah Lyman, Dennis O'Neil, Jim Millard, Scott Padeni, Steve Nye, Dan Rock, Desi Recicot, John Tomkins, and Tony Tyrell have donated freely of their time, skills, and energy to the project. We cannot thank these individuals enough. A special thanks to Steve Nye and Dan Carpenter for project contributions well beyond the call of duty. Thanks also to Dr. Richard Heilman for donating the use of his boat *Great Republic* and his captain skills in 2002.



The dive team from the Lake Champlain Maritime Museum provided technical support for the VBRP. LCMM divers include Adam Kane, Pierre LaRocque, Bill Atkinson, Erick Tichonuk, Chris Sabick, Rob Wilczynski, Sara Brigadier, Sarah Lyman, and Art Cohn.

Our thanks to the New York Office of General Services and Alan Bauder and Richard Bennett for providing surveying support.

Our sincere gratitude to Dr and Mrs. David McDowell and their family and Chris Booth and family for providing our dive team with the accommodations during the field project. Special thanks to Rod and Dodie Giltz and their family for the many courtesies in support of this project and the development of the exhibit. We are indebted to Doug and Pat Jones of Champlain Dive Shop, Peru, New York, for their tireless logistical support. Thanks also to Jonathan Eddy and all the staff of Waterfront Dive Center for their support.



AUTHOR'S NOTE

This report is the first in a series of reports on the Valcour Bay Research Project. This report details the results from the 1999 through 2002 field seasons, which examined a portion of the eastern side of the American line-of-battle. Future reports in this series will provide updates on the study of the eastern side of the American line, as well as the study of the British line and the western side of the American line.

The material contained in this report is based upon work assisted by a grant from the Department of the Interior, National Park Service (No. GA-2255-01-008). Any opinions, finding, and conclusions or recommendations expressed in this material are those of the authors and do not necessarily reflect the views of the Department of the Interior.



TABLE OF CONTENTS

Author's Note	vii xi xvi xix 1
Acknowledgements	xi xvi xix 1 1
Author's Note	xi xvi xix 1 1
Table of Contents.	xi xvi xix 1 1
	xvi xix 1 1
	1 1
List of Tables	1
Chapter I: Introduction	5
Project Location and Description	
Research Design and Objectives	
Organization of the Report	<u>6</u>
Chapter II: Environmental Setting of Lake Champlain	8
Champlain Valley	8
Water Column	<u>10</u>
Bottom Composition and Morphology	<u>11</u>
Climate and Biota	12
Non-Native Aquatic Nuisance Species	<u>13</u>
Chapter III: Historical Context	<u>18</u>
Prehistory of Lake Champlain	
The Colonial Wars	21
Revolutionary War	28
1775: Rebellion Comes to the Champlain Valley	<u>28</u>
Challenge to British Rule.	<u>30</u>
Invasion of Canada	32
Retreat from Canada	<u>34</u>
The Americans: Building a Fleet from a Forest	<u>35</u>
The American Fleet	<u>37</u>
The British: Transporting Ships to an Inland Lake	<u>40</u>
The British Fleet.	<u>41</u>
Battle of Lake Champlain	
Primary Accounts	50
Battle of Valcour Island: 11 October 1776	
Splitting of a Cannon	<u>52</u>
Southward Retreat: 12 October 1776	<u>53</u>
Battle of Split Rock Mountain: 13 October 1776	
Control of the Lake	<u>55</u>
Effects of the Battle of Valcour Island	56
Chapter IV: Methodology	58
Survey Standards	<u>58</u>
Research Methodology	58
Safety Considerations.	64
Project Personnel.	<u>65</u>



Chapter V: Results of Investigations	
1999 Field Season.	
2000 Field Season.	
2001 Artifact Recovery and exhibit	
2001 Field Season	75
2002 Field Season	78
Coordinate Observations	81
Artifact Descriptions	85
Cannon Fragments	85
Artifact 99-01: Muzzle Fragment with Trunnion	85
Artifact 99-01 Summary	85
Artifact 00-04: Breech Fragment with Cascabel	87
Artifact 00-04 Summary	87
Artifact 00-05: Barrel Fragment	88
Artifact 00-05 Summary	<u></u> 88
Artifact 01-03: Barrel Fragment	<u>90</u>
Artifact 01-03 Summary	<u></u> 90
Artifact 01-04: Fragment with Vent Field	<u>90</u>
Artifact 01-04 Summary	90
Artifact 01-07: Barrel Fragment	92
Artifact 01-07 Summary	92
Cannon Assemblage Conclusion	92
Carriage Fragments	<u>93</u>
Artifact 99-08: Iron Bracket	<u></u> 93
Artifact 99-08 Summary	<u></u> 93
Artifact 99-09: Lead Bushing	94
Artifact 99-09 Summary.	94
Artifact 99-10: Wood Fragment	94
Artifact 99-10 Summary	94
Artifact 00-01: Wood and Iron Carriage Fragment	
Artifact 00-01 Summary	<u></u> 96
Artifact 01-01: Lead Bushing	98
Artifact 01-01 Summary	98
Ordnance	
Artifact 98-01: 8-Inch Shell	99
Artifact 98-01 Summary	
Artifact 99-03: 6-Pound Round Shot	99
Artifact 99-03 Summary	99
Artifact 99-12: Iron Canister or Case Shot	101
Artifact 99-12 Summary	
Artifact 00-02: 9-Pound Round Shot.	101
Artifact 00-02 Summary	
Artifact 00-07: 9-Pound Bar Shot	102
Artifact 00-07 Summary	



Artifact 00-08: Canister or Case Shot	104
Artifact 00-08 Summary	
Artifact 00-09: Grape or Canister Shot	
Artifact 00-09 Summary	104
Artifact 00-10: Canister or Case Shot	104
Artifact 00-10 Summary	104
Artifact 01-05: 6-Pound Round Shot	104
Artifact 01-05 Summary	104
Artifact 01-05 SummaryArtifact 01-06: Iron Canister or Case Shot	105
Artifact 01-06 Summary	105
Artifact 02-01: 4-Pound Round Shot	105
Artifact 02-01 Summary	105
Artifact 02-02: 6-Pound Round Shot	105
Artifact 02-02 Summary	105
Artifact 02-03: Grenade	
Artifact 02-03 Summary	106
Artifact 02-04: Grenade	106
Artifact 02-04 Summary	106
Artifact 02-06: 4-Pound Round Shot	106
Artifact 02-06 Summary	106
Artifact 02-07: Canister or Grape Shot.	106
Artifact 02-07 Summary	106
Artifact 02-08: Swivel Shot.	
Artifact 02-08 Summary	
Artifact 02-10: Canister or Grape Shot	107
Artifact 02-10 Summary	107
Artifact 02-11: Canister or Grape Shot	107
Artifact 02-11 Summary	107
Artifact 02-12: Musket Ball	107
Artifact 02-12 Summary	
Artifact 02-15: Lead Pellet	108
Artifact 02-15 Summary	108
Artifact 02-16: Canister or Grape Shot	108
Artifact 02-16 Summary	108
Artifact 02-17: Canister or Grape Shot	108
Artifact 02-17 Summary	108
Artifact 02-18: Canister or Grape Shot	108
Artifact 02-18 Summary	108
Artifact 02-19: Musket Ball	109
Artifact 02-19 Summary	
Artifact 02-20: Mortar Fragment	
Artifact 02-20 Summary	
Artifact 02-21: Musket Ball	
Artifact 02-21 Summary	



Artifact 02-22: Canister or Grape Shot	109
Artifact 02-22 Summary	109
Artifact 02-23: Lead Pellet	110
Artifact 02-23 Summary	110
Personal Armament	
Artifact 99-02: Belt Axe	
Artifact 99-02 Summary	111
Artifact 99-11: Socket Bayonet	117
Artifact 99-11 Summary	<u></u> 117
Artifact 00-06: Sword Fragment	119
Artifact 00-06 Summary	<u></u> 119
Artifact 01-02: Sword	120
Artifact 01-02 Summary	120
Vessel Equipment	122
Artifact 99-07: Grapnel Anchor	122
Artifact 99-07 Summary	122
Artifact 00-03: Iron Thimble	<u></u> 123
Artifact 00-03 Summary	123
Artifact 02-05: Nail	125
Artifact 02-05 Summary	1 <u>25</u>
Artifact 02-09: Nail	125
Artifact 02-09 Summary	
Unidentified Debris.	125
Artifact 99-04: Iron Fragment	125
Artifact 99-04 Summary	125
Artifact 99-06: Iron Fragment.	126
Artifact 99-06 Summary	126
Artifact 02-13: Unidentified Metal Fragments	
Artifact 02-13 Summary	127
Artifact 02-14: Copper Fragment.	
Artifact 02-14 Summary	
Chapter VI: Conclusions.	
Archaeological Conclusions	
Is the Cannon from New York?	
Artifact Scatter Analysis	
Cannon Explosion	
Ordnance Scatter.	135
Artifact Interpretation.	136
Artifact Analysis Conclusions	
Interpretive Signage	
Evolving Diver Ethics	
Bibliography	
Appendix 1: Glossary	152



Appendix 2: Abbreviations	1 <u>56</u>
Appendix 3: Grid Square Maps	
Appendix 4: Press Clippings	206
Press Republican 14 August 2000.	206
Press Republican 23 August 2000	208
Press Republican 28 July 2001	209
Press Republican 23 June 2001	210
Burlington Free Press 01 July 2001	213
Democrat and Chronicle 02 July 2001	214
Press Republican 08 July 2001	215
Press Republican 15 July 2001	
Press Republican September 2001	217
Press Republican 12 March 2002	218
Press Republican 11 October 2002	220
Press Republican 7 July 2002	
Appendix 5: LCMMnews Articles	
LCMMNews Spring/Summer 2000.	224
LCMMNews Fall/Winter 2001	<u>226</u>
LCMMnews Spring/Summer 2002	228
LCMMnews Fall/Winter 2002-2003	231
Appendix 6: 1999-2002 Survey Summary	
Appendix 7: Archaeological Permits	242
Appendix 8: Valcour Bay Research Project: Rediscovering a Moment in	<u>Time 244</u>
Appendix 9: Wayside Exhibits at the Peru Boat Launch	252
Chapter VII: Appendix 10: Conservation Techniques	<u>258</u>
Artifact Documentation	258
1. Iron Artifacts	258
2. Lead Artifacts	259
3. Cupreous Artifacts	259
4. Composite Artifacts	
5. Leather	<u>260</u>
Appendix 11: Jonas Holden Pension Records	262



LIST OF FIGURES

Figure 1:1. Map of the northeastern United States showing the location of the Project Area	2
Figure 1:2. Map of Lake Champlain showing the Project Area (drawn by A. Kane)	3
Figure 1:3. Chart of Lake Champlain showing Valcour Island and the Project Area (base map from Coast and Geodetic Survey 1988)	4
Figure 2:4. Lake Champlain showing the lake sections (drawn by A. Kane)	
Figure 2:5. Photograph showing zebra mussels (photograph by A. Kane) Figure 2:6. Photograph showing a zebra mussel settlement table upon recover	.14
	16
Figure 3:7. Native American dugout canoe, circa 1450, found in Shelburne Por Shelburne, Vermont (top) and a Native American clay pot found in Lake	
	.20
Figure 3:8. Drawing of the 1609 battle with Champlain and his allies fighting	
· · · · · · · · · · · · · · · · · · ·	.22
\	.26
Figure 3:10. Map showing the British North American Colonies in 1772 (Bell 1772).	.29
Figure 3:11. Portrait of Colonel Benedict Arnold (Private Collection)	.31
Figure 3:12. View of Quebec, circa 1755 (Le Rouge 1755)	.34
Figure 3:13. View of a colonial-era sawmill (Courtesy of the National Archives	of
,	.36
Figure 3:14. Photograph of Philadelphia II, the LCMM's replica of the 1776	
	.37
Figure 3:15. Detail from God Bless Our Arms showing profiles of each vessel in	
the American Fleet (Courtesy of the Fort Ticonderoga Museum)	
Figure 3:16. Map of Lake Champlain showing the key geographic feature in the Battle of Lake Champlain (by Adam Kane)	e .43
Figure 3:17. Battle of Valcour Island, by Henry Gilder, circa 1776 (courtesy of	
	.45
Figure 3:18. The Attack and Defeat of the American FleetUpon Lake	
Champlain by William Faden, 1776 (courtesy of the National Archives of	
,	.46
Figure 3:19. The American line of battle during the Battle of Valcour Island by	
(,	.47
Figure 3:20. The British line of battle during the Battle of Valcour Island by	
,	.47
Figure 3:21. Preliminary profile and plan view of the gunboat Spitfire (LCMM	40
Collection, drawn by David Robinson)	.48
Figure 3:22. British depiction of the events of October 13, 1776 (Sayer and	40
Bennett 1776)Figure 3:23. Detail of the Wintersmith Map showing the fortifications of Fort	.49
Figure 3.23. Detail of the wintersmith Map showing the fortilications of Fort	



Ticonderoga and Mount Independence, including the Great Bridge which joined
the two (Courtesy of the Fort Ticonderoga Museum)56
Figure 4:24. Photograph of the 2000 survey crew "rehearsing" their dive on land
before executing those same procedures underwater (LCMM Collection)60
Figure 4:25. VBRP handout used to orient new divers to the methodology used
to survey the submerged battlefield (by Edwin Scollon)61
Figure 4:26. Survey Log form63
Figure 4:27. Diver wearing a pony bottle (photograph by Jerry Forkey)64
Figure 5:28. VBRP survey vessels, Terri Ann (top) and Northern Comfort
(bottom)71
Figure 5:29. Photograph of an archaeological placard placed on the site72
Figure 5:30. LCMM Director Arthur Cohn preparing to assist in the recovery of
artifacts from Valcour Bay (photograph by Jerry Forkey)73
Figure 5:31. Photographs of the Valcour cannon raising. Co-principal
investigator Arthur Cohn addresses the crowd with Ed Scollon in the background
(left). Senators Patrick Leahy (VT) and Hillary Clinton (NY) attended the event
(photographs by Jerry Forkey)74
Figure 5:32. Photographs of the 2001 VBRP survey (photographs by Jerry
Forkey)76
Figure 5:33. Map showing the grid squares surveyed during each year of the
VBRP (by Edwin Scollon)80
Figure 5:34. Surveyor taking GPS readings on the dive flag located just below
him (photograph by Jerry Forkey)81
Figure 5:35. Map showing the VBRP survey area. The dots within the grid
indicate grid axes where locational data was recorded in 2001 (courtesy of R.
Bennett, NYOGS)82
Figure 5:36. Detail of the VBRP survey grids showing the locations of grid axes
where locational data was recorded in 2001 (courtesy of Richard Bennett,
NYOGS)83
Figure 5:37. Map showing the locations of the points recorded in 2002. The grid
in the upper right is the original survey area, while the six points in the middle left
represent the western side of the American line, and the lower right points
represent the eastern end of the British line (courtesy of Richard Bennett,
NYOGS)84
Figure 5:38. Drawing showing the cannon muzzle (99-01) (LCMM Collection,
drawn by Gordon Cawood, inked by Adam Loven)86
Figure 5:39. Detail of the cannon trunnion (LCMM Collection, photograph by
Adam Kane)87
Figure 5:40. Detail of the cannon muzzle, showing the markings (LCMM
Collection, drawn by Adam Kane)87
Figure 5:41. Scale drawing showing cannon fragments 00-04 and 00-05 (LCMM
Collection, drawn by Gordon Cawood, inked by Adam Loven)89
Figure 5:42. Preliminary drawing of cannon fragment 01-03 (LCMM Collection,
drawn by Christopher Fox, inked by Adam Loven)90



Figure 5:43. Scale drawing of artifact 99-08, an iron bracket from the cannon
carriage (LCMM Collection, drawn by Adam Loven)93
Figure 5:44. Scale drawing of artifact 99-09, a lead bushing (LCMM Collection,
drawn by Adam Loven)94
Figure 5:45. Scale drawing of artifact 99-10, a wood fragment from the carriage
(LCMM, Collection, drawn by Adam Loven)95
Figure 5:46. Scale drawing showing artifact 00-01, a cannon carriage fragment
(LCMM Collection, drawn by Gordon Cawood, inked by Adam Loven)97
Figure 5:47. Preliminary sketch of artifact 01-01, a lead bushing (LCMM
Collection, drawn by Pierre LaRocque, inked by Adam Loven)98
Figure 5:48. 9-pound round shot, 6-pound round shot, and 8in. mortar bomb
(LCMM Collection, drawn by Adam Loven)100
Figure 5:49. Scale drawings of artifacts 99-12, 00-08, 00-09, and 00-10 (LCMM
Collection, drawn by Adam Loven)101
Figure 5:50. Scale drawing of artifact 00-07, a 9-pound bar shot (LCMM
Collection, drawn by Adam Loven)103
Figure 5:51. Preliminary scale drawing of artifact 99-02, a belt axe (LCMM
Collection, drawn by Adam Loven)112
Figure 5:52. Artist's reconstruction of the cartridge box as it would have originally
appeared (LCMM Collection, by Adam Loven)114
Figure 5:53. Scale drawing of the wooden block portion of artifact 99-05, a
cartridge box (LCMM Collection, drawn by Adam Loven)115
Figure 5:54. Musket balls, flints, and buckle from the cartridge box assemblage
(LCMM Collection, drawn by Adam Loven)116
Figure 5:55. Scale drawing of artifact 99-11, a British Land Pattern Musket
Bayonet (LCMM Collection, drawn by Adam Loven)118
Figure 5:56. Scale drawing showing artifact 00-06, a broken sword or bayonet
blade (LCMM Collection, drawn by Adam Loven)119
Figure 5:57. Preliminary sketch of artifact 01-02, a broken sword (LCMM
Collection, drawn by Erick Tichonuk, inked by Adam Loven)121
Figure 5:58. Scale drawing of Artifact 99-07, a grapnel anchor (LCMM
Collection, drawn by Gordon Cawood, inked by Adam Loven)123
Figure 5:59. Scale drawing of artifact 00-03, an iron thimble (LCMM Collection,
drawn by Adam Loven)124
Figure 5:60. Scale drawings of artifacts 99-04 and 99-06, iron fragments (LCMM
Collection, drawn by Adam Loven)126 Figure 6:61. The Townsend Document, written on October 22, 1776 at
Figure 6:61. The Townsend Document, written on October 22, 1776 at
Ticonderoga (LCMM Collection, courtesy of John Townsend)129
Figure 6:62. Diagram showing the survey area with New York just before the
explosion of its cannon (LCMM Collection, by Adam Kane)132
Figure 6:63. Diagram showing the survey area with New York after the explosion
of its cannon (LCMM Collection, by Adam Kane)133



LIST OF TABLES

Table 3:1. Details of the American fleet at the battle of Valcour Island (based o	
the Townsend Document)	.38
Table 3:2. Details of the British fleet at the Battle of Valcour Island	.42
Table 5:3. Artifacts located during the 1999 field season of the Valcour Bay	
Research Project	.69
Table 5:4. Artifacts located during the 2000 field season of the Valcour Bay	
Research Project	.72
Table 5:5. Artifacts located during the 2001 field season of the Valcour Bay	
Research Project	.77
Table 5:6. Artifacts located during the 2002 field season of the Valcour Bay	
Research Project.	.79





CHAPTER I:INTRODUCTION

PROJECT LOCATION AND DESCRIPTION

This report presents the results from the 1999 through 2002 field seasons of the Valcour Bay Research Project: a Phase I underwater archaeological investigation of the submerged battlefield at Valcour Bay, in Lake Champlain. Valcour Bay is located in Clinton County, New York, between the town of Peru and Valcour Island (, Figure 1:2, and Figure 1:3). Today, the waters around Valcour Island are frequented by recreational boaters who are drawn to the sparsely developed area for its Adirondack and Green Mountain vistas, and the sheltered waters created by the inlets around the Island. Valcour Island remains undeveloped, and is currently administered by the New York State Department of Environmental Conservation as the Valcour Island Primitive Area. The present tranquility of Valcour Bay belies the violent naval battle that took place there in 1776.

On October 11, 1776, General Benedict Arnold commanded an American fleet of fifteen fighting vessels which engaged the British Navy near Valcour Island. After an intense five-hour battle with heavy casualties on both sides, darkness finally ended the conflict. With perhaps 60 men killed and wounded on the American side and with three-quarters of their ammunition gone, Arnold and his officers executed a daring nighttime escape past a British blockade. Two days later, on October 13, the British fleet caught up with Arnold and a second running battle ensued. Outgunned and surrounded, Arnold, in what is today known as "Arnold's Bay", in Panton, Vermont, intentionally destroyed five of his own vessels and escaped to Fort Ticonderoga on foot. Only four of his fifteen vessels survived the three-day affair, and at its conclusion, control of the strategically important Lake Champlain invasion corridor belonged to the British.

Sir Guy Carleton, Governor General of Canada, content with achieving control of the lake, broke off the attack and returned to Canada for the winter. During the spring of 1777, the British moved their army and navy south past the hastily abandoned American fortifications at Ticonderoga and Mount Independence and launched an invasion of the Hudson Valley. At Saratoga, General John Burgoyne and his army were defeated on the field of battle by a strong American force. Burgoyne was forced to surrender his army and the tide of the American Revolution changed. Writing more than a century later, naval historian Alfred Thayer Mahan perhaps said it best when he wrote:

The little Navy on Lake Champlain was wiped out, but never had any force, large or small, lived to better purpose of died more gloriously. That the Americans were strong enough to impose a capitulation of the British Army at Saratoga was due to the invaluable year of delay secured by their little Navy on Lake Champlain (Mahan 1969).

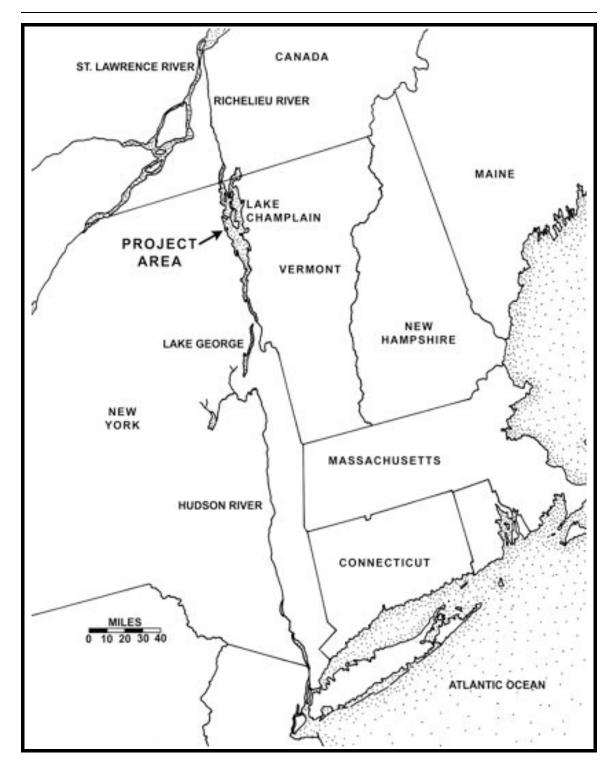


Figure 1:1. Map of the northeastern United States showing the location of the Project Area.

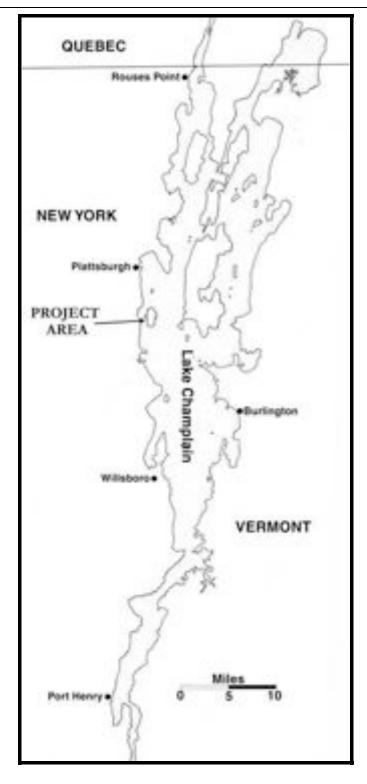


Figure 1:2. Map of Lake Champlain showing the Project Area (drawn by A. Kane).

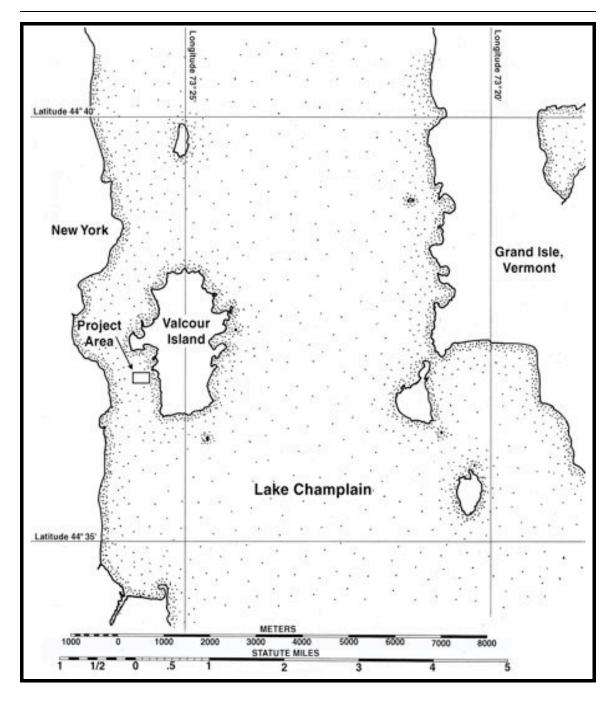


Figure 1:3. Chart of Lake Champlain showing Valcour Island and the Project Area (base map from Coast and Geodetic Survey 1988).

This naval engagement, commonly known as the Battle of Valcour Island, left behind significant quantities of military related artifacts and debris. During the twentieth century many individuals have searched the underwater battlefield for the tangible remains of the conflict. The most notable, Colonel Lorenzo F. Hagglund, raised the American flagship Royal Savage and the Gunboat Philadelphia in 1934 and 1935, respectively. Since the widespread application of scuba technology many individuals have collected smaller artifacts from Valcour Bay. In recent years, however, society has gained a greater appreciation for preserving these submerged cultural resources. This evolving preservationoriented attitude has led to federal and New York State legislation aimed at protecting cultural heritage. Although legislation such as the federal government's Abandoned Shipwreck Act of 1987 and New York State's Education Law 233 are designed to preserve this heritage, they have often proven difficult to implement and enforce. The core of the Valcour Bay Research Project is the preservation of this battlefield through a grassroots effort to include interested divers, many of whom were formerly collectors, in a formal archaeological project designed to map the debris field. The Lake Champlain Maritime Museum believes that this is the most effective way to ensure the preservation of this important archaeological site.

RESEARCH DESIGN AND OBJECTIVES

The Valcour Bay Research Project has three objectives: 1) to systematically map the artifact scatter associated with the Battle of Valcour Island in order to gain a greater understanding of the battle, its participants, and site formation processes; 2) to interpret the history of the Battle of Valcour Island for the public; and 3) to incorporate local divers into the survey crew, thus instilling in them a sense of stewardship for the site and for submerged cultural resources in general.

This archaeological fieldwork was implemented through a systematic inspection of the bottomlands of Valcour Bay using handheld metal detectors. Focusing on the area of the bay where the American line was located, the bottomlands were divided into 50ft by 50ft (232.3m²) areas. These "grids" were surveyed along transects spaced at 3ft (.91m) intervals. Crew members used metal detectors to locate buried metallic objects. When an artifact was located its provenience was recorded, and its location plotted on the master site map. Between 1999 and 2002 approximately 125,000ft² (11,613m²) of bottomlands were surveyed. The survey methodology ensured 100 percent coverage within each grid.

During the survey significant artifacts were raised, photographed, measured, and reburied in the same location from which they originated, while artifacts such as cannon balls and shot were not raised, only plotted on the site map. All of the artifacts were, for a time, left buried below the sediments of the lakebed because the archaeological permit issued by the New York State Museum did not include any provisions for recovering artifacts. Moreover, the LCMM subscribes to the Annex Rules in the United Nations Education, Scientific and Cultural Organization's (UNESCO) Convention on the Protection of the Underwater Cultural Heritage, which maintain that *in situ* preservation is the first option for

managing underwater cultural heritage (UNESCO 2001).

The second objective of the VBRP, the interpretation of the battle to the public, was met by recovering and displaying a number of artifacts from the site. In accordance with the Annex Rules, artifacts were recovered "for the purpose of making a significant contribution to protection or knowledge or enhancement of underwater cultural heritage" (UNESCO 2001). The artifacts located between 1999 and 2000 were raised in June 2001. They were recovered under a permit issued by the Naval Historical Center. The artifacts were stabilized at the LCMM's Conservation Laboratory, and were incorporated in an exhibit "Valcour Bay Research Project: Rediscovering a Moment in Time."

The third objective of the VBRP, incorporating local divers into the survey crew, was achieved through extensive teambuilding efforts. The VBRP's volunteer base of recreational divers has remained strong during each year of the survey. In 1999, 9 divers volunteered, while in 2000 the number grew to 11, in 2001, 22 divers donated their time, and in 2002 the team consisted of 12 volunteers.

ORGANIZATION OF THE REPORT

Chapter 1 presents a general description of the project, its location, and objectives. The project area's environmental setting is described in Chapter 2, while the historical context is developed in Chapter 3. Chapter 4 presents the methodology employed for the underwater archaeological survey. Chapter 5 contains the results of the investigations via narratives about each field season, a description of the 2001 artifact recovery, and an analysis of each of the artifacts. Chapter 6 contains the report's conclusions, including the interpretation of the archaeological data, recommendations for interpretive signage, and the continually evolving regional diver ethics.

This report also contains eleven appendices intended to present much of the data used in writing this report. Appendix 1 is a glossary which defines the specialized terms used in this document. A list of the abbreviations is contained in Appendix 2, while Appendix 3 contains detailed views of each grid square examined during the survey. Appendices 4 and 5 include articles on the VBRP from various periodicals. Appendix 6 contains a tabular summary of the 1999 through 2002 field seasons. Copies of the archaeological permits for the VBRP are in Appendix 7. Appendices 8 and 9 contain reproductions of the exhibit "Valcour Bay Research Project: Rediscovering a Moment in Time" and the interpretive panels at the Peru Boat Launch, respectively. Appendix 10 contains information about the conservation techniques used for the artifacts recovered from Valcour Bay. Finally, Appendix 11 is the transcription of Jonas Holden's Pension Records.

CHAPTER II: ENVIRONMENTAL SETTING OF LAKE CHAMPLAIN

CHAMPLAIN VALLEY

Lake Champlain is the focal point of the geographical region known as the Champlain Valley, which is characterized by rolling hills, islands, wetlands, river systems, and Lake Champlain. The topography and landforms visible today throughout the Champlain Valley are products of ancient mountain-building processes and of glaciers and rivers that gouged the valley and scoured the surfaces of the surrounding mountains. The Champlain Valley is cradled by the Green and Taconic Mountains to the east and the Adirondack Mountains to the west. These three mountain ranges represent the highest elevations surrounding the Champlain Valley and form the headwater areas of tributaries entering Lake Champlain (Lake Champlain Basin Program 1998).

Lake Champlain is an elongated lake that occupies a portion of a long, north-south valley that extends from the St. Lawrence River to Long Island Sound. Lake Champlain lies in this valley with the Hudson River to the south and the Richelieu River to the north. With a mean elevation of 95ft (29m) above sea level, Lake Champlain has a maximum length of 120mi (200km), a maximum width of 13mi (21km), and a maximum depth of 400ft (122m).

After the Great Lakes, Lake Champlain is the sixth largest freshwater lake in the United States. The lake flows north from Whitehall, New York, across the U.S.-Canadian border to its outlet at the Richelieu River in Quebec. From the Richelieu River, the water joins the St. Lawrence River and eventually drains into the Atlantic Ocean at the Gulf of St. Lawrence. For much of its length, Lake Champlain defines the state border between Vermont and New York. The lake's watershed is bound to the east by the Connecticut River basin and to the southwest by the Hudson River basin, which is connected to Lake Champlain by the Champlain Canal. The environmental setting of Lake Champlain is unique because of its narrow width, its great depth, and the size of its watershed (LCBP 1998).

In most areas surrounding Lake Champlain the shoreline profile is quite gentle, except for some steep cliffs along certain areas of the New York shoreline. Unlike many other lakes, which are bowl-shaped and tend to be more evenly mixed, Lake Champlain is made up of lake segments, each with different physical and chemical characteristics, split apart by the lake's 80 islands. Morphologically, the lake is divided into three distinct, but connected sections (Figure 2:4).



Figure 2:4. Lake Champlain showing the lake sections (drawn by A. Kane).

The largest section is called the Main Lake, which extends from Isle aux Têtes (Ash Island), Quebec, to Crown Point, New York, west of the Champlain Islands. This segment contains about 81 percent of the volume of the entire lake and has the deepest, coldest water. The lake reaches its maximum depth and width in the Main Lake, near Thompson's Point, Vermont, and north of Burlington, Vermont, respectively (LCBP 1998).

The second section of Lake Champlain is known as the Restricted Arm, which is located to the east of the Main Lake and is composed of three primary basins, including Mallets Bay, the Inland Sea (often referred to as the Northeast Arm or East Bay), and Missisquoi Bay. These primary basins are connected to each other and the Main Lake by shallow narrow passages, all of which are part of the Restricted Arm. Mallets Bay is along the Colchester, Vermont, shoreline, southeast of Grand Isle, Vermont. The Inland Sea is east of the Champlain Islands, stretching from the Sand Bar causeway in Colchester north to Missisquoi Bay, and includes the narrow passages between the islands of Grand Isle and North Hero and Alburg Tongue. Missisquoi Bay begins at the southern end of Hog Island, Swanton, Vermont, and extends into Quebec.

The third section of Lake Champlain is the South Lake. Resembling a river with an average depth of 20ft (6.1m) and a width of less than 1mi (1.6km), the South Lake runs from Whitehall to Crown Point, New York. At the lake's southern end in Whitehall, the Champlain Canal (completed 1823) connects Lake Champlain to the Hudson River (LCBP 1998).

WATER COLUMN

The hydrodynamics of Lake Champlain are still very much unknown. Complex processes that change both seasonally and over longer periods constantly move the water of Lake Champlain. In the last two decades scientists have begun to study flow patterns within Lake Champlain that control the transport of sediment, nutrients, and toxic substances. Most of these studies have examined actual movement of the lake water at varying depths. A few of these studies, including LCMM's Lake Survey Project, have also looked at bottom sediment features created by currents (LCBP 1998).

Varying bottom currents affect the lake's sediment erosion, transport, and deposition, but they create predictable geomorphic features. Oceanographers have identified and defined a number of bottom sediment features related to predictable situations, most of which can be found in the bottom geomorphology of Lake Champlain. The most efficient and effective way to map these features is with side scan sonar and computer technology that can create a mosaic of the lake bottom. This type of research has been completed in Lake Champlain only during the last few years.

Previous studies have generated several facts about Lake Champlain. For example, the general flow of water in the Main Lake is from south to north. Water movement is different, however, in the Restricted Arm, where the water generally

moves south and west to reach the Main Lake through the narrow openings between the Champlain Islands and modern transportation causeways. The variation of the flow patterns in the Restricted Arm changes with the seasons and the weather. Like other deep lakes, Lake Champlain stratifies in the spring and summer into water layers with distinctly different temperatures. In the spring, the sun warms the surface of the lake. This warmer water is less dense than the colder, deeper water, so it floats on the surface and forms a layer called the epilimnion. This layer is typically about 33ft (10m) deep in the Main Lake during the summer. Below this layer, sharp transitions in temperature define the boundary of the next layer, called the metalimnion, and the much colder waters below, called the hypolimnion (LCBP 1998).

Wind and temperature primarily are the forces that drive water currents in the lake. Once the lake stratifies by temperature in the early summer, changing wind directions and speeds can set up an internal wave, called a seiche, within the lake. This large wave, which involves water at the surface and at deeper depths, causes the general northward flow of bottom water to reverse direction. A few days of consistent winds from the south gradually pile up warm surface waters at the northern end of the lake, pushing the colder, deep water to the southern end of the lake. When the wind slows or reverses its direction, surface water flows southward and the bottom current flows northward, causing a sloshing motion of the lake water. This very long wave creates currents of up to 1mph (1.6kmph) in the Main Lake. The internal seiche causes a mixing of water and also a turbulent resuspension of sediments to create unique sedimentary features on the lake bottom. As the surface waters cool in late fall, they become more dense than the underlying water. As the denser, colder surface water sinks, it mixes with the water below. In the winter the temperature of the entire lake approaches 39°F (4°C), while the surface waters are cooled to the freezing point and form ice (LCBP1998).

The Restricted Arm is shallower and smaller than the Main Lake, resulting in different thermal stratification and water movement patterns. This area also has an internal seiche and variable currents, but they are not as pronounced as those observed in the Main Lake. Most of the Restricted Arm is readily mixed with strong winds (LCBP 1998).

Some bottom sediment features are caused by the movement of groundwater rather than by water currents. These features can provide significant information about the locations of groundwater sources in Lake Champlain. Bottom sediment features created by groundwater movement also reveal the whereabouts of faults that lie deep within the underlying bedrock.

BOTTOM COMPOSITION AND MORPHOLOGY

The soils throughout the Champlain Valley originated from piles of clay, silt, sand, gravel, and rocks that the retreating glaciers' margins distributed during the last ice age. Streams and rivers pulverized and redistributed this sediment and deposited it throughout the Champlain Valley and Lake Champlain. The bottom

sediments of the lake range in thickness from 0 to over 410ft (0 to over 125m). Over the last 12,000 years, these sediments have been deposited, resuspended, and moved by bottom currents and the upward movements of groundwater and gases. Evidence of these actions is present in the surface topography and soil profiles of the lake bottom.

Several studies on the surface bottom sediments of Lake Champlain have been completed, but most of these studies have been restricted to selected regions of the lake or to a very limited number of stations throughout the lake. In the early 1970s, Professor Allen Hunt of the Department of Geology at the University of Vermont performed a comprehensive study of the entire lake bottom using standard instruments and consistent statistical spacing. During the study, about 2000 samples of surface bottom sediments were taken from sites spaced approximately 3100ft (945m) apart in the north-south direction and 2700ft (823m) apart in the east-west direction.

CLIMATE AND BIOTA

Because of the protection offered by mountains on three sides and the moderating effect of Lake Champlain, the climate in the Champlain Valley is the mildest in Northern New York and Vermont. The temperatures of the region are moderated year round by the lake. Cool breezes blow inland off the lake in the summer. In the winter, the lake holds more heat than the land and air, so nearby land areas stay warmer as well. Of all the surrounding regions, the Champlain Valley receives the least precipitation. Ample rainfall, moderately warm summers, and fairly cold winters are characteristic of the Champlain Valley. The north-south orientation of the Champlain Valley creates prevailing winds in the same direction. They tend to blow from the south in the summer, although north winds and south winds are about equally frequent in the winter. The frost-free season is longer, the precipitation less abundant, and the temperatures not so extreme in the Champlain Valley as in other surrounding regions.

The current climate in the Champlain Valley differs from that in surrounding geographic regions because of three main factors: the distance from the valley to the North Atlantic Coast, the shape and orientation of the valley, and the moderating influence of Lake Champlain. When the prevailing winds from the west reach the mountains and rise to move over them, the air is cooled, causing rain in the summer and snow in the winter. For this reason, higher elevations surrounding the valley receive greater amounts of precipitation. The average annual precipitation in the mountains is generally over 50in (127cm), as compared to about 30in (76cm) in the valley. The growing season also varies in different parts of the valley, lasting only 105 days in the higher, cold pockets of the basin, but 150 days along Lake Champlain. The longer growing season and the region's fertile soil make the valley a rich agricultural area (LCBP 1998).

Forests covered the Champlain Valley since the retreat of the glaciers, although the predominant trees changed over time with fluctuations in temperature and precipitation. At the time of the European discovery of the Champlain Valley, the region was dominated by an oak-chestnut forest that appeared as average temperatures rose after about 3000 B.C. For lack of data, little can be said about changes in mammal, reptile, amphibian, bird, and fish populations that must have occurred after the forest was cleared around Lake Champlain. The oak-chestnut forest remained until it was clear-cut in the nineteenth century.

NON-NATIVE AQUATIC NUISANCE SPECIES

One of the most significant effects of human activity on Lake Champlain has been the recent introduction of several non-native aquatic nuisance species. These plants and animals, most of which were inadvertently carried into the Champlain Valley via the Champlain Canal and the Richelieu River, are causing severe problems for the lake's ecology and cultural resources. Although zebra mussels are impacting the lake's shipwrecks most profoundly, other organisms such as water chestnuts and Eurasian watermilfoil introduced to Lake Champlain in the 1940s and 1962 respectively, are also problematic. These nuisance plants form dense mats on the surface of the water that severely restrict boat traffic and limit access to the lake's underwater cultural resources. Such conditions make it especially difficult to locate and document submerged resources in shallow waters where the plants grow.

No methods have yet been found that successfully eradicate these invaders from the lake system or prevent other non-native nuisance species from entering. The future impact of any species introduced to Lake Champlain is unknown, but past experience has shown that control of all non-indigenous species is extremely difficult.

The most profoundly disruptive phenomenon to have occurred in Lake Champlain during human history is the introduction of the zebra mussel (*Dreissena polymorpha*), a small freshwater mollusk native to the Eurasian Caspian and Black Seas (Figure 2:5). The zebra mussel was accidentally introduced to North America in 1987, ejected into Lake St. Clair with the ballast water from a transatlantic vessel. This is the same way that many other nonnative species now thriving in North America have entered. Zebra mussels were first discovered in the Great Lakes region in 1988. Since then, the mussels have spread across eastern North America by following the flow of water, by attaching themselves to boat hulls, and by the inadvertent transport of zebra mussel juveniles, called veligers.



Figure 2:5. Photograph showing zebra mussels (photograph by A. Kane).

In 1993, zebra mussels were found in the southern section of Lake Champlain and in the north near Rouses Point, New York. After gaining a foothold in the Champlain Valley, they have rapidly expanded their range within the lake. The microscopic planktonic zebra mussel larvae, which are free-swimming, can be unknowingly transported in bait buckets, bilge water, scuba equipment, and boat engine cooling systems. Once the mussels mature enough to grow a shell, they settle out of the water column and generally attach to a hard surface (or substrate). The mussels grow rapidly, with adult colonies reaching densities as high as 700,000 mussels per 1.2yd² (1m²). Zebra mussels encrust boat hulls, engine cooling systems, intake/outtake pipes, and the entire lake bottom within their optimum depth range. These mussels also threaten to encrust any historic object lying on the lake bottom, thus presenting the single largest threat to Lake Champlain's cultural resources. Once the mussels have covered these resources, documentation is much more difficult, an eventuality that has generated the current urgency to locate, inventory, and document the collection of cultural resources on the bottom of Lake Champlain.

In February 1995, LCMM was selected to identify the effects of zebra mussels on underwater historic shipwrecks and to outline the available methods for protecting these resources. The museum sent delegates to the Fifth Annual Zebra Mussel Conference in Toronto, Canada. The delegates produced a comprehensive report that presented an overview of all known information about the potential impact of zebra mussels on historic shipwrecks, as well as known protection and treatment options, and made recommendations about the probable effects of zebra mussels on the lake's historic shipwrecks (Cohn et al. 1996).

LCMM has also worked with the joint New York/Vermont Department of Environmental Conservation Zebra Mussel Monitoring program. At LCMM's suggestion, two shipwreck sites were included in the monitoring program. The additional sites significantly expanded the database that the states of Vermont and New York were compiling about the density and distribution of zebra mussel veligers. LCMM established a water analysis laboratory to test for the presence and density of the microscopic zebra mussel veligers at four shipwreck sites around the lake. The facility was staffed by a lab technician/educator who performed the dual role of analyzing water samples and interpreting for the public the issues surrounding zebra mussels and techniques for slowing their spread to other Vermont and New York water bodies. Museum visitors were introduced to procedures for basic water quality testing and the connection between zebra mussels, historic shipwrecks, and Lake Champlain's ecosystem.

The results of LCMM's zebra mussel survey did not suggest a promising future for Lake Champlain. The study determined that Lake Champlain's water chemistry and food supply were sufficient to sustain zebra mussels throughout the entire lake. Despite all the research on a biological control for zebra mussels, no easily applicable method has been found to eliminate the zebra mussel or to protect Lake Champlain's submerged cultural resources. Since the study was completed in 1995, no solution to the problem has been discovered, and zebra mussels are now found in even greater numbers throughout Lake Champlain (Cohn et al 1996:29 and 51).

In 1999, LCMM commenced the study "Zebra Mussels, Shipwrecks, and the Environment" in partnership with the University of Vermont's School of Natural Resources to investigate zebra mussels' direct effect on Lake Champlain's cultural resources (Figure 2:6). Six of the lake's shipwrecks were selected and monitored as study sites. The first season's preliminary results indicated a demonstrably higher level of dissolved iron in the water column just above the zebra mussel colony than in the water column in general. This data leads to the troubling hypothesis that zebra mussel colonies are dissolving the iron fasteners on shipwrecks at a measurable rate and may therefore threaten the wrecks' long-term structural integrity.



Figure 2:6. Photograph showing a zebra mussel settlement table upon recovery from Lake Champlain (Photograph by A. Cohn).

In 1991, the quagga mussel (*Dreissena bugensis*), another non-native mussel very similar to zebra mussels in both appearance and characteristics, was discovered in the Great Lakes. This species is now present in the Erie Canal System and is migrating eastward. No one knows how long it will take for quagga mussels to reach Lake Champlain, but it is almost inevitable that they will become part of Lake Champlain's growing list of invasive species. The habitat of quagga mussels ranges from 0 to 350ft (0 to 107m) in water depth, which includes almost the entire bottom surface of Lake Champlain.

Fortunately, the current zebra mussel infestation and any future quagga mussel colonization is unlikely to have a significant negative impact on the cultural resources in Valcour Bay. All of the battle-related debris thus far located has been buried below the bottom sediments, thereby protecting it from mussel colonization.

CHAPTER III:HISTORICAL CONTEXT

Lake Champlain is the most historic body of water in the Western Hemisphere: a silver dagger from Canada to the heartland of the American Colonies that forged the destiny of France and England in America, and of the United States (Hill 1977:4).

Lake Champlain has played a crucial role in the history of North America. During the first two centuries of European habitation, Lake Champlain was the setting for a continual struggle for control of its strategic waterway in a period when the only practical means of transportation was by water. Numerous raids by the French and English occurred via Lake Champlain during the seventeenth century and major English expeditions reached the lake in 1690, 1709, and 1711. King George's War (1744-1748) renewed the open conflict between the rival French and English powers, concluding with a French capitulation in 1760. In nearly all of these campaigns, large armies were transported on the lake in massive fleets of bateaux accompanied by radeaux, row galleys, schooners, and sloops. More extensive naval engagements would occur during the American Revolution. Although the hastily-constructed American fleet of 1776 under Benedict Arnold was defeated at the hands of a more heavily-armed British force, the presence of the American vessels delayed the British advance and ultimately changed the course of the American Revolution. The clouds of war engulfed Lake Champlain once again in a renewed rivalry with Great Britain during the War of 1812. The decisive defeat of the British flotilla at Plattsburgh Bay in 1814 by the American fleet under Commodore Thomas Macdonough was instrumental in concluding the war under the Treaty of Ghent.

Following the wars, Lake Champlain continued to play a pivotal role in a new era of expanding trade and commerce. Before railroads and trailer trucks, the water highways of the lakes provided the only economical means of transporting cargoes of pulpwood, iron ore, coal, granite, marble, graphite, and lumber from the resource-rich areas of the north to the markets of the middle-Atlantic and New England states. Lake Champlain was a natural trade route from Canada to the United States. Its commercial importance increased with the building of the Champlain Canal in New York with its connection to the Hudson River, and the Chambly Canal in Canada. Schooners, canal boats, and majestic steamboats plied the water passageway of Lake Champlain for more than a century. With the aid of America's evolving transportation network during the nineteenth century, tourism to Lake Champlain flourished and continued through the twentieth century.

PREHISTORY OF LAKE CHAMPLAIN

The scenery of Lake Champlain is the product of multiple geological forces beginning over a billion years ago. Geologists' understanding of the origins of the lake basin have resulted from studies of various rock formations in the region. The Grenville rocks of the present-day Adirondack Mountains were formed about 1200 million years ago as a result of mountain-building activity which metamorphosed older igneous rocks into schists, marbles, quartzites, and

gneiss. Thereafter, perhaps from 640 to 450 million years ago, the Cambrian Sea flooded the region, depositing sandstones and limestones in the area.

This marine advance was irregular, causing erosion of some of the sediments during intermittent periods when the sea retreated. Two hundred million years later, additional mountain-building, particularly in New England, created faults that moved huge blocks of earth from east to west, further defining the eastern section of the Champlain basin. Somewhat less than a million years ago, the first of several great glaciers of the Pleistocene period began creeping across North America, gouging out the modern-day Champlain depression. Reaching as far as present-day New Jersey, the last of the great glaciers finally retreated from the Champlain Valley about 12,000 years ago. As this glacier receded, bare bedrock was exposed in many areas and debris, once encased in the ice, was spread unevenly over the valley. Salt water from the Atlantic Ocean was then able to flow into the depression left by the ice, forming the Champlain Sea inhabited by marine life forms, including whales. But without the weight of the ice, the Champlain Valley slowly rebounded and the contours of the modern-day lake were circumscribed. The inflow of the water from the north reversed direction and gradually formed a freshwater lake.

The first people to inhabit the Lake Champlain Valley were Paleoindians whose hunting camps have been discovered by archaeologists in present-day East Highgate, Vermont, and in other locations on the eastern side of Lake Champlain. Scientific evidence suggests that the Paleoindians entered the area about 9300 B.C. (Haviland and Power 1981: 15). Paleoindian artifacts, including fluted points and stone scrapers, have also been found on the western shore of Lake Champlain at Crown Point (Ritchie 1994: 19-22). The Paleoindians most likely moved into the Champlain Valley from the south, hunting large animals such as caribou or perhaps marine mammals living in the Champlain Sea. With the changeover to a freshwater lake and concomitant reduction in the number of large animal species in the region, the mobile Paleoindians moved on (Haviland and Power 1981:89). By approximately 3500 B.C., new peoples, who subsisted by hunting, fishing, and gathering, arrived in the Champlain Valley (Haviland and Power 1981: 59, 86; Ritchie 1995:84-89). Linked to an archaeological site on Otter Creek, the Vergennes Archaic peoples may in fact be the ancestors of the western Abenakis. Although hunting-fishing-gathering tasks dominated the lives of native people in the subsequent Woodland period (1000 B.C.-1600 A.D.), additional activities associated with this era included hide processing, woodworking, burial ceremonialism, trade, and the making of pottery, smoking pipes, and copper tools (Haviland and Power 1981: 129, 131, 91; Ritchie 1995:179-80, 185) (Figure 3:7).

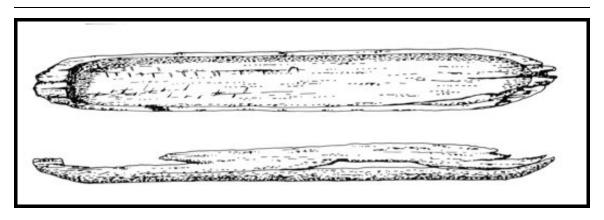




Figure 3:7. Native American dugout canoe, circa 1450, found in Shelburne Pond, Shelburne, Vermont (top) and a Native American clay pot found in Lake Champlain (bottom) (LCMM Collection).

THE COLONIAL WARS

Prior to European migration to North America, the Algonquin peoples dominated the North Atlantic coastal areas, as well as the interior of the Northeast. The Iroquois, who had gradually migrated northward into New York, eventually challenged the Algonquin presence in eastern New York, including that of the Mahicans (Mohicans) (Haviland and Power 1981:199; Dunn 1994:91-92; Snow 1994:19-21; Delage 1993:104, 122-123). In 1600, the western Abenakis (Algonquin Confederacy), whose ancestors can be traced to the late Woodland peoples, inhabited the eastern side of Lake Champlain (Haviland and Power 1994:150, 199). By then Lake Champlain represented the boundary between the Algonquin and Iroquois peoples. However, the hunting ground of the Mohawks of the Iroquois Confederacy (Five Nations) extended along Lake Champlain and as far north as the St. Lawrence River. The continuing encroachment by the Iroquois ultimately led to a violent confrontation at the lake. At the time of Samuel de Champlain's 1609 voyage on Lake Champlain, the Mohawks had so usurped the Algonquins in the region that Champlain referred to the Richelieu River as "the river of the Iroquois." (Biggar 1925:76) Although Native Americans had occupied the shoreline of Lake Champlain for thousands of years, the elaborate Tercentenary celebration 1909 commemorated Samuel de Champlain as the "discoverer of Lake Champlain." (Hill 1913:1)

In the summer of 1609, Champlain was persuaded by the Algonquins and Hurons to join in a campaign against their enemies at a lake to the south (Lake Champlain). Since Champlain needed the Hurons for the fur trade and geographic information on the region, he felt obligated to participate in the expedition or risk compromising France's harmonious relations with the northern tribes. In July 1609, Champlain and his crew traveled as far as the Richelieu River in a "shallop" or small sailing galley. Encountering the rapids in the Richelieu, Champlain and two Frenchmen transferred to Indian canoes. The war party of Algonquins, Hurons, and Montagnais proceeded in 24 canoes up "the River of the Iroquois" or Richelieu. The Indians informed Champlain that the place where they anticipated meeting their Iroquois enemies had a "rapid" [falls at Ticonderoga] and beyond that area lay a "lake which is some nine or ten leagues [Lake George]" (Biggar 1925: 93). Champlain and the Indians traveled at night to avoid detection, but on the evening of July 29 they encountered a party of Iroquois paddling in canoes "at the extremity of a cape which projects into the lake on the west side" (Biggar 1925: 96). Since there is ample evidence that the Ticonderoga area had once been a Native American camp and that Champlain later observed the "rapid" at Ticonderoga, it is probable that this is the cape rather than Crown Point. That same night, Champlain's band confronted a group of Mohawk warriors of the Iroquois nation on the lake near the end of a "cape" on the western shore. The parties hurled insults at one another and agreed to a battle at daylight. The ensuing engagement, in which Champlain's superior firearms devastated the opposing force, has long been debated by historians for its effect on subsequent conflicts between the French and the Five Nations (Figure 3:8).




Figure 3:8. Drawing of the 1609 battle with Champlain and his allies fighting against a group of Mohawk warriors (Bellico 1992:11)

The collision course between the rival colonial powers was prompted by a series of Iroquois raids on Canadian settlements in the 1660s. The danger of Iroquois attacks convinced the French to rebuild Fort Richelieu at the mouth of the Richelieu River, build new fortifications in the region, and deploy a regiment of seasoned Carignan-Salières regulars in New France. In December 1665 a peace treaty was concluded between New France and the Iroquois, but the Mohawks failed to take part in the agreement. In the next month the governorgeneral of New France, Daniel de Courcelles, led a raid to destroy the Iroquois villages along the Mohawk River. The expedition failed, and French leaders in Canada continued with plans to eliminate the Mohawk threat. summer of 1666 Captain de la Motte (Pierre de Saint-Paul, Sieur de la Motte-Lussière) and his regiment of regulars were dispatched to an island at the northern end of Lake Champlain (present-day Isle La Motte) to begin construction of a fort. A peace overture by representatives of the Five Iroquois Nations occurred that summer, but new Mohawk incursions precipitated a 1,300man French expedition in early fall which destroyed four Iroquois villages on the Mohawk River, inducing the Iroquois to offer peace the following spring.

Relative peace lasted for nearly two decades, but new English land grants, sporadic skirmishes with the Iroquois, and the belief that the English were covertly trying to renew Iroquois wars against the French generated a proposal in 1688 by the governor of New France to build a fort at the end of Lake Champlain. According to contemporary French maps, this terminology (end of the lake) referred to Crown Point (Coolidge 1989: 53). On August 1, 1689, upon the

outbreak of King William's War (1689-1697), 1,300 Iroquois warriors attacked the village of La Chine near Montreal. In response, a 210-man French expedition, which included 96 Native American allies, was dispatched on a raid against Fort Orange (Albany), but instead attacked and burned the village of Schenectady on February 9, 1690. In late March the governor of New York sent Captain Jacobus de Warm and a small party to establish an advance post near Crown Point. De Warm chose Chimney Point on the east side of the lake for a "little stone fort." (Coolidge 1989: 59)

By the summer, plans for a major offensive by English colonists against New France were well underway. An expedition under Major General Fitzjohn Winthrop of Connecticut was slated to invade Canada through Lake Champlain while a second force under Sir William Phips was dispatched to seize Quebec City via the St. Lawrence River. Winthrop's army reached the southern end of Lake Champlain near present-day Whitehall, but a shortage of boats and supplies ended the campaign on August 15, 1690. However, a party of militia and Mohawks under Captain John Schuyler assailed La Prairie near Montreal. After a cannon duel with Quebec City's shore batteries and the landing of 2,000 soldiers, Sir William Phips withdrew his ill-prepared force from the St. Lawrence River and returned with his fleet to Boston. The war ended with the Treaty of Ryswick in 1697.

The fragile peace was only temporary since the War of Spanish Succession in Europe engulfed North America in the conflict known as Queen Anne's War (1702-1713). English plans for a two-pronged campaign against New France in 1709, a strategy similar to that of 1690, were again thwarted. An army under the command of Colonel Francis Nicholson reached Wood Creek at the southern end of Lake Champlain in the summer of 1709, but the expedition was later abandoned when English warships scheduled to attack Quebec City were redirected to Lisbon, Portugal. Two years later the same basic plan was again put into action. In 1711, 2,000 troops with 600 bateaux under Lieutenant General Francis Nicholson were to invade Canada through Lake Champlain via Lake George. Some of Nicholson's advance units reached Lake George in September when news that a massive English fleet under Admiral Hovendon Walker had withdrawn from the St. Lawrence River following a calamitous navigation accident that destroyed eight transports and two supply vessels. Nicholson once again abandoned his campaign, burned the recently-rebuilt Fort Anne, and returned to Albany with his troops. The Treaty of Utrecht ended the war in 1713, leaving the boundary between New York and New France at Split Rock on Lake Champlain. The treaty also recognized the Iroquois Five Nations as allies of Great Britain.

In 1731, French workmen and soldiers built a small stockaded fort at "Point à la Chevelure"; three years later a more substantial stone fort was begun on the west side of the lake at Crown Point. Fort St. Frédéric was nearly finished by 1737, but underwent further enlargement in subsequent years. King George's War (1744-1748), known in Europe as the War of the Austrian Succession, renewed the open conflict between France and Great Britain. Using Fort St.

Frédéric as a base during the war, the French and their Native American allies attacked Saratoga, Fort Massachusetts, Fort Number Four (New Hampshire), and other English settlements in the region. Governor William Shirley of Massachusetts called for an expedition against Fort St. Frédéric during King George's War, but a successful campaign in 1745 against the French fortress of Louisbourg on Cape Breton Island prevented any large-scale military activity in the Lake Champlain region. Fort St. Frédéric remained a major French base in North America when the Treaty of Aix-la-Chapelle ended the war in 1748.

The uneasy peace following King George's War began to unravel in 1754 with the surrender of Lieutenant Colonel George Washington's provincial force at Fort Necessity in western Pennsylvania and through subsequent decisions by the British and French to commit several thousand fresh troops to North America. In April 1755 at a conference of English colonial governors, the die was cast for the final confrontation in the struggle for the political and economic control of North America when General Edward Braddock, the British military commander in chief, approved plans to forcibly remove the French from four strategic forts in North America. The French and Indian War, as it was known in the colonies, would eventually establish Britain as the dominant colonial power in North America.

One expedition, which had been considered during King George's War, finally came to fruition with the commitment of a provincial army to capture the French fortress at Crown Point on Lake Champlain. William Johnson, a militia officer in New York and an expert on Indian affairs, was chosen to lead the military expedition to capture Fort St. Frédéric. On August 28, 1755, Major General William Johnson and his provincial troops reached the shores of Lake St. Sacrement (renamed Lake George by Johnson). As the English provincial force organized its camp at the southern end of Lake George, a French expedition under the leadership of Jean-Armand de Dieskau proceeded from Fort St. Frédéric south on Lake Champlain to attack the new fort at the "Great Carrying" Place." Leaving more than half his army at Ticonderoga, Major General Dieskau moved swiftly to South Bay with 1,500 Canadians, Indians, and regular troops. Fearing cannons at the fort and arguing that the English outpost was "on territory rightfully belonging to them," the Indians refused to attack Fort Lyman (Edward), causing Dieskau to divert his expedition to Johnson's Lake George Camp (O'Callaghan 1850:342). After three engagements between French and English troops on September 8, 1755, the surviving French force retreated to Ticonderoga. Although hailed as a victory, the primary objective of the campaign (taking Fort St. Frédéric) was not achieved, as the English army never proceeded beyond the southern end of Lake George. The provincial troops, however, built Fort William Henry in the fall of 1755. The Crown Point Expedition of 1756 never moved beyond the southern end of Lake George and a year later a French and Native American force destroyed Fort William Henry.

The spring and summer of 1758 brought renewed military activity to the lake as the struggle for political and economic claim over the continent resulted in everlarger campaigns. The largest European military expedition assembled to date in North America gathered at the southern end of Lake George under the leadership of Major General James Abercromby, the 52-year-old British commander in chief. An army of 6,367 British regulars and 9,024 colonial troops massed at the ruins of Fort William Henry in early July of 1758. The objective of the 1758 operation was to capture Fort Carillon first, which had by then supplanted Fort St. Frédéric (Figure 3:9) as the most important French fortress on Lake Champlain. On July 5, 1758, the immense army was transported to the northern end of Lake George in approximately 900 bateaux, 135 whaleboats, a number of rafts, and three small radeaux or floating batteries (Boston Gazette 1758a). Shortly after disembarking in Ticonderoga, Brigadier General George Augustus Howe, the army's field commander, was killed in a skirmish in the densely forested western shoreline along the outlet of Lake George.

The French army of 3,526 men entrenched themselves behind a long defensive breastwork of logs about a quarter-mile west of Fort Carillon. Relying on a faulty assessment of the strength of the log wall, on July 8 Abercromby sent wave after wave of British regulars and provincials without the aid of artillery against the French lines. Abercromby's precipitous decision to attack the French breastwork was based not only on poor engineering advice, but also on information from French prisoners who disclosed the expectation of reinforcements at Carillon. By seven in the evening, orders were given to stop the reckless bloodbath, but nearly 2,000 of the British and provincial troops had been killed or wounded. Panic-stricken by the defeat, some of the army left for the southern end of Lake George in bateaux during the night. Abercromby and his main force, however, did not depart until the next morning. The British and provincial troops remained at the southern end of Lake George for the rest of the year engaged in building vessels for use in future campaigns against the French. The troops built the sloop Earl of Halifax, several row galleys, and two radeaux including the 52ft (15.9m) Land Tortoise (Champion 1891:420, 431; Boston Gazette 1758b). Since Fort William Henry had been burned the previous year, the newly constructed vessels were purposely sunk in late October by provincial troops for safekeeping over the winter.




Figure 3:9. Engraving of Crown Point (Proud 1759).

Under the competent leadership of the new British commander in chief, Major General Jeffery Amherst, assaults were methodically planned on Forts Carillon and St. Frédéric and from there a push onward to Canada during the 1759 season. On July 21, a flotilla of vessels (the sloop *Halifax*, two row galleys, the newly-constructed radeaux *Invincible*, provision vessel *Snow Shoe*, rafts, bateaux and whaleboats) departed for Ticonderoga (Hawks 1911:41-44; Wilson 1857:87-90; Zaboly 1993:374-79; Barnard n.d.). Five days later a token French force evacuated Fort Carillon. The day following the French departure from Ticonderoga, Amherst ordered Captain Joshua Loring to place the sawmill back in operation in order to build a fleet capable of challenging the French vessels on Lake Champlain: the schooner *La Vigilante* and three sloops or "xebecs", *La Musquelongy*, *La Brochette*, and *L'Esturgeon*.

Amherst's main army departed for Crown Point on August 4, four days after the French had destroyed Fort St. Frédéric and fled to Isle-aux-Noix in the Richelieu River. To gain naval control of Lake Champlain, Amherst subsequently ordered the building of the brig *Duke of Cumberland*, the sloop *Boscawen*, and the radeau *Ligonier*. Two smaller radeaux and several other vessels were also built for Lake Champlain. The row galleys and most of the bateaux and whaleboats had been transferred from Lake George to Lake Champlain. The British and provincial army embarked on the long-planned Canadian invasion on October 11, but was hampered by adverse weather and returned to Crown Point ten days

later. The naval fleet under the direction of Joshua Loring, however, was successful in forcing the French to scuttle their three sloops. The sloops were later raised and used by the British in the 1760 campaign. The last major campaign of the French and Indian War involved the convergence in 1760 of three British armies against the French position in Montreal. The Champlain fleet was employed as part of a three-pronged advance on Montreal. The British and provincial troops successfully captured the French fort and fleet at Isle-aux-Noix, including the schooner *La Vigilante*, sloop *Waggon*, and row galleys *Petit Diable* and *Grand Diable*. The capture of Montreal brought about an end to France's colonial presence in North America. Unable to mount an effective response, France capitulated and the war ended in 1763.

The French and Indian War on Lake Champlain had finally determined the dominant European culture in eastern North America: Great Britain. For the first time, control over the entire Champlain waterway, from the St. Lawrence to New York City, was under the jurisdiction of a sole nation. The resulting period of peace and stability stimulated resettlement of the area, and led to the resumption and expansion of trade in the Champlain Valley. This peace, however, was short-lived. Just fifteen years after the cessation of warfare in the Champlain Valley, trade and taxation disputes between the American colonists and the Royal government fomented into a full-blown revolution.

REVOLUTIONARY WAR

1775: Rebellion Comes to the Champlain Valley

The signing of the Treaty of Paris in 1763 ended the French and Indian War and eliminated the threat of hostilities with France, but the yoke of British rule seemed increasingly heavy to self-reliant and restive British colonists in North America (Figure 3:10). The colonists viewed the increased taxes, perceived limitations of rights, and trade duties levied by their distant government as tyranny, while the British government considered growing colonial resistance a movement that required vigorous suppression. The leaders of the imminent American rebellion grew more vocal in their advocacy of human rights and liberty. The colonies first unified to condemn the Stamp Act of 1765, but they reacted even more quickly to the passage of the Coercive ["Repressive" or "Intolerable"] Acts in 1774, which Parliament had instituted in response to the Boston Tea Party. As King George III informed Prime Minister Lord North in September 1774, "the die is now cast, the colonies must either submit or triumph....We must not retreat; by coolness and remitted pursuit of the measures that have been adopted I trust they will submit" (Middlekauf 1982:261). The king's confident wish did not come true.

On the evening of April 18, 1775, the inevitable finally occurred when British troops marched out of Boston to seize patriot supplies in nearby Concord, Massachusetts. The next morning, shots were fired at neighboring Lexington, Massachusetts and left eight Americans dead on the green. Further volleys were exchanged at Concord, and American militiamen hotly pursued the British force on its entire retreat to Boston. By nightfall of April 19, a ring of patriot militias had taken up arms in the call for resistance and encircled British-held Boston. The British attempt to discourage the "rude rabble without plan" with a display of force had instead led to conflict (Middlekauf 1982:266).

From the outset, rebel leaders knew that they must expel the besieged British garrison in Boston, but such an undertaking was impossible without heavy artillery. Such weaponry was at that time completely unavailable to colonial militias. However, cannon were known to be in ample supply at the weaklymanned British forts at both Ticonderoga and Crown Point on Lake Champlain. The Americans immediately devised plans to seize the guns and bring them to Boston.

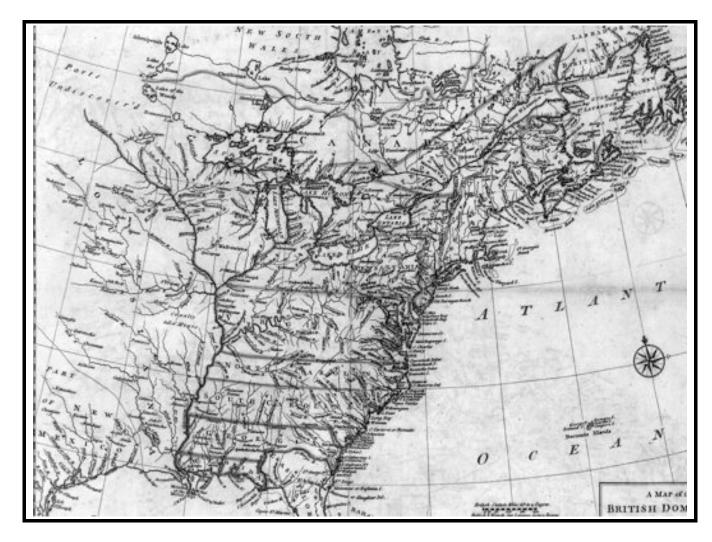


Figure 3:10. Map showing the British North American Colonies in 1772 (Bell 1772).

Once again, as had been the case in the French and Indian War, Lake Champlain became a critical strategic arena. If the Americans could capture the lake's British forts, they would gain not only cannons but also control of the lake. They would then command the most direct invasion route to British Canada. On the other hand, if the British maintained their presence on Lake Champlain, then geography would favor their endeavors, allowing them to divide New England from the other colonies and conquer them all piecemeal.

Prior to the British firing on the militia assembled at Lexington on April 19, 1775, only about one-third of the American population supported the Revolution (roughly one-third remained loyal to the crown and the rest were effectively neutral). However, the British consistently underestimated the rebels' determination and will. The colonists' desire to create a nation where they and their descendents could participate in political and economic decisions was an ideal many summed up in a single word: liberty. For this principle, they were willing to sacrifice their comfort, their property, and their lives.

Challenge to British Rule

On May 10, 1775, three weeks after the engagements at Lexington and Concord, the Americans undertook offensive action against the British on Lake Champlain. Colonists in the region had been in conflict for some time; for years, both New York and New Hampshire had laid claim to present-day Vermont, then known as the New Hampshire Grants. Under the leadership of Connecticut native, Ethan Allen, the "Green Mountain Boys" had risen up to support New Hampshire's claims against New York settlers. Colonial rivals now dropped their previous animosity to unite against a common enemy.

Early in May 1775, Connecticut authorized Ethan Allen and two hundred Green Mountain Boys to attack Fort Ticonderoga and capture its cannon for the siege of Boston. Fort Ticonderoga and Crown Point, another fortification eleven miles to the north, were both lightly garrisoned and in severe disrepair. On the eve of the planned attack, Benedict Arnold arrived with a colonel's commission and orders from the Massachusetts Committee of Safety, bent on the same mission. After a heated dispute between the two leaders to determine who was in charge of the attacking party, Arnold and Allen finally agreed to share the command. In the early-morning hours of May 10, they entered the fort side by side with a force of 81 and took the sleeping garrison by surprise.

In his memoirs, Ethan Allen wrote his version of events that May night at Fort Ticonderoga:

[I] ordered the commander, Captain Delaplace, to come forth instantly or I would sacrifice the whole garrison, at which time the Captain came immediately to the door, with his breeches in his hand, when I ordered him to deliver the fort instantly. He asked me by what authority I demanded it. I answered him, 'In the name of the great Jehovah, and the Continental Congress' (Allen 1807).

Contemporary legends record a more direct and blunt quotation, one even more in keeping with Allen's brash and volatile personality: "Come out of there, you damned old rat!" (Bellesiles 1993:118).

Allen's fellow leader on the Fort Ticonderoga expedition was Benedict Arnold, who in

1775 was a courageous officer staunchly loyal to the American cause (Figure 3:11). Raised in Connecticut, Arnold proved himself a brilliant military leader of uncommon bravery in the early years of the American Revolution. Generals George Washington, Philip Schuyler, and Horatio Gates all respected Arnold's ability to overcome seemingly insurmountable obstacles time and time again. Despite his long list of military successes and crippling war wounds, however, Arnold was continually passed over for promotion as the war continued. In some instances he was never paid or reimbursed for his services, and a politically divided Continental Congress never honored him for his victories.



Figure 3:11. Portrait of Colonel Benedict Arnold (Private Collection).

As a result of these actions, the dissatisfied Arnold turned to the British. Eventually, Arnold's tale reached its climax when British Major John Andre was captured in September 1780 on his way back to New York City, bearing plans of West Point after a clandestine meeting with Arnold. His defection uncovered, Arnold escaped to New York City to join the British, and later he led an expedition into Virginia against his former countrymen. Because of his later treason, Arnold has traditionally been cast as the arch-villain of the American Revolution, his reviled name synonymous with the word traitor. In recent years, however, historians have taken a more comprehensive view of Arnold's complex character, acknowledging his indispensable leadership during the critical early years of the Revolution when the scene of the conflict was the Champlain Valley.

Along with Fort Ticonderoga, Allen and Arnold quickly captured the fort at Crown Point in May 1775. At the southern end of the lake, the Loyalist settlement of Skenesborough (present-day Whitehall), New York, fell to the Americans as well. At Skenesborough, the Americans seized Philip Skene's schooner *Katherine*, the first vessel to be captured in the war and the first designated warship of the rebellious colonies. In his journal, Lieutenant Eleazar Oswald noted the event: "We set sail from Skenesborough in a schooner belonging to Major Philip Skene, which we christened *Liberty*" (Oswald 1775).

Arnold immediately assumed command of *Liberty* when the schooner arrived at Ticonderoga and embarked for St. Johns, Canada, at the northern end of the lake. There he surprised and captured the "King's sloop" *Betsy*. Arnold renamed the sloop *Enterprise* and confidently reported, "At present, we are Masters of the Lake." Thus, just over a year before the signing of the Declaration of Independence, American forces on Lake Champlain were in complete control of a water highway that led directly into the heart of Quebec. To capitalize on their strategic advantage, the Americans made immediate plans to invade Canada (Bellico 1992:117-118).

Invasion of Canada

The American invasion of Canada in the fall of 1775 was a two-pronged attack. Philip Schuyler and Richard Montgomery commanded a force that moved north on Lake Champlain, while Benedict Arnold led an army overland through Maine and Canada to Quebec. The advance of Schuyler and Montgomery was successful, although Schuyler was forced to relinquish command due to poor health. Montgomery and his forces overcame the British garrisons at Chambly, St. John's, and Montreal, capturing two additional vessels and one that was under construction. The completed ships, renamed Royal Savage and Revenge, were added to the American fleet on Lake Champlain. Despite these American victories, the determined defense of the British garrison at St. John's delayed the Americans' plans to advance on Quebec before winter.

In the meantime, Benedict Arnold led a force of 1000 men through the Maine wilderness. However, what had originally been estimated as a three-week journey over 180mi (290km) was in fact a grueling 360mi (579km) trek across rugged terrain, which required six weeks to complete. In a letter to Philip Schuyler, Arnold described the ordeal his soldiers faced:

The men having with the greatest fortitude and perseverance hauled their bateaux up

rapid streams, obliged to wade almost the whole way, near 180 miles, carried them on their shoulders near forty miles over hills, swamps and bogs almost impenetrable, to their knees in mire...famine staring us in the face, an enemy's country and uncertainty ahead. Notwithstanding all these obstacles, the officers and men, inspired and fired with the love of liberty and their country, pushed on with fortitude...and most of them had not one day's provisions for a week! (Arnold 1775)

Arnold recognized the sacrifices his men made as they toiled along in their journey and managed to set an example that kept the spirits of his men alive. Twenty-two-year-old Abner Stocking of Connecticut spoke of "our bold though inexperienced general...[who] inspired us with resolution. The hardships and fatigues he encountered, he accounted as nothing in comparison with the salvation of his country" (Randall 1990:188). Arnold established his leadership abilities there in Maine and in the Canadian wilderness, and his success prompted General Washington to inform General Schuyler: "The merit of that officer [Benedict Arnold] is certainly great, and I heartily wish that fortune may distinguish him....He will do everything which prudence and valor will suggest" (Randall 1990:189).

In November 1775, Arnold and Montgomery joined forces at Quebec City (Figure 3:12). They surrounded British General Carleton and his garrison, and a long Canadian winter lay ahead. Since Canada had been a French colony only 16 years earlier, many Americans believed that French Canadians might seize this opportunity to assist the Americans and free themselves from British rule. A daring assault on the city was undertaken during a blizzard on New Year's Eve, but it left Montgomery dead, Arnold wounded, and more than 400 Americans as prisoners. After this disaster, few Canadians demonstrated much interest in joining the rebellion.

The weakened American force camped outside Quebec throughout the harsh northern winter. Despite famine and disease, they maintained the siege of the city. Reinforcements from New York, Pennsylvania, Massachusetts, New Hampshire, and Connecticut marched hundreds of miles north along frozen Lake Champlain and the St. Lawrence River, but they were too few and too late to save the American effort.

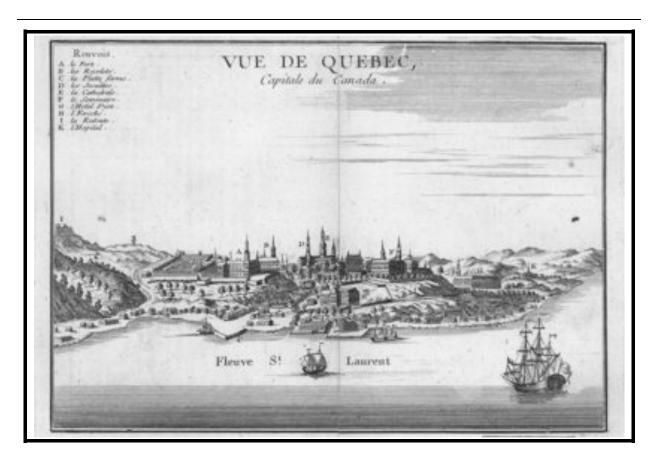


Figure 3:12. View of Quebec, circa 1755 (Le Rouge 1755).

Retreat from Canada

The Americans stubbornly maintained their siege of Quebec throughout the winter of 1775-1776, but Carleton knew that English assistance would arrive as soon as the St. Lawrence River was clear of ice. In May 1776, a British convoy from Europe at last reached Quebec, carrying 10,000 British regulars and German troops. Their arrival triggered a hasty and disorganized American retreat from around the city fortress, as the American commanders realized they could only hope to save their army. They stopped at Ile-aux-Noix in the Richelieu River to regroup, but it was a desperate scene. Three thousand ailing soldiers camped on the island, and at least 15 to 20 perished every day for want of medical supplies. Dr. Samuel Meyrick, a surgeon from Massachusetts, wrote: "Great numbers could not stand, calling on us for help, and we had nothing to give them. It broke my heart, and I wept until I had no more power to weep" (Trumbull 1841:299-300).

Realizing that they had no hope of defending the island with a force that grew weaker each day, the remaining colonial troops evacuated Ile-aux-Noix to retreat to Crown Point. Encamped at the ruins of the largest fort ever constructed in North America, the remnants of the American [Continental] Northern Army had better access to supplies, but the ravages of disease continued. Losses climbed daily as more soldiers were buried in unmarked graves.

During the time the Americans lay at Ile-aux-Noix and Crown Point, the fresh British

army rested at St. John's and awaited orders to invade. The King's troops knew of the deplorable condition of the American army, but they elected not to take advantage of the situation. For the moment, the Americans' four little ships captured in 1775 blocked the British advance. The French and Indian War had demonstrated that whoever controlled the waters of Lake Champlain controlled the Champlain Valley. Despite the condition of their army, in July 1776 the Americans had vessels sailing the waters while the British had no fleet available. Until the British could gain naval supremacy on Lake Champlain, their army could not advance unprotected.

The Americans: Building a Fleet from a Forest

I know of no better method than to secure the important posts of Ticonderoga and Crown Point, and by building a number of armed vessels to command the lakes, otherwise the forces now in Canada will be brought down upon us as quick as possible, having nothing to oppose them... They will doubtless try to construct some armed vessels and then endeavor to penetrate the country toward New York. (Brigadier General John Sullivan to George Washington, June 24, 1776, Naval Documents 5:701-702).

The Americans had captured and armed four vessels in 1775: Liberty, Enterprise, Royal Savage, and Revenge. These ships temporarily gave the Americans the upper hand on Lake Champlain and prevented the British army from advancing south. Throughout the summer of 1776, American and British forces at opposite ends of the lake worked furiously to assemble naval squadrons. The success of their efforts depended in part upon the delivery of supplies and equipment from many sources, some of them thousands of miles away.

When the American army returned to Lake Champlain in the summer of 1776, Benedict Arnold was selected to oversee the American shipbuilding efforts. The southern lake town of Skenesborough, although swampy and mosquito-infested, served as the fleet's building center. Skenesborough had two sawmills and an ironworks to supply the shipyard, and the local landscape favored its protection (Figure 3:13). Arnold directed skilled shipwrights from Connecticut, Rhode Island, Pennsylvania, and Massachusetts, and vital naval supplies arrived from all over the Northeast. In just over two months, the American shipbuilding effort produced one small galley constructed from timbers captured at St. Johns, eight new 54ft (16.5m) gondolas (or gunboats) (Figure 3:14), and four 72ft (22m) row galleys. Each completed hull was rowed to Fort Ticonderoga and fitted out with masts, sails and rigging, guns, and supplies. By early October 1776, the American fleet numbered 16 vessels.




Figure 3:13. View of a colonial-era sawmill (Courtesy of the National Archives of Canada, Rare Books Division).

Arnold's task was difficult, but he succeeded in carving a fleet out of the wilderness under the most challenging conditions. A silent partner to his success was Philip Schuyler, wealthy landowner, veteran of the French and Indian War, and commander of the American northern theater. Schuyler had supported the patriots' cause since the start of the war. In 1775 he had led the Northern Army prior to its ill-fated invasion of Canada, but poor health forced him to relinquish command to his subordinate, Richard Montgomery. In 1776, Schuyler played a pivotal role in supplying the forces on Lake Champlain by bringing in materials from the Hudson River valley and New England. To outfit the fleet, he stripped American vessels anchored in the Hudson, which the British navy had blocked from sailing. History has tended to overlook his achievements, but he performed miracles for the cause.



Figure 3:14. Photograph of *Philadelphia II*, the LCMM's replica of the 1776 Gunboat *Philadelphia* (LCMM Collection).

Schuyler's relationship with New Englanders and with the politically motivated General Gates, however, were poor, and Schuyler eventually offered his resignation on September 15, 1776. Schuyler's resignation was denied, and in 1777 he found himself again in charge of the Northern Army when General St. Clair abandoned Fort Ticonderoga to the advancing British. Rumors circulated that Schuyler had sold out to the British or was simply inept. He tendered his resignation again, and this time his nemesis, Horatio Gates, replaced him during the Saratoga campaign. Even then, Schuyler continued his efforts to supply the American army.

An assistant to Schuyler and another unsung hero of the early revolutionary years on Lake Champlain was Richard Varick of New York. Varick served as military secretary and was responsible for locating and procuring supplies and equipment for the Skenesborough shipbuilding project. Varick became a great friend of General Arnold, and in August 1780 he was appointed Arnold's aide-de-camp. After Arnold's treason at West Point in the summer of 1780, Varick fell under suspicion for his association with the general. A court of inquiry cleared him, but he nonetheless resigned from the army. In May 1781 General Washington selected Varick as his confidential secretary and laid to rest all doubts of Varick's loyalty. After the war, he became a leader in Federalist politics and served as mayor of New York City from 1789 to 1801.

The American Fleet

We are as well prepared for the enemy as our circumstances will allow. They will never

have it in their power to surprise us. The men are daily trained in the exercise of their guns. If powder was plenty, I would wish to have them fire at a mark with their great guns often. At present, we cannot afford it. (Benedict Arnold to General Horatio Gates, September 21, 1776 [Arnold 1776a])

By the autumn of 1776, the American navy on Lake Champlain was a combined fleet of captured and newly built ships (Table 3:1 and Figure 3:15). Under the command of General Benedict Arnold, the fleet was manned by volunteers and troops drafted from the Northern Army. Arnold, who had sought troops with some maritime experience, was not very pleased with his recruits. He wrote to General Horatio Gates, Commander of the Northern Department, "We have a wretched motley crew in the fleet, the marines the refuse of every regiment, and the seamen, few of them ever wet with salt water." Experienced sea officers, not tempted by the potential riches of privateering, were sent from the New England colonies to command the ships. Benjamin Rue, a twenty-five-year-old Pennsylvanian who had commanded a vessel on the St. Lawrence during the Canadian campaign, was given command of the gunboat *Philadelphia*.

Name of Vessel	Vessel Type	Armament
Royal Savage	Schooner	six 6-lb, four 4-lb, and 12 swivel guns
Revenge	Schooner	eight 4-lb and 10 swivel guns
Enterprise	Sloop	ten 4-lb and 12 swivel guns
Lee	Cutter	one 12-lb, one 9-lb, and four 4-lb, and 10 swivel guns
Trumbull	Galley	one 18-lb, one 12-lb, two 9-lb, and two 6-lb, two 4-lb, and 10 swivel guns
Washington	Galley	one 18-lb, three 12-lb, four 6-lb, and 10 swivel guns
Congress	Galley	two 18-lb, two 12-lb, four 6-lb, and 10 swivel guns
Philadelphia	Gondola (Gunboat)	one 12-lb and two 9-lb cannon
New York	Gondola (Gunboat)	one 9-lb and two 6-lb cannon
Jersey	Gondola (Gunboat)	one 12-lb and two 9-lb cannon
Connecticut	Gondola (Gunboat)	one 12-lb and two 9-lb cannon
Providence	Gondola (Gunboat)	three 9-lb cannon
New Haven	Gondola (Gunboat)	one 12-lb and two 9-lb cannon
Spitfire	Gondola (Gunboat)	three 9-lb cannon
Boston	Gondola (Gunboat)	one 12-lb and two 9-lb cannon
Total: 15 vessels		

Table 3:1. Details of the American fleet at the battle of Valcour Island (based on the Townsend Document).




Figure 3:15. Detail from *God Bless Our Arms* showing profiles of each vessel in the American Fleet (Courtesy of the Fort Ticonderoga Museum).

On October 6, General David Waterbury Jr., an experienced mariner from Connecticut, joined the fleet aboard the newly outfitted galley *Washington* as Arnold's second in command. Waterbury was not unfamiliar with the Champlain Valley; a soldier since the start of the war, he commanded the outpost at Skenesborough during the fleet's construction. Waterbury brought with him a letter from Gates, informing Arnold that the 200 experienced seamen promised from New York had not yet arrived and should not be expected. Arnold had to be content with the collection of ships and men already under his command. The sloop *Liberty*, though part of the fleet, was serving as a message and supply carrier between the fleet and Ticonderoga and was not involved at Valcour Island.

The British: Transporting Ships to an Inland Lake

When the British fleet arrived at the basin below Quebec in May 1776, it brought troops to reinforce Montreal and also signaled the end of any American invasion of Canada. Thus began a British counter-thrust into the colonies. The British anticipated that their 1776 campaign might take place "on the lakes," and prefabricated parts of gunboats from England were already arriving in Quebec.

British General Guy Carleton selected the outpost at St. John's as the center for the British shipbuilding effort. The series of rapids and shallows in the Richelieu River above [between St. John's and] Chambly, Quebec, created a formidable barrier for ships traveling from the St. Lawrence River to Lake Champlain. Naval Lieutenant John Schank, a man of great mechanical skill, was put in charge of the British effort and devised a way to overcome the region's topographical limitations. The British could have moved past the rapids and constructed a fleet from the forest as the Americans did at the southern end of the lake, but Schank realized that such an endeavor would require the entire campaign season. His solution was to transport all of Quebec's available vessels (in varying stages of completion) over or around the rapids.

The first vessel, the schooner *Maria*, was partially dismantled and dragged overland around the rapids. This arduous chore, however, expended too much time and manpower. A more successful solution was found when a second schooner, *Carleton*, was dismantled into large pieces and carried over the rapids on longboats. The gondola *Loyal Convert* came over the rapids as well, while the huge radeau *Thunderer* was built entirely at St. John's and launched there. Ten smaller gunboats were hauled around the rapids by wagon. The ship *Inflexible*, then in frames at Quebec, was also dismantled and carried over the rapids. Once the pieces of *Inflexible* reached St. John's, reassembly took only 28 days, but the wait for this large vessel postponed the sailing of the British fleet until early October. This delay later proved to be critical.

In addition to Lieutenant Schank, several other British officers played crucial roles in the fleet's construction. First and foremost was Governor General Guy Carleton. In 1775, Carleton was Governor of Quebec and commander of all British forces in Canada. He organized the successful defense of Quebec, and in 1776 he directed the offensive against the retreating American army and accompanied the British fleet on Lake Champlain. During the Battle of Valcour Island, Carleton, on board the flagship *Maria*, was noted for his cool composure. The Americans noted his humanity when General Waterbury and the crew from the captured *Washington* were brought aboard Carleton's

vessel: "As soon as the action was over, Sir Guy gave orders to the surgeons of his own troops to treat the wounded prisoners with the same care as they did his own" (Maguire 1978:147). Carleton's decision to break off the invasion in late October 1776 was not well received in England, and General John Burgoyne was appointed to command the invasion of 1777. Ironically, after the war, when Benedict Arnold, crippled by wounds suffered in the service of America, was presented to King George III, he was supported on the arm of his old adversary, Sir Guy Carleton (Maguire 1978:147).

Ably assisting Carleton was the British fleet commander on the St. Lawrence, Captain Charles Douglas. Under orders from Governor General Carleton to hasten the construction of a naval force to pursue the fleeing rebels, Douglas worked tirelessly throughout the summer of 1776 overseeing a small army of shipwrights, sailmakers, and other artisans, organizing supplies and vessels, reassigning officers and men from the regular navy, and drafting seamen from the transport service. By early October, he had assembled the largest naval force ever to sail on Lake Champlain. Douglas was rewarded the following year with a baronetcy.

Commanding the lake fleet was Captain Thomas Pringle. His performance during the battle provoked considerable controversy and initiated the action of three of his officers to publish a critical rebuttal of his official account of the engagement. Despite this blemish on his record, Pringle later rose to the rank of admiral.

The British Fleet

The British fleet on Lake Champlain (Table 3:2) was constructed for two purposes: 1) to overcome the American fleet then patrolling the lake, and 2) to escort and protect the army that was preparing to invade the colonies. The larger vessels were manned by Royal Navy officers and seamen from the St. Lawrence naval and transport ships, and the gunboats were manned by British and Hessian artillerymen. These professional forces were far superior to the untrained novices aboard the American fleet. Captain Pringle commanded from the deck of *Maria*, and General Carleton accompanied him on the same vessel.

Some 650 Native Americans supported the British fleet. Native Americans were important to both British and Americans as trading partners, as diplomats in frontier negotiations, and as military allies. Officially neutral, the Haudenosaunee (Six Nations) Confederacy was politically divided during the Revolution. Mohawk chief Joseph Brant actively urged alliance with the British, but the Oneidas and Tuscaroras aided Washington's troops. Whatever their allegiance, the collaboration of Native Americans often gave an army a psychological advantage over its enemies, who tended to remember previous encounters fearfully.

Name of Vessel	Vessel Type	Armament
Inflexible	Ship	eighteen 12-pounders
Carleton	Schooner	fourteen 6-pounders
Maria	Schooner	sixteen 6-pounders
Loyal Convert	Gondola	five 9-pounders
Thunderer	Radeau	six 24-pounders, eighteen 12-pounders
4 unnamed longboats	Longboat	(various, some sources cite two 2-pounders)
20-24 gunboats, listed below		(each had one gun from 6 to 24 pounds)

Baleine	Gunboat	
Blast	Gunboat	
Carcase	Gunboat	
Desparate	Gunboat	
Destruction	Gunboat	
Etna	Gunboat	
Firebrand	Gunboat	
Furious	Gunboat	
Infernal	Gunboat	
Invincible	Gunboat	
Pluto	Gunboat	
Renown	Gunboat	
Repulse	Gunboat	
Resolution	Gunboat	
Revenge	Gunboat	
Tartar	Gunboat	
Terrible	Gunboat	
Thunderbolt	Gunboat	
Vesuvius	Gunboat	
Total: 30–34 vessels		81–85 guns; firepower 1,023 lbs.

Table 3:2. Details of the British fleet at the Battle of Valcour Island.

Battle of Lake Champlain

The two fleets met at Valcour Island on October 11, 1776. The American fleet consisted of eight gondolas, three row galleys, two schooners, one sloop, one cutter and bateaux. The vessels in the British fleet were not only larger with better sailing characteristics, but they were also crewed by professional sailors under the command of skilled naval officers. The British force, under the direction of Captain Thomas Pringle and the overall command of Governor Guy Carleton, had almost twice the Americans' firepower in cannon.

American fleet commander Benedict Arnold selected the battle site. Lying about halfway between Crown Point and St. John's, Valcour Island provided the American fleet with both a natural defensive position and relief from the increasingly blustery autumn weather (Figure 3:16). Arnold's vessels sheltered to the west of the island, knowing that the British fleet would sail past on the east side. The Americans were both outgunned and outmanned in seamanship, and they hoped that the British vessels would have difficulty beating back against the wind after spotting the American line at anchor.

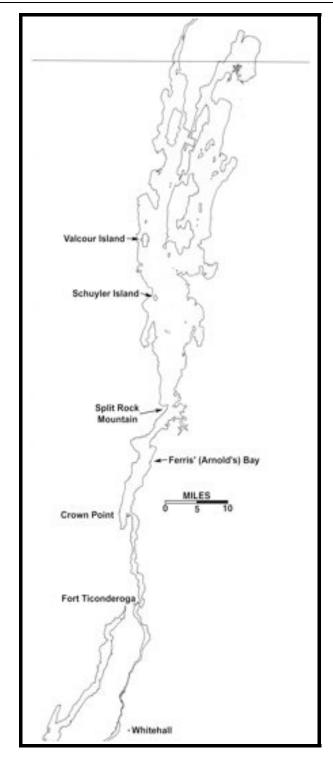


Figure 3:16. Map of Lake Champlain showing the key geographic feature in the Battle of Lake Champlain (by Adam Kane).

On the morning of October 11, the British ships sailed past the southern end of Valcour Island, then turned north against the wind as they approached to engage the American fleet. For the next several hours the British and American vessels fought an intense battle (Figure 3:17 through Figure 3:20).

Fortunately for the outmatched Americans, most of the large British vessels were unable to work far enough against the wind to engage them. Instead, the bulk of the fighting that day was undertaken by British gunboats that rowed within musket range of the American line. Both sides sustained significant casualties, and the American schooner *Royal Savage*, one of Arnold's largest vessels, ran aground on the southwestern corner of Valcour Island.

The battle halted at nightfall, and one hour after the fighting stopped the gunboat *Philadelphia* sank from damage suffered in the exchange of cannon fire. At dusk, Arnold called a council of war, and the American officers agreed to attempt an escape by rowing past the British. As the British burned *Royal Savage* and provided a distraction on the eastern side of the inlet, the American fleet rowed south to safety along the New York shoreline with oars muffled and a shrouded light in each vessel's stern. Remarkably, the fleet passed the British undetected, and by morning they reached Schuyler Island and halted to stop their leaks and mend their sails. Arnold had abandoned two weakened gunboats, *Spitfire* and *Jersey*, during the flight. One of these vessels, *Spitfire*, was located in 1997 by the LCMM's Lake Survey Project (Figure 3:21) (see Cohn and Kane 2002).

As Arnold and his fleet recovered at Schuyler Island, the sun rose over a British fleet that expected to complete a rapid and decisive victory at Valcour Island. They were mortified to discover that the Americans had slipped past their blockade and hastily set off in pursuit. As the British moved south, they overtook and claimed the abandoned gunboat *Jersey*, while *Spitfire* was already resting on the bottom of the lake.

The weary American crews, struggling against a southerly wind, rowed for their lives. On the morning of October 13, near Split Rock Mountain, the fresh British fleet caught up with the vessels that were straggling at the end of the American line. The British surrounded the row galley *Washington*, which was forced to surrender after taking several broadsides (Figure 3:22). The British pressed on in a running gun battle that threatened the row galley *Congress* and four lagging gunboats. Arnold, who was commanding *Congress*, ordered his men to run the five vessels aground in Ferris Bay, near Panton, Vermont. He and his marines ascended the bank and blew up the ships with their flags still flying to deny them to the British. Arnold, the ships' crews, and the local residents of Panton narrowly escaped overland to Mount Independence and Fort Ticonderoga.




Figure 3:17. Battle of Valcour Island, by Henry Gilder, circa 1776 (courtesy of Queen Elizabeth II).

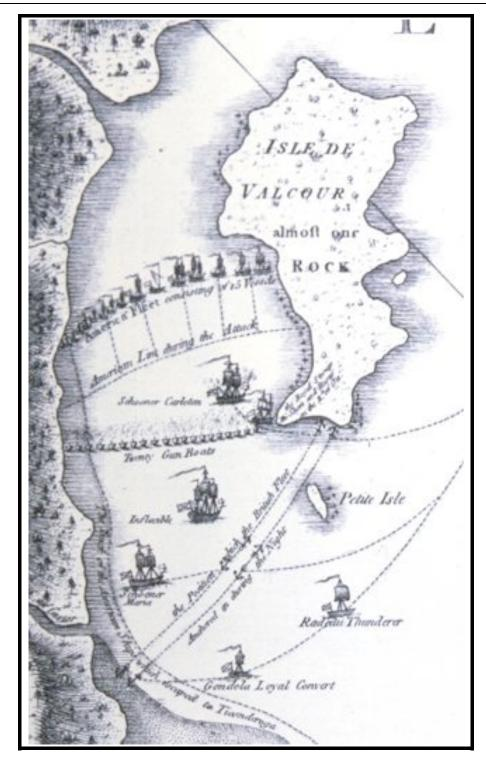


Figure 3:18. *The Attack and Defeat of the American Fleet...Upon Lake Champlain* by William Faden, 1776 (courtesy of the National Archives of Canada).




Figure 3:19. The American line of battle during the Battle of Valcour Island by Randle (courtesy of the National Archives of Canada).




Figure 3:20. The British line of battle during the Battle of Valcour Island by Randle (courtesy of the National Archives of Canada).

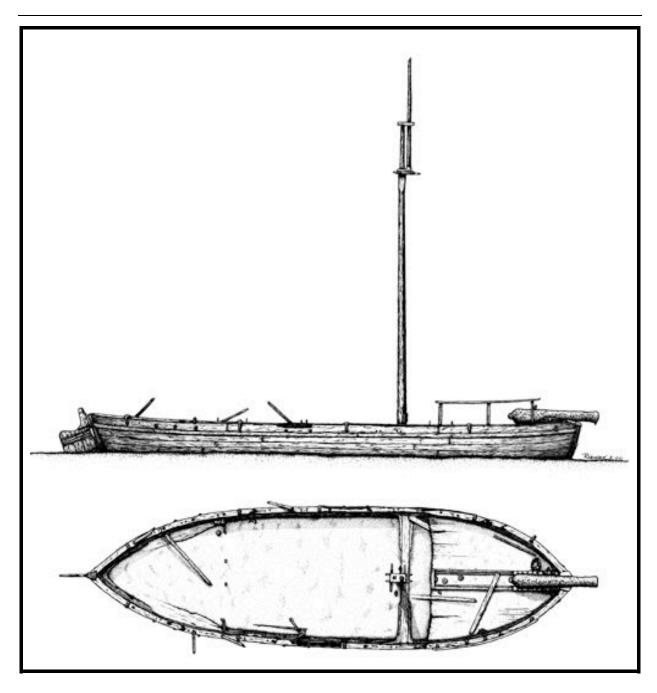


Figure 3:21. Preliminary profile and plan view of the gunboat *Spitfire* (LCMM Collection, drawn by David Robinson).




Figure 3:22. British depiction of the events of October 13, 1776 (Sayer and Bennett 1776).

Out of Arnold's fleet of 15 vessels, only four returned safely to Fort Ticonderoga. Meanwhile, the American troops at Fort Ticonderoga and Mount Independence worked feverishly to increase the strength of their fortifications. The local militia was called to arms, and by late October the American defensive lines were manned with more than 12,000 troops. Considering the strength of the rebel force, the lateness of the season, and a sense that they had already made sufficient gains in that year, the British decided to break off the campaign and return to Canada for the winter.

Tactically, the Battle of Valcour Island was a sound defeat that resulted in the Americans' loss of control of Lake Champlain. Strategically, however, it proved to be one of the most decisive engagements of the war. The presence of the American fleet on Lake Champlain in 1776 forced the British to delay their invasion long enough to build a flotilla that could challenge the enemy. The British fleet was certainly superior, but the 1776 campaign season was essentially over by the time the ships were built and the battle was won. The following year, the British invaded swiftly through the Champlain Valley, but they were surprised to find death and defeat at Saratoga. Arnold's brave little fleet had slowed the British invasion long enough to give the Americans time to amass a larger, stronger, and better-prepared rebel army, placing the 1776 naval contest on Lake Champlain at the heart of that victory.

Primary Accounts

Battle of Valcour Island: 11 October 1776

Contemporary correspondence, presented below, reveals some of the most vivid and instructive information about the Battle of Lake Champlain. Several participants from both sides provided eyewitness accounts of the encounter. Benedict Arnold wrote a letter to Philip Schuyler when he arrived at Schuyler's Island, 12 October 1776:

...[A]t eight o'clock the enemy's fleet...appeared off Cumberland Head. We immediately prepared to receive them. The gallies and Royal Savage were ordered under way, the rest of our fleet remained at anchor. At eleven o' clock they ran under the lee of Valcour and began the attack. At half-past twelve the engagement became general and very warm. Some of the enemy's ships and all their gondelos beat and rowed to within musket-shot of us. They continued a very hot fire with round and grape shot until five o'clock when they thought it proper to retire about six or seven hundred yards distance, and continued fire until dark.

The Congress and Washington have suffered greatly... The New York lost all her officers except her Captain. The Philadelphia was hulled in so many places that she sank about an hour after the engagement was over. The Congress received seven shot between wind and water; she was hulled a dozen times; had her mainmast wounded in two places and her yard in one. The Washington was hulled a number of times, her mainmast shot through... The whole killed and wounded amounted to about sixty... We suffered much from want of seamen and gunners. I was obliged myself to point most of the guns on board the Congress, which I believe I did with good execution (Arnold 1776b).

Sir Guy Carleton, on board Maria off Valcour Island, wrote a letter to General Burgoyne on 12 October 1776:

We found the Rebel fleet... behind the Island of Valcour apparently... unaprized either of our force or motions. One of their vessels perceived us only a little before we came abreast of the Island, and our van [advanced force] got to the southward of it in time enough to stop them just as they were making off. They then worked back into the narrow part of the passage between

the Island and main, where they anchored in a line. Their principal vessel, the Royal Savage, one of the first endeavoring to get out, in her confusion, upon finding our ships before her, ran upon the south end of the Island, and our gunboats got possession of her...

After we had, in this manner, got beyond the enemy and cut them off, the wind which had been favorable to bring us there— however entirely prevented our being able to bring our whole force to engage them, as we had a narrow passage to work up, ship by Ship, exposed to the fire of their whole line. The gunboats and Carleton only got up, and they sustained a very unequal cannonade of several hours, and were obliged to be ordered to fall back, upon finding that the rest of the fleet could not be brought up to support them (Carleton 1776a).

On the evening of October 11, General Carleton and Captain Pringle were fully convinced that they had the battered American fleet trapped within the confines of Valcour Bay. They planned to recommence action at dawn and were supremely confident of a decisive British victory. However, the morning mist burned off the lake on October 12 to reveal that the Americans were gone. During the night, Arnold and his captains had realized that they faced certain disaster if they remained to fight another day and consequently plotted a stealthy but daring retreat. As Arnold described in the above-mentioned, October 12 letter to Philip Schuyler:

On consulting with General Waterbury and Colonel Wigglesworth it was thought prudent to return to Crown Point, every vessel's ammunition being three-fourths spent, and the enemy greatly superior to us in ships and men. At seven o' clock... the Trumbull got under way; the gondelos and small vessels followed: and the Congress and Washington brought up the rear. The enemy did not attempt to molest us.

...On the whole I think we have had a very fortunate escape, and have great reason to return our humble thanks to Almighty God for preserving and delivering so many of us from our more than savage enemies (Arnold 1776b).

Under cover of darkness, the American vessels rowed quietly in single file between the British blockade and the New York shoreline. Guided only by a single shrouded lantern in the stern of each vessel, the Americans successfully crept past the unsuspecting British, who had not extended their line far enough to the west. The fleeing Americans rowed all night, then collected themselves at Schuyler Island much fatigued from the events of the previous 24 hours. The frustrated British shortly located the American fleet to their south, thanks to the sharp eyes of a lookout perched on a masthead, and immediately set sail for the chase.

Sir Guy Carleton described the action in the above-mentioned letter to General Burgoyne:

[On the night of 11 October] We then anchored in a line opposite the Rebels within the distance of Cannon shot, expecting in the morning to be able to engage them with our whole fleet, but, to our great mortification we perceived at day break [October 12], that they had found means to escape us unobserved by any of our guard boats or cruisers, thus an opportunity of destroying the whole rebel naval force, at one stroke, was lost, first by the impossibility of bringing all our vessels to action, and afterwards by the real diligence used by the enemy in getting away from us.

We have been attempting to get up with part of them, which is still in our sight, this morning, but the wind is blowing very strong from the southward we have been obliged to give over the chase for the present. The enemy has however been retarded as well as us (Carleton 1776a).

Splitting of a Cannon

One of the most catastrophic events during the battle was lost to historians until recently. In 1997 LCMM researchers located the Gunboat *Spitfire*, the last unaccounted for vessel from Benedict Arnold's Valcour Island fleet. When the gunboat was first located, its identity was not known and a new research effort was launched. This research lead LCMM historians to re-examine all known accounts of the Battle of Valcour Island and to search archives and libraries for new information. During this effort, historian George Quintal located a pension record for one of the American participants, Sergeant Jonas Holden. Sergeant Holden was born in 1751 in Groton, Massachusetts, and was a staunch patriot from the earliest days of the American Revolution. In 1775, he was a minuteman and participated in the battles of Concord and Bunker Hill.

In early 1776, Jonas volunteered to join the Northern Army and was sent to Lake Champlain. Along with his brother Sartell and his fellow townsman Lieutenant Thomas Rogers, he was assigned to the gunboat *New York*, one of the eight gunboats in the American fleet and the sister ship to both *Philadelphia* and *Spitfire*. Through his pension record, we learned that during the battle on October 11, one of the gunboat *New York's* cannon burst during firing, injuring sergeant Holden in the right arm and side. Holden recovered from these wounds and continued to fight for the American cause until the British surrender a Yorktown on October 19, 1781. He died at the age of 83 in Wallingford, Vermont. He and his wife Sarah were the parents of twelve children and have over 200 surviving descendants.

Jonas Holden's pension record also reveals that when *New York's* cannon burst causing his own wounds, the explosion killed Lieutenant Thomas Rogers. Although Arnold reported "the *New York* lost all her Officers except her Captain," the *New York* was the only gunboat to survive the battle. Sometime after his death, Lieutenant Rogers' wife, Molly, who was pregnant at the time of her husband's death, erected a marker in his memory the Fairview Cemetery in Westford, Massachusetts. The monument reads:

Memento mori
This Monoment is Erected
to the memory of Lieu^t Thomas
Rogers by M^{rs}: Molly his
Sorowfull widow He was
Killed by the splitting of
a Cannon on the Lake
Champlain on the 11th: day
of Oct^r 1776 in the Continental
Army in the serves of his
Country and in the
caus of Liberty
Aged 26 years and
9 months

Holden's pension record indicates that there is a strong potential that the cannon fragments found during the VBRP are from the Gunboat *New York* (see Chapter 5: Results of Investigations).

Southward Retreat: 12 October 1776

This day the wind at South, in the morning our Enemies appeared in sight. The General [Arnold] ordered that the whole fleet to get under way. The Enemy came hard against us so that we were obliged to leave three gondolas and make the best of our way with boats, two of which we destroyed and one of them the enemy made a prize of. The rest made their escape this day by rowing all night (Journal of Bayze Wells,12 October 1776 [Wells 1776]).

The American fleet arrived at Schuyler Island in the early-morning hours of October 12 and paused to make immediate necessary repairs. During their flight the night before, they had been forced to abandon two sinking gunboats. As the British appeared to the north, Arnold pressed his fleet south by sail and oar toward the protection of the guns of Fort Ticonderoga and Mount Independence.

Benedict Arnold wrote to Philip Schuyler from Fort Ticonderoga on 15 October 1776:

We remained no longer at Schuyler's Island than to stop our leaks and mend the sails of the *Washington*. At two o'clock, P.M., the 12th, weighed anchor with a fresh breeze to the southward. The enemy's fleet at the same time got underway; our gondola made a little way ahead. In the evening the wind moderated, and we made such progress that at six o'clock next morning we were about off Willsborough, twenty-eight miles from Crown Point. The enemies fleet were very little above Schuyler's Island; the wind breezed up to the southward, so that we gained very little by beating or rowing, at the same time the enemy took a fresh breeze from the northeast and by the time we had reached Split-rock, were alongside of us (Arnold 1776c).

Battle of Split Rock Mountain: 13 October 1776

The British vessels, better sailing ships and largely undamaged in the first day's fight, soon caught up with the galley *Washington* at the tail of the American line. Already heavily battered from the fight at Valcour Island, *Washington* took several British broadsides and then was forced to strike its colors and surrender, unfortunately with second-in-command General Waterbury aboard. Benjamin Rue and sixteen of his *Philadelphia* crewmen escaped from *Washington* in a bateau shortly before the galley's capture.

The crew of the galley *Lee* ran their vessel aground and escaped into the forest. The British quickly gained upon the galley *Congress* and four of the American gunboats, and for over two hours they engaged Arnold and his fleet in a running battle along the lake's eastern shore. Recognizing that his fleet could not prevail, Arnold took his flagship *Congress* and four gondolas into Ferris Bay and ordered the vessels run aground with flags still flying in defiance of the enemy. His marines scaled the steep bank and defended the ships until they could be destroyed. Arnold and his men gathered at the home of Peter Ferris, then marched through the woods to Chimney Point, where they were ferried across to Crown Point. The Ferris family, now refugees of the conflict, accompanied Arnold's men to the safety of the American fortifications. Pressing forward with his troops, Arnold arrived back at Fort Ticonderoga at 4:00 a.m. on October 14.

From Fort Ticonderoga, Benedict Arnold described what had happened in a letter to Philip Schuyler on 15 October 1776:

The Washington and Congress were in the rear, the rest of our fleet ahead, except for two gondolas sunk at Schuyler's Island. The Washington galley was in such shattered condition, and had so many men killed and wounded, she struck to the enemy after receiving a few broadsides. We were then attacked in the Congress galley by a ship mounting twelve eighteens, a schooner of fourteen sixes, and one of twelve sixes, two under our stern, and one on our broadside, within musket shot. They kept up an incessant fire on us for about five glasses [21/2 hours], with round and grapeshot which we returned as briskly. The sails, rigging, and hull of the Congress were shattered and torn to pieces, the First Lieutenant and three men killed, when to prevent her falling into the enemy's hands, who had seven sail around me, I ran her ashore in a small creek ten miles from Crown Point, on the east side, when after saving our small arms, I set her on fire with four gondolas with whose crew I reached Crown Point through the woods that evening (Arnold 1776c).

On board Maria on 14 October 1776 Sir Guy Carleton wrote a letter to Lt. General Burgoyne:

[On October 12] the wind sprung up fair and enabled us, after a long chase, Yesterday [October 13] to get up to the Rebels, and in our second action, we have been much more successful; only three of their Vessels...having escaped. Their second in command Mr. Waterbury struck to us in the *Washington* Galley, but Arnold run that he was on board of on shore, and set fire to her and several others of his Vessels... The rebels upon the approach of the shattered little remains of their fleet, set fire to all buildings in and about Crown Point, abandoning the place and retired precipitately to Ticonderoga.

This success cannot be deemed less than a complete victory; but considering it was obtained over the King's subjects, that, which in other circumstances ought to be a proper cause for public rejoicing, is, in these, matter only of great concern; and therefore though it may be right to communicate it to the Troops, yet, I dare say they think with me, that we should suppress all signs of triumph on this occasion (Carleton 1776b).

Four American vessels escaped the British pursuit: *Trumbull, Enterprise, Revenge,* and the gondola *New York*. When they reached Ticonderoga, *Liberty* was also there, in addition to *Gates,* the last row galley to be completed. These vessels could still assist in guarding the narrow lake channel, but the British were now unquestionably in command of the main lake.

Control of the Lake

It has pleased Providence to preserve General Arnold. Few men ever met with so many hair-breadth 'scapes in so short a space of time (Letter by Horatio Gates to Philip Schuyler, 15 October 1776 [Gates 1776]).

The 1776 battle for Lake Champlain was over. The British emerged in firm control of the waterway, while the Americans counted themselves fortunate still to have six ships afloat, four of which had participated in the fighting. Now relying on land fortifications at Fort Ticonderoga and Mount Independence, the Americans anticipated an imminent attack and called on the militia to confront the British army. The British, however, could not immediately follow up on their naval successes, since contrary lake winds prevented a rapid advance. When the winds finally cooperated and the British disembarked in sight of the fortifications, they realized that a long siege was in order. Facing the prompt onset of winter, Carleton decided that the campaign of 1776 was at an end. With surprise and relief, the Americans learned in early November that the British had abandoned Crown Point and returned to Canada for the winter.

Effects of the Battle of Valcour Island

That the Americans were strong enough to impose the capitulation of the British army at Saratoga was due to the invaluable year of delay secured by their little navy on Lake Champlain....The little American navy on Lake Champlain was wiped out, but never had any force, large or small, lived to better purpose or died more gloriously (Mahan 1969:25).

During the winter of 1776-1777, the Americans reduced their garrisons on Lake Champlain from nearly 13,000 to 2,500 men. Lieutenant Colonel Jeduthan Baldwin, a Massachusetts engineer, was entrusted with further strengthening the fortifications before the spring offensive. Already during the summer and fall of 1776, he had directed the refurbishing of the French Lines, erected a string of redoubts west of Ticonderoga, and had built Mount Hope to guard the portage to Lake George. On the Vermont shore the Americans had carved a large-scale fortification out of a 300-acre peninsula jutting northwards into the lake. Named Mount Independence, it featured a water battery, protective batteries, and a picket fort atop its highest height. Baldwin's troops lacked sufficient food and supplies for winter, but they used the ice as a platform to construct a the "Great Bridge" across the lake, linking Fort Ticonderoga and Mount Independence (Figure 3:23).



Figure 3:23. Detail of the Wintersmith Map showing the fortifications of Fort Ticonderoga and Mount Independence, including the Great Bridge which joined the two (Courtesy of the Fort Ticonderoga Museum).

In the spring of 1777, 8,000 British troops under the command of General John Burgoyne began the invasion of the colonies. They reached Ticonderoga and Mount Independence in late June, and at once began to haul cannon to the top of nearby

undefended Mount Defiance, which overlooked the American fortifications. Burgoyne had discovered the Achilles heel of the two forts. The American garrisons under General Arthur St. Clair had no choice but to evacuate their positions in the middle of the night on July 5 and 6.

The easy British success was short-lived. After chasing part of the fleeing American army to Skenesborough, and fighting with the American rear guard at Hubbardton, Burgoyne chose to proceed south overland through 26mi (42km) of swampy woodland. The retreating Americans destroyed supplies, felled trees, and burned bridges to slow the invaders. In August, a substantial British force in search of supplies suffered a crushing defeat at the Battle of Bennington. Burgoyne finally encountered the American Northern Army entrenched on Bemis Heights, 20mi (32km) north of his intended destination of Albany. His first serious battle with the Americans, the First Battle of Freeman's Farm, on September 19, further weakened British strength and morale.

On October 7, at the Second Battle of Freeman's Farm, while Gates occupied Bemis Heights, Arnold led a charge that rallied the American troops, and Burgoyne's once-proud army suffered its final defeat. With his options waning, and his escape route to the northward cut off by flanking Americans, General John Burgoyne was forced to surrender his army. Burgoyne himself was allowed to return home, where he was called upon to explain the reasons for the dire outcome of his expedition from Canada. Testifying on the decisive battle, he attributed the result directly to the actions of Benedict Arnold:

I have reason to believe my disappointment on that day proceeded from an uncommon circumstance in the conduct of the enemy. Mr. Gates, as I have been informed, had determined to receive the attack in his lines; Mr. Arnold, who commanded on the left, forseeing the danger of being turned, advanced without consultation with his general, and gave, instead of receiving battle. The stroke might have been fatal on his part if he failed. But ... had the other idea been pursued, I should in a few hours have gained a position, that in spite of the enemy's numbers, would have put them in my power (Burgoyne 1780).

Burgoyne's surrender at Saratoga on October 17, 1777 is generally regarded as the turning point in the war. The collapse of the British army along the Champlain-Hudson waterway encouraged France to enter the war as an American ally. More than five years would pass before peace was concluded, but it was now obvious that the British would be unable to hold the interior of the American continent.

CHAPTER IV: METHODOLOGY

SURVEY STANDARDS

The Valcour Bay Research Project was carried out according to the principles and standards established by the Secretary of the Interior's Standards and Guidelines (NPS 1983) and the New York Archaeological Council (1994). The Valcour Bay Research Project was conducted under a New York State Archaeological Permit (#AR9904) issued by the New York State Museum. The 2001 artifact raising was executed under a permit issued by the Naval Historical Center (LCMM-2001-001)

The methods and procedures used to document the site and artifacts are standards in the field. They can be found in any underwater archaeological manual (Anderson, Jr. 1988; Dean et al. 1995; Green 1990; Lipke et al. 1993; Steffy 1994). The archaeological conservation techniques are practiced by most archaeological conservators (Cronyn 1990; Hamilton 1996; Singley 1988). The methods and procedures employed during this project have been developed through the training and experience of the Lake Champlain Maritime Museum's staff over the past 15 years.

RESEARCH METHODOLOGY

Most terrestrial archaeological projects follow established methodologies; ones which have been tested and refined through the investigation of many sites. However, the submerged battlefield at Valcour Bay is a type of site for which there were no archaeological precedents from which to derive the methodology. To the authors' knowledge the study at Valcour Bay is the first systemic archaeological study of a submerged battlefield. Although the methodology that was eventually developed was inspired by the Phase I techniques developed for surveying terrestrial battlefields, the details of the VBRP methodology differ in many aspects.

The topography of Valcour Bay was the central factor in the development of survey techniques. The area of Valcour Bay investigated in the 1999 through 2002 field campaigns lies beneath 40ft to 50ft (12.2 to 15.2m) of cold, freshwater, with underwater visibility ranging from 5ft to 25ft (1.5 to 7.6m), depending on the complex interplay of the season, currents, and water temperatures. The bottom sediments are uniformly composed of a brownish-gray clayey silt. The landscape of Valcour Bay is generally a featureless plane of this loosely packed sediment. The only landmarks in the survey area were an occasion tree stump or branch, miscellaneous garbage, and fresh water mollusks. Without the use of a compass a diver can become disoriented within a matter of minutes.

The qualities of the bottom sediments are the most important characteristic of the site for several reasons. These sediments, which are anaerobic in nature and slightly basic in their composition, are the ideal environment for the preservation of submerged cultural resources. Nearly all types of artifacts recovered from Valcour Bay are extremely well preserved. This includes not just metallic artifacts, but also bone, wood, and leather materials. These same sediments, however, also create the single largest

difficulty in the survey: underwater visibility. The clayey silt is so loosely packed and fine-grained that with minimal disturbance it becomes suspended in the water column. Visibility can be reduced from 25ft (7.6m) to a few inches (<15cm) within moments. Once the particles become suspended they can take hours to settle out of the water column. Fortunately, Valcour Bay is often subject to significant lake currents, which can make diving more strenuous, but, when present, tend to clear out the suspended sediments.

With the bottom conditions in mind, a basic methodology was developed; one which could be implemented underwater in less that optimum conditions. In brief this methodology entailed dividing the bottomlands into 50ft by 50ft (232.3m²) areas. These "grids" were systematically inspected along transects spaced at 3ft (.91m) intervals. Crew members used metal detectors to locate buried metallic objects. When an artifact was located its provenience was recorded, and its location plotted on the site map. Although the methodological approach was simple and straightforward, implementing it underwater made the process much more challenging. Dive plans were commonly rehearsed on the surface because communication underwater is limited to hand signals and notes written on clipboards (Figure 4:24).

Over the three field seasons of the VBRP the methodology was refined, however, its essentials, described below, remain unchanged. The bottomlands were divided into 50ft by 50ft (232.3m²) grids, with 1½in (3.8cm) PVC grid posts marking each corner. The location of the muzzle cannon fragment (artifact 99-01) was used as the "zero point" for the survey grid. Initially, an east-west baseline was laid along the bottom, allowing researchers to place grid posts at 50ft (15.2m) intervals along it. With the grid posts along the baseline set, additional grid posts were built off of this baseline. This was accomplished by attaching measuring tapes to two grid posts 50ft (15.2m) apart and pulling the tapes from them; one 50ft (15.2m) either north or south, while the second tape formed the diagonal across the square to be laid out. This diagonal, which forms the hypotenuse of a right triangle, was pulled to a length of 70ft 8½in (21.9m). The point at which the corresponding measurements met on the two tapes was marked with a grid post. This technique is commonly used to lay out test units on terrestrial archaeological sites, albeit generally on a smaller scale.



Figure 4:24. Photograph of the 2000 survey crew "rehearsing" their dive on land before executing those same procedures underwater (LCMM Collection).

The area encompassed by the grid was surveyed via north-south oriented transects spaced 3ft (.91m) apart. The transects were laid out between 3ft (.91m) long transect posts made out of 1in (2.5cm) diameter PVC pipe. The transect posts were sunk approximately 2ft (.61m) into the bottom sediments at 3ft (.91m) intervals along the east-west axes of the gird squares. The transect tape was strung between a set of transect posts, giving the surveyor a visual reference by which to survey for metallic anomalies.

Divers searched for anomalies by using a hand-held metal detector. As the diver progressed along the transect tape, he or she passed the detector at least 2ft (.61m) to each side of the tape. This created a 1ft (.31m) overlap between transects and ensured thorough coverage of the site. Divers were urged to survey slowly and methodically, with complete coverage over the site being more valuable than the amount of area covered. When anomalies were found they were marked with a 1in (2.5cm) diameter PVC pipe, known as an "anomaly post", sunk into the bottom sediments next to the anomaly. The anomaly post had a letter written on it, which was used for recording the position of the anomaly and referring to it in the future. Figure 4:25, a handout given to VBRP divers, illustrates the survey methodology.

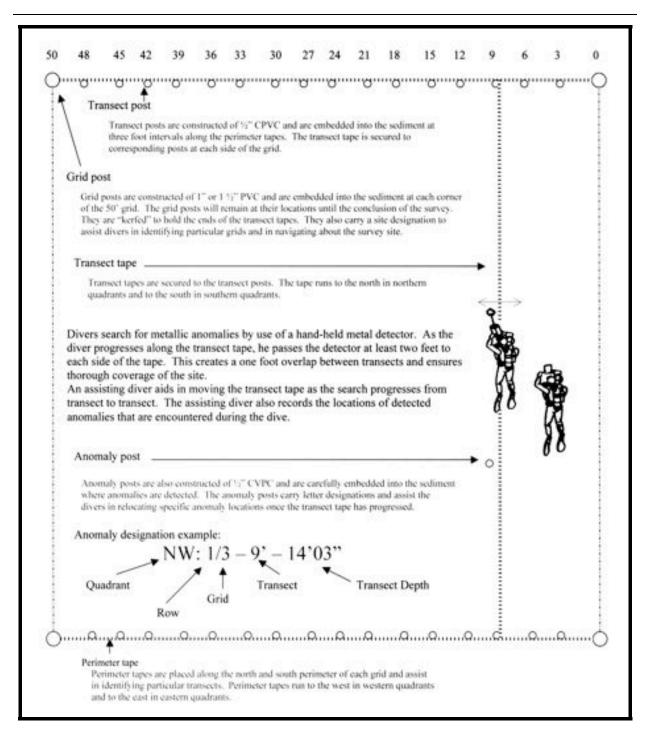


Figure 4:25. VBRP handout used to orient new divers to the methodology used to survey the submerged battlefield (by Edwin Scollon).

Surveying was typically conducted by a two-person buddy team, with the team members designated as either the surveyor or recorder. The surveyor operated the metal detector and dictated the pace of the survey, while the recorder preformed numerous tasks to ensure the efficiency of the survey. Typical tasks for the recorder included assisting in moving the transect tape as the search progressed from transect to transect, marking anomalies with the anomaly post, and recording the locations of anomalies found during the dive. Buddy teams were kept consistent as much as possible during the field operations because divers that worked together on multiple dives tended to survey more efficiently.

Using this system a team of two divers systematically surveyed transects within a grid. Typical bottom times were at least 30 minutes with a maximum bottom time of 45 minutes. In this period a team typically surveyed between three and six transects. Progress was slowed if the team found multiple anomalies, if currents were swift, or if visibility was poor.

When an anomaly was initially found the recorder noted its position and the team continued surveying on that transect. Anomalies were verified on subsequent dives as scheduling permitted. A single diver did this with a metal detector and a clipboard. The clipboard contained the locational information for each anomaly to be verified, and a space to write-up the results of the verification. Greater than fifty percent of the anomalies upon verification were determined to be modern trash related to recreational boating the area. Items such as bottle caps, pop-tops, and beer cans were collected by the diver and disposed of onshore.

When Revolutionary War era artifacts were located a variety of protocols were instituted. Artifacts deemed to be more commonplace, such as cannon balls, grape shot, and unidentified metal fragments, were verified on the bottom and reburied in their original location. More unusual artifacts, such as the cartridge box, sword fragment, bayonet, hand axe, and the smaller cannon fragment were either raised to the surface, documented, and immediately reburied in their original position on the lake bottom, or documented on the lake bottom and reburied in their original location. Larger cannon pieces, which would have required significant effort to raise, were recorded through video and measurements on the bottom.

At the end of each dive survey teams were required to fill out a survey log (Figure 4:26). This form detailed the activities undertaken during that dive, thus ensuring an appropriate level of documentation regarding each team's activities.

		ALCOUR BA	Y RESEARCH PROJECT	
DATE		LOG SHEET		
	no ference	NAME:		
	RS/PERSONN	EL PRESENT.		
WEATHER			UNDERWATER	VISHILITY;
	& TASKS CO	MPLETED:		
COMMENTS				
ANOMALIES TARGET	DETECTED: TRANSECT	DIEPTH	INVESTIGATION RESULT	
		1000000		
		-		
			and leaves are seen	
GRID:		PERIMET	ER TAPE DIRECTION	
				0
N				TRANSECT
•				TAPE DIRECTION
- 1				1

Figure 4:26. Survey Log form.

SAFETY CONSIDERATIONS

Safety was the first priority of the VBRP. No data is worth the risk of injury, which automatically defeats all educational and research goals. Throughout the VBRP safe scientific diving and work practices were conducted at all times following research and industry standards (Flemming and Max 1996; Miller 1991). The safety procedures followed during the survey were based on those used by the National Association of Underwater Instructors (NAUI). All the project members were certified divers from an internationally recognized scuba diver training organization. All LCMM staff members were certified in first aid and CPR. A dive master, who was equipped with a hand-held VHF marine radio, cell phone, first aid kit, and an oxygen kit, oversaw diving operations.

As in all diving activities, there are risks of an accident. All of the possible hazards were explained to the crew to protect the participating organizations and individuals. Each participant then signed a NAUI Waiver and Release Agreement Form, which are on file at the LCMM.

At the conclusion of every dive beyond the depth of 30ft (9m), divers observed a safety stop at 15ft (4.6m) for a minimum of 3 minutes. Each diver was required to surface with a minimum of 300psi (21 bar) in his or her primary scuba tank. At the conclusion of a diver's second dive of the day a 5-minute stop at 15ft (4.6m) was required. Each diver carried a back-up breathing system in the form of a pony bottle (Figure 4:27).



Figure 4:27. Diver wearing a pony bottle (photograph by Jerry Forkey).

PROJECT PERSONNEL

The Valcour Bay Research Project team consisted several dozen individuals, many of whom volunteered hundreds of hours of their time. These dedicated volunteers are mentioned in the acknowledgments of this report. The principal LCMM and VBRP survey team members consisted of nine personnel, all of whom contributed a wide range of skills and abilities to the project.

Matt Booth is 25-year veteran of the Plattsburgh City Police Department, retiring in February 2000 as the Chief of Police. He has 31 years diving experience in Lake Champlain, and has worked on underwater surveys of both the Valcour Battle site and the Battle of Plattsburgh, Cumberland Bay site. He has been a integral member of the VBRP since 2000.

Arthur B. Cohn has a B.A. in sociology from the University of Cincinnati in Cincinnati, Ohio, and a J.D. from Boston College Law School. Director of the Lake Champlain Maritime Museum and the Maritime Research Institute, he is the co-principal investigator for the VBRP. Cohn is a professional diver and has coordinated and participated in Lake Champlain's archaeological projects for the past twenty years. As the VBRP's co-principal investigator, Cohn organized and supervised much of the 2000, 2001, and 2002 survey, organized the 2001 artifact recovery, contributed to the survey's historical research, and oversaw the production of this report.

Christopher D. Fox is the Curator of the Fort Ticonderoga Museum. He is a volunteer member of the LCMM's Maritime Research Institute's dive team, participating in the 2001 and 2002 VBRP field seasons as an archaeologist. Fox has an extensive knowledge of eighteenth century military material culture, and has a B.A. in anthropology from the University of Michigan.

Adam I. Kane is a member of the Maritime Research Institute dive team. He participated in the 2000, 2001, and 2002 VBRP field seasons as an archaeologist, and contributed to, organized, edited, and finalized the project report. Kane has a B.A. in anthropology from Millersville University of Pennsylvania, and a M.A. in anthropology from the Nautical Archaeology Program at Texas A&M University.

Pierre A. LaRocque is a member of the Maritime Research Institute dive team. He participated in the 2000, 2001, and 2002 VBRP field seasons as an archaeologist, diverset, and boat captain. LaRocque is a dive instructor and has a B.A. in history from the University of Vermont.

Steven E. Nye has been a New York State Corrections Officer for the past 18 years. He has been participated in the VBRP as a diver, boat captain, and underwater photographer since 1999. He has been involved with the Plattsburgh YMCA scuba program since 1978.

Christopher R. Sabick is a member of the Maritime Research Institute dive team, and is the LCMM's Director of Conservation. He served as archaeologist in the 2001 and 2002 VBRP field season and contributed to the project report. He earned a B.A. in history and anthropology from Ball State University in Muncie, Indiana, and he is

completing a M.A. in anthropology from the Nautical Archaeology Program at Texas A&M University.

Ed Scollon studied management science at the State University of New York at Plattsburgh before becoming a New York State trooper in 1988. Scollon is a 13-year veteran of the New York State Police (NYSP) and a 12-year veteran of the NYSP Dive team. Scollon is the co-principal investigator for the VBRP. In this capacity his responsibilities include the management of a corps of volunteer divers, overseeing the survey, compiling daily and annual reports, educating area divers about protecting submerged cultural resources, and interpreting the VBRP to the public.

Erick Z. Tichonuk is a member of the Maritime Research Institute dive team, and is an LCMM educator. He participated in the 2001 and 2002 VBRP field season. Tichonuk is a dive instructor and has a B.A. in History from University of Vermont. He has been on the staff of the Lake Champlain Maritime Museum since 1985 and has participated in a number of the museum's archaeological projects.

CHAPTER V:RESULTS OF INVESTIGATIONS

1999 FIELD SEASON

In July 1999, Edwin Scollon, while diving recreationally in Valcour Bay, discovered a substantial section of a cannon. Upon making this discovery, Scollon sought the assistance and advice of Arthur Cohn, director of the Lake Champlain Maritime Museum. Cohn notified officials at the New York State Museum and the Naval Historical Center about the find, and discussions were started regarding the best method to preserve the artifact and to manage the battlefield in general. With the encouragement of Philip Lord at the NYSM and using the cannon discovery as the catalyst, Cohn and Scollon developed a methodological approach to systematically survey the submerged battlefield (see Chapter 4: Methodology). In September 1999, the Valcour Bay Research Project was formally begun with the issuance of a permit from the New York State Museum to collect and excavate archeological materials on state land. The permit (#AR9904) was held jointed by Cohn and Scollon (see Appendix 7).

The Valcour Bay Research Project was formed both as an archeological survey and as a means to address cultural resource management issues at Valcour Bay. The survey, conducted primarily through the support and cooperation of local volunteer sport divers, made participants aware of the archaeological permit process and the legislation that protects submerged cultural resources. Additionally, they were exposed to a management approach that fosters the long-term preservation of submerged cultural resources. This involvement was intended to foster a stewardship ethic in the local dive community.

In the 1999 field season the Lake Champlain Maritime Museum provided technical assistance and support, although museum conducted only a one-day site-assessment for the project. Survey operations in 1999 were modest. Remnant storm systems of hurricane *Floyd* arrived in mid-September; lake temperatures at Valcour Bay dropped from 68 F to 52 F (20 C to 11 C) in a two-day period. Volunteer diver involvement, a key component to the VBRP, was significantly hampered by the poor diving conditions. Between mid-September and the beginning of November, six survey grids were inspected for metallic anomalies and the cannon site was further investigated. A total of 85 dives by nine volunteer divers we conducted during the 1999 field season, with a total of 12 Revolutionary War-era artifacts located (Table 5:3).

Artifact No.	Date Located	Location	Description
99-01	15-Jul-99	SE:1/1-12-01' 02"	Cannon Muzzle
99-02	31-Aug-99	NE:1/2-05-05' 05"	Belt Ax
99-03	15-Sep-99	SW:1/1-20-02' 06"	6 Pound Round Shot
99-04	16-Sep-99	NW:1/1-36-40' 10"	Iron Fragment
99-05	16-Sep-99	NW:1/1-36-26' 05"	Cartridge Box
99-06	16-Sep-99	NW:1/1-30-35'11"	Iron Fragment
99-07	18-Sep-99	NW:1/1-13-35' 04"	Grapnel Anchor
99-08	26-Sep-99	NW:1/1-08-43' 09"	Iron Bracket
99-09	26-Sep-99	NW:1/1-08-43' 09"	Lead Plating
99-10	26-Sep-99	NW:1/1-08-43' 09"	Wood Fragment
99-11	27-Sep-99	NE:1/1-09-15' 06"	Bayonet
99-12	05-Oct-99	NW:2/1-36-35' 00"	Grape Shot

Table 5:3. Artifacts located during the 1999 field season of the Valcour Bay Research Project.

All artifacts found during 1999, with the exception of the cannon muzzle (99-01), were raised to the surface, photographed, sketched, and reburied in their original locations. Artifact provenience was recorded on the master survey map.

2000 FIELD SEASON

The 2000 field season began on March 21 and concluded on November 16; sixteen participants made 219 dives on the site during 54 days of surveying. Nineteen additional grid units (47,500ft² [4414.5m²]) were completed during fifty-four days of active survey, bringing the 1999 and 2000 survey total to 25 grid units, covering 62,500ft² (5808.5m²) of lakebed.

The field season was anchored by a one-week joint survey by LCMM archaeologists and VBRP volunteer divers between July 31 and August 4. The crew was housed in a camp owned by Dr. David McDowell in Peru, New York, overlooking Valcour Bay. The morning of July 31 was devoted to discussing survey objectives, survey operations, dive protocol, and safety issues. A "dry run" of the survey was simulated on the camp's lawn. This oriented the divers to the use of metal detectors and the survey's grid search pattern, an essential process given the limited ability to communicate while underwater. On-site survey operations commenced that afternoon.

The survey split into two teams with one group on *Terri Ann*, a 23ft (7m) fiberglass hull powerboat Captained by Pierre LaRocque, and the second group on *Northern Comfort*, a 26ft (7.9m) pontoon boat Captained by Steve Nye (Figure 5:28). Arthur Cohn served as diversater for the VBRP group and coordinated survey efforts throughout the week. Each group completed two grids of survey during a week hampered by severe weather. Doug Jones, owner of Champlain Dive Center, conducted underwater videographic documentation of the survey process. Jerry Forkey, a VBRP member, photographed survey activities that occurred on the surface.





Figure 5:28. VBRP survey vessels, *Terri Ann* (top) and *Northern Comfort* (bottom).

Ten artifacts were located during the 2000 survey. The most significant finds were a portion of a cannon carriage's left side and two additional cannon fragments. The carriage fragment (artifact 00-01) was discovered approximately 59ft (18m) southeast of the cannon muzzle. The first cannon fragment (artifact 00-04), which included portions of the cannon's cascabel and first reinforce, was located approximately 70ft (21.3m) southeast of the cannon's muzzle. This fragment was buried approximately 30in (76.2cm) below the lake sediments. The second fragment, which fit with the cascabel part, also contained part of the first reinforce (artifact 00-05). This fragment was found 86ft (26.2m) southeast of the muzzle, and was located below 18in (45.7cm) of sediment. All three of these artifacts were lifted from the site, and documented with photographs and video on the surface. In order to comply with the survey permit, the artifacts were redeposited to the site and buried in proximity to their original locations.

An archaeological placard was attached to the artifacts (Figure 5:29). Researchers hoped that attaching the placard might deter relic hunters from recovering the artifact in the unlikely event that they were discovered.

Survey operations concluded on November 16. Approximately 70% of the cannon was located, and ten additional Revolutionary War artifacts were found (Table 5:4).

research under a per State Education Law, or removal of objects state land without a p	h this research by avoiding	rk.
PERMIT NO.	EXPIRES ON	7

Figure 5:29. Photograph of an archaeological placard placed on the site.

Artifact No.	Date Located	Location	Description
00-01	19-Apr-00	SE:1/2-06-40' 06"	Carriage Fragment
00-02	20-Apr-00	SE:1/2-18-13' 04"	9 Pound Round Shot
00-03	25-Apr-00	SE:1/2-24-35' 10"	Iron Thimble
00-04	26-Apr-00	SE:1/2-24-35' 10"	Cannon Cascabel
00-05	2-Aug-00	SE:2/2-18-17' 00"	Cannon 1st Reinforce
00-06	16-Aug-00	SE:3/1-09-18' 10"	Sword Fragment
00-07	22-Sep-00	SW:3/1-12-16' 02"	Bar Shot
00-08	29-Sep-00	SW:4/1-39-34' 01"	Grape Shot
00-09	11-Oct-00	SE:4/1-03-30' 08"	Grape Shot
00-10	11-Oct-00	SE:4/1-12-26' 01"	Grape Shot

Table 5:4. Artifacts located during the 2000 field season of the Valcour Bay Research Project.

2001 ARTIFACT RECOVERY AND EXHIBIT

The 1999 and 2000 VBRP field season located 22 artifacts, comprising a significant collection of Revolutionary War artifacts. In the winter of 2000/2001 LCMM and VBRP personnel assessed the legal, political, and financial implications of recovering the artifacts, all of which still rested in Valcour Bay. VBRP team members decided that recovery and conservation would greatly add to the interpretation of the Battle of Valcour Island.

After LCMM and VBRP personnel agreed that raising was feasible, financial and permit issues became paramount. Initially LCMM researchers were unsure if the U.S. Navy or New York State actually held title to the artifacts. After discussions with officials at the Naval Historical Center and the New York State Museum, it was established that, although the artifacts rested on New York State lands, these military-related artifacts still were under the jurisdiction of the U.S. Navy.

On June 30, 2001 the LCMM, with the extraordinary support of numerous partners, successfully raised this newly found collection of artifacts (Figure 5:30). The raising coincided with the 225th anniversary of the battle and brought Senators Patrick Leahy and Hillary Clinton together to celebrate the extraordinary historical legacy contained under Lake Champlain. Partners in the recovery effort included the U.S. Coast Guard, Burlington Station and the Lake Champlain Transportation Company.




Figure 5:30. LCMM Director Arthur Cohn preparing to assist in the recovery of artifacts from Valcour Bay (photograph by Jerry Forkey).

The recovered artifacts were immediately put under the care of LCMM conservators and stabilized for their journey to the conservation lab at Basin Harbor, Vermont. The conservation process took approximately one year to complete. The conserved artifacts were displayed in a specially designed exhibit entitled "The Valcour Bay Research Project: Rediscovering a Moment in Time." Senator Patrick Leahy (D-VT) opened the exhibit on July 1, 2002 at the LCMM. After being displayed for the summer at the LCMM, the exhibit was moved to the Clinton County Historical Association (CCHA) in Plattsburgh, New York. The exhibit was formally opened on October 11, 2002, commemorating the 226th anniversary of the battle. The exhibit will be moved to the Navy Museum in Washington, DC, for an opening in the fall of 2003. Appendix 8 contains images of the exhibit panels.






Figure 5:31. Photographs of the Valcour cannon raising. Co-principal investigator Arthur Cohn addresses the crowd with Ed Scollon in the background (left). Senators Patrick Leahy (VT) and Hillary Clinton (NY) attended the event (photographs by Jerry Forkey).

2001 FIELD SEASON

The 2001 field season began on May 6 and concluded on October 15; a total of 28 participants made 215 dives during 28 days of fieldwork. Dive operations before the June 30 artifact recovery were focused on rigging the cannon fragments and relocating smaller artifacts. Survey operations were extremely limited after the events of September 11, 2001, because of the co-principal investigator New York State Trooper Edwin Scollon's increased law-enforcement duties. During 2001, 13 additional grid units (32,500ft² [3,020.5m²]) were surveyed. Two of these grid units were initially surveyed in 2000, and were resurveyed in 2001 as a survey check. At the end of the 2001 field season the total area surveyed between 1999 and 2001 amounted to 89,400ft² (8308.5m²).

The field season was anchored by a two-week joint survey by six LCMM archaeologists and 18 VBRP volunteers between August 20 and 31 (Figure 5:32). This survey was facilitated by a grant provided by the American Battlefield Protection Program of the National Park Service (No. GA-2255-01-008). As in the previous year, the crew was housed in a camp owned by Dr. David McDowell in Peru, New York. The morning of the first day of the survey was devoted reviewing survey objectives, survey operations, dive protocol, and safety issues. New volunteers were instructed in the use of metal detectors and the methodology employed for the underwater survey. On-site operations were initiated in the afternoon of August 20.

Survey operations were structured in a manner similar to the 2001 field season with the survey crew divided into two teams. Dive operations were staged from two vessels; one team used *Northern Comfort*, a 26ft (7.9m) pontoon boat captained by Steve Nye, while a second team was onboard *Terri Ann*, a 23ft (7m) Mako powerboat. A third vessel, a 12ft (3.7m) inflatable powerboat, was also employed as a tender. Diving conditions were ideal during the two weeks, with visibility averaging 20ft (6.1m) and water temperatures of approximately 65°F (18.3°C). The survey was facilitated by generally clear weather, with only minor disruptions due to afternoon thunderstorms.

During the 2001 survey operations seven Revolutionary War-era artifacts were located (Table 5:5). The most significant finds were three additional cannon fragments located 140 to 180ft (42.7 to 54.9m) northwest of the cannon's muzzle. These cannon fragments all originated from the upper half of the back portion of the gun.







Figure 5:32. Photographs of the 2001 VBRP survey (photographs by Jerry Forkey).

Artifact No.	Date Located	Location	Description
01-01	20-Aug-01	SE:1/2-24-46'10"	Lead Bushing
01-02	21-Aug-01	SE:2/2-45-19'06"	Sword
01-03	23-Aug-01	NW:2/3-18-12'00"	Cannon Fragment
01-04	23-Aug-01	NW:2/3-24-18'00"	Cannon Fragment
01-05	27-Aug-01	NW:2/3-43-28'00"	6 Pound Round Shot
01-06	27-Aug-01	SW:2/4-9-21'06"	Grape Shot
01-07	30-Aug-01	NW:1/4-15-27'00"	Cannon Fragment

Table 5:5. Artifacts located during the 2001 field season of the Valcour Bay Research Project.

During the 2001 field season two grid squares that were originally surveyed in 2000 were resurveyed. These grid squares encompassed an area of the lakebed believed to be a "dump zone", where debris was thrown out of *New York* immediately after the explosion. Due to the high concentration of artifacts located in this area in 2000 (5 artifacts, including 2 cannon fragments) the grid squares were selected for resurveyed to verify the presence/absence of additional artifacts. During this exercise two additional artifacts, a sword (artifact 01-02) and a lead bushing (artifact 01-01), were located. This unanticipated discovery lead researchers to stress to all survey participants the need to survey slowly and methodically, with thorough coverage valued more than area covered.

All artifacts discovered during the 2001 survey were left in their original locations on the lakebed. Several artifacts, such as the sword (artifact 01-01), the lead bushing (artifact 01-01), and a cannon fragment (artifact 01-03) were preliminarily documented by a diver on the bottom.

2002 FIELD SEASON

The 2002 field season began on April 22 and concluded on October 15; thirteen participants made 162 dives on the site during 28 days of surveying. Ten additional grid units (25,000ft² [2,322.6m²]) were completed bringing the 1999 through 2002 survey total to 46 grids, covering 125,000ft² [11,613m²]) of lakebed.

The field season was centered around a two-week joint survey by LCMM archaeologists and VBRP volunteer divers from August 19 through 23 and 26 through 30. The crew was housed in two locations; a cottage owned by Dr. David McDowell and a guesthouse owned by Chris Booth, both located in Peru, New York. The morning of the first day of field operations was devoted to reviewing survey objectives, survey operations, dive protocols, and safety issues. On site operations were begun that afternoon with one dive team preparing the site by setting up survey grids. The full dive team began surveying on August 20.

During the two-week field operation the survey team used three vessels. The main survey platform was *Great Republic*, a 30ft fiberglass hulled powerboat Captained by Richard Heilman. A secondary survey vessel, *Terri Ann*, captained by Pierre LaRocque was used on days when the survey team was too large to be accommodated on *Great Republic*. A third vessel, a 12ft (3.7m) inflatable powerboat, was employed as a tender. Diving conditions were ideal during the survey with visibility averaging 20ft (6.1m) and water temperatures of approximately 65 F (18 C). The survey was facilitated by clear warm weather.

Twenty-three artifacts were located during the 2002 survey. Nineteen of the artifacts were ordnance; the largest proportion of this class of artifact found to date during the survey. This pattern seems to be due to the progress of the survey away from the area where the gunboat *New York's* cannon exploded. The bottomlands away from this area are more typical of the scatter of ordnance to be expected along the entire American line.

The 2002 field season also saw the extension of the VBRP into two additional parts of the battlefield. These efforts were the outcome of the survey's expansion to include additional individuals interested in studying the underwater battlefield. One group of investigators focused on the western end of the American line, while the second began mapping the eastern end of the British line. These researchers used the same methodology described in Chapter 4. These investigations focused primarily on setting up grid systems during 2002, however, some surveying was begun. The surveying along the British line focused on the area where the schooner *Royal Savage* was known to have gone aground. Researchers located a number of artifacts in this area; an unexpected result given the extremely heavy artifact collecting activity that has occurred there for decades. The results of these investigations will be detailed in a future report.

Artifact No.	Date Located	Location	Description
02-01	22-May-02	SE:2/2-7-41'05"	4 Pound Round Shot
02-02	28-May-02	SE:2/2-20-21'03"	6 Pound Round Shot
02-03	21-Aug-02	NW:2/4-33-46'06"	Grenade
02-04	21-Aug-02	NW:2/4-36-22'00"	Grenade
02-05	22-Aug-02	NW:2/8-33-39'09"	Nail
02-06	23-Aug-02	NW:1/5-4-36'05"	4 Pound Round Shot
02-07	23-Aug-02	NW:1/8-12-49'06"	Grape Shot
02-08	23-Aug-02	NW:1/8-15-31'03"	Swivel Shot
02-09	24-Aug-02	NW:1/9-1-3'09"	Nail
02-10	26-Aug-02	NW:1/7-12-30'02"	Grape Shot
02-11	26-Aug-02	NW:1/7-20-4'00"	Grape Shot
02-12	27-Aug-02	NW:1/7-33-16'08"	Musket Ball
02-13	29-Aug-02	NW:2/7-36-25'00"	Tin Fragment
02-14	29-Aug-02	NW:2/7-43-8'08"	Copper Fragment
02-15	30-Aug-02	NW:2/6-27-40'03"	Lead Pellet
02-16	3-Sep-02	NW:2/6-33-26'10"	Grape Shot
02-17	3-Sep-02	NW:2/6-38-35'02"	Grape Shot
02-18	3-Sep-02	NW:2/6-42-6'08"	Grape Shot
02-19	6-Sep-02	NW:1/6-6-42'06"	Musket Ball
02-20	11-Sep-02	NW:1/6-35-8'03"	Mortar Fragment
02-21	12-Sep-02	NW:1/6-39-35'05"	Musket Ball
02-22	12-Sep-02	NW:1/6-39-46'04"	Grape Shot
02-23	12-Sep-02	NW:1/6-43-38'11"	Lead Pellet

Table 5:6. Artifacts located during the 2002 field season of the Valcour Bay Research Project.

1999 N2W8 N2W7 N2W4 N2W2 N2W6 N2W5 N2W3 N2W1 N2 N2E1 N2E2 N2E3 2000 NW:2/1 NW:2/7 NW:2/6 NW:2/5 NW:2/4 NW:2/3 NW:2/2 NE:2/1 NE:2/2 NE:2/3 NW:2/8 2001 2002 N1W7 N1W5 N1W4 N1W2 N1W1 N1 N1E1 N1W8 N1W6 N1W3 N1E2 N1E3 NW:1/8 NW:1/7 NW:1/6 NW:1/5 NW:1/4 NW:1/3 NW:1/2 NW:1/1 NE:1/1 NE:1/2 NE:1/3 W3 W2 W1 W7 W5 W4 W8 W6 E1 E2 E3 SW:1/8 SW:1/7 SW:1/6 SW:1/5 SW:1/4 SW:1/3 SW:1/2 SW:1/1 SE:1/1 SE:1/2 SE:1/3 S1W4 S1W3 S1W2 S1W1 S1 S1E1 S1W8 S1W7 S1W6 S1W5 S1E2 S1E3 SW:2/8 SW:2/7 SW:2/6 SW:2/5 SW:2/4 SW:2/3 SW:2/2 SW:2/1 SE:2/1 SE:2/2 SE:2/3 S2W5 S2W4 S2W3 S2W2 S2W1 S2 S2E1 S2W8 S2W7 S2W6 S2E2 S2E3 SW:3/6 SW:3/5 SW:3/4 SW:3/3 SW:3/2 SW:3/1 SE:3/1 SE:3/2 SE:3/3 SW:3/8 SW:3/7 S3W7 S3W4 s3W3 S3W1 S3 S3E1 S3W8 S3W6 S3W5 S3W2 S3E2 S3E3 SW:4/8 SW:4/6 SW:4/5 SW:4/4 SW:4/3 SW:4/2 SW:4/1 SE:4/1 SE:4/2 SW:4/7 SE:4/3 Magnetic North

Survey Site Schematic: 1999-2002

Figure 5:33. Map showing the grid squares surveyed during each year of the VBRP (by Edwin Scollon).

COORDINATE OBSERVATIONS

In 2001 and 2002 the VBRP was fortunate to have the assistance of Richard Bennett, a Public Lands Surveyor Examiner from the State of New York's Office of General Services. His surveying expertise allowed researchers to assign accurate locational information to five points within the survey grid in 2001 and 17 points in 2002.

GPS observations were taken at pre-determined locations within the survey grid in order to determine coordinate values for those points. Points were located by a diver on the bottom towing a dive float. Once at a pre-determined grid location, the diver pulled the buoy line taught, thereby removing any slack in the line. At this time a survey crew in an inflatable motorboat recorded the position of the dive flag with a Trimble GeoExplorer 3 code receiver and Trimble Pathfinder Office Software V.2.8 (Figure 5:34). Observations of points were taken by collecting code positions at one-second epochs with the handheld GPS receiver positioned over a dive buoy at the surface of the lake. Data was collected for about 30 seconds until the boat drifted away from the buoy. After the observations were completed, the boat returned to the buoy and one of the observers tugged on the buoy rope, signaling the diver that the observations were complete. The diver then moved to the next location and the procedure was repeated until all positions were observed.



Figure 5:34. Surveyor taking GPS readings on the dive flag located just below him (photograph by Jerry Forkey).

After recording the information in the field, the uncorrected code observation data was downloaded to a PC and post-processed using data obtained via the Internet from a base station operated by the Vermont Agency of Transportation located at the Vermont State Capital. Due to a southerly wind moving the boat in a northerly direction off of the buoy, only the first half of the observations were used most of the time. The equipment used is specified to give results in the one-meter range.

This methodology was used during both the 2001 and 2002 field seasons. The coordinates recorded in 2001 were located exclusively within the original VBRP survey area. However, in 2002, with the expansion of the survey area into three locations (see page 78), coordinate information was recorded at all three sites. The resulting information is presented in Figure 5:35, Figure 5:36, and Figure 5:37.

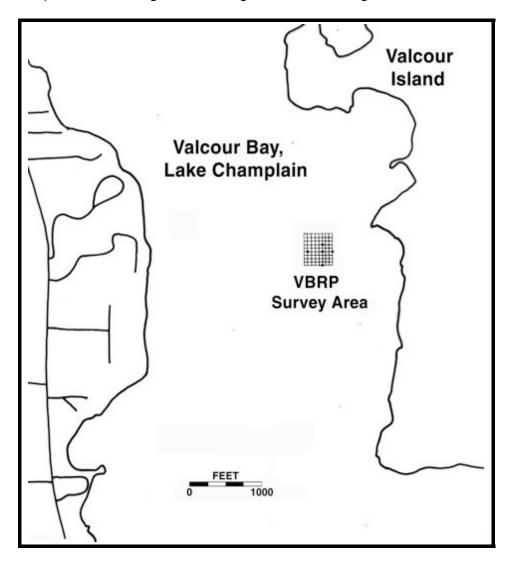


Figure 5:35. Map showing the VBRP survey area. The dots within the grid indicate grid axes where locational data was recorded in 2001 (courtesy of R. Bennett, NYOGS).

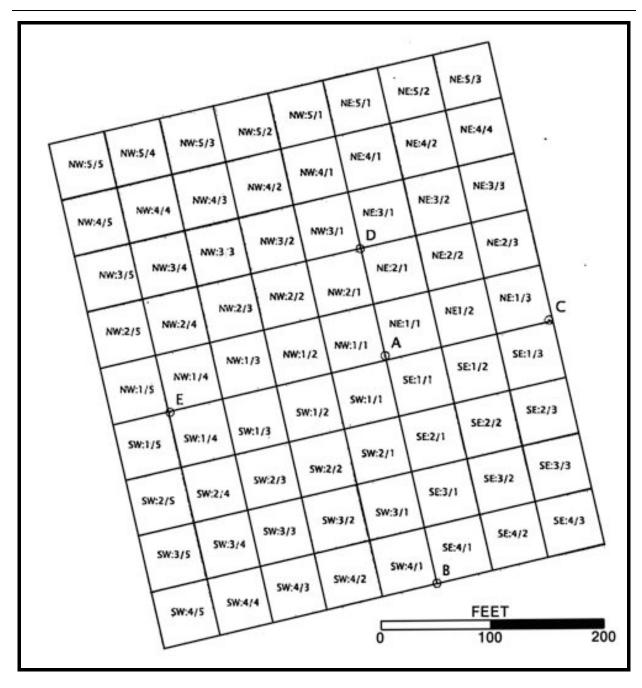


Figure 5:36. Detail of the VBRP survey grids showing the locations of grid axes where locational data was recorded in 2001 (courtesy of Richard Bennett, NYOGS).

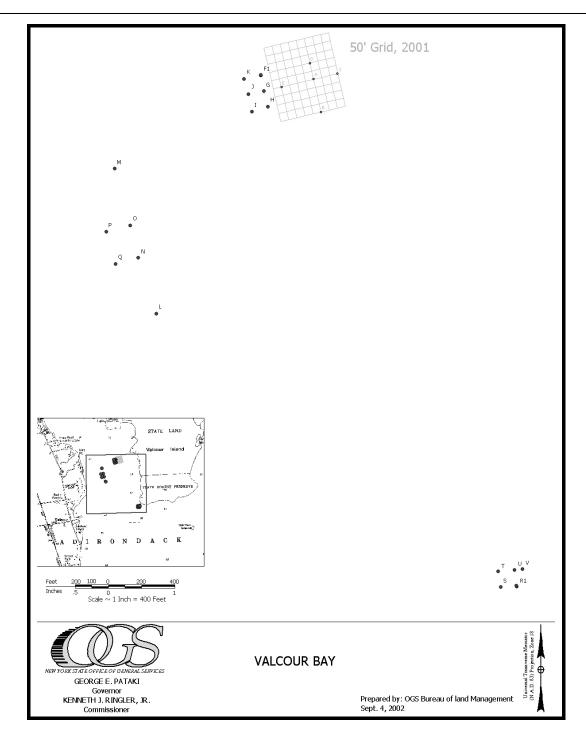


Figure 5:37. Map showing the locations of the points recorded in 2002. The grid in the upper right is the original survey area, while the six points in the middle left represent the western side of the American line, and the lower right points represent the eastern end of the British line (courtesy of Richard Bennett, NYOGS).

ARTIFACT DESCRIPTIONS

Though Valcour Bay has been the site of artifact collecting for several decades, the VBRP has located a number of Revolutionary War artifacts. Since 1999, 52 artifacts have been found, 23 of which have been recovered and underwent conservation during the winter of 2001/2002. The Valcour artifact collection consists of items as commonplace as iron shot, and as exceptional as the remains of a burst cannon. Each of these items and their provenience can lead to a better understanding of the events of the Battle of Valcour Island. For this analysis the artifact collection was broken down into six categories: 1) Cannon Fragments, 2) Carriage Fragments, 3) Ordnance, 4) Personal Armament, 5) Vessel Equipment, and 6) Unidentified Debris.

The description of each artifact is divided into two sections: an information summary and a textual description. Within the artifact summary, the Conservation Technique used is cited as a number. This number corresponds to a method described in Appendix 10.

Cannon Fragments

Artifact 99-01: Muzzle Fragment with Trunnion

Artifact 99-01 Summary

Found: 7/15/1999

Location: SE: 1/1 12ft - 1ft 2in

Recovered: 7/2001

Conservation Technique: 1

Conservation Completed: 6/15/2002 Current Disposition: Displayed in exhibit

Artifact 99-01 is the muzzle portion of a cast iron 6-pound cannon that burst during the Battle of Valcour Island (Figure 5:38). Artifact 99-01 was recovered during the 2001 field season. This fragment is associated with artifacts 00-04, 00-05, 01-03, 01-04, and 01-07; all are other pieces of the cannon, which in total account for approximately 80% of the weapon. The muzzle portion is 39in (152cm) long and contains a portion of the second reinforce, chase, muzzle, and right trunnion. At the broken end the barrel is 11in (28cm) in diameter, tapering to 7in (18cm) before swelling to 9in (23cm) at the muzzle of the gun. The walls of the cast iron gun are $3\frac{1}{2}$ in (9cm) thick. The bore is also $3\frac{1}{2}$ in (9cm) in diameter. This diameter corresponds with bore measurement given for six-pounders in eighteenth century sources (McConnell 1988: 87).

Only the right trunnion remains intact on the muzzle fragment, though the base of the left one is present. The trunnion is $3\frac{1}{2}$ in (9cm) in diameter, tapering to 3in (7.6cm). There appears to be a mark on the end of the trunnion, however, the details of the marking are not preserved well (Figure 5:39). One clearly legible marking is present on this cannon fragment. On the vertical face of the muzzle is written "N° XII" (Figure 5:40).

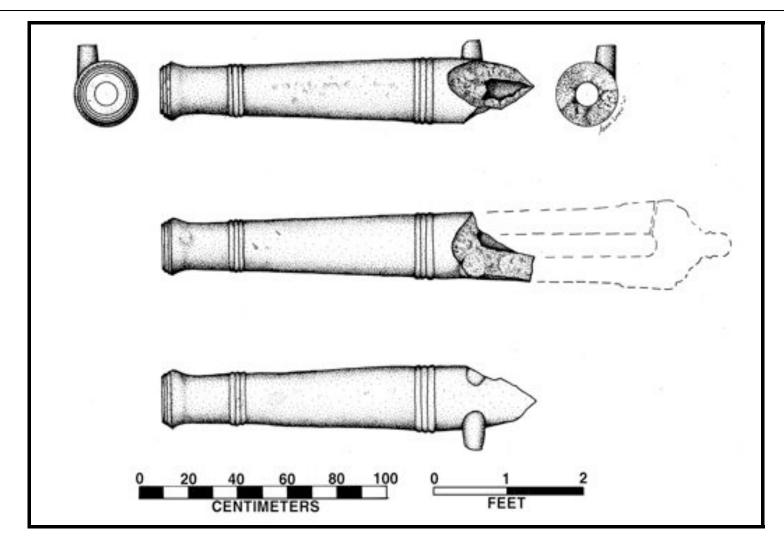


Figure 5:38. Drawing showing the cannon muzzle (99-01) (LCMM Collection, drawn by Gordon Cawood, inked by Adam Loven).



Figure 5:39. Detail of the cannon trunnion (LCMM Collection, photograph by Adam Kane).

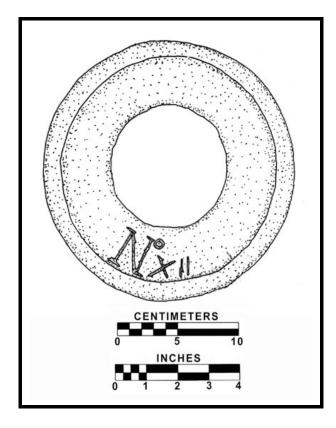


Figure 5:40. Detail of the cannon muzzle, showing the markings (LCMM Collection, drawn by Adam Kane).

Artifact 00-04: Breech Fragment with Cascabel

Artifact 00-04 Summary

Found: 4/26/2000

Location: SE: 1/2 24ft - 35ft 10in

Recovered: 7/2001

Conservation Technique: 1

Conservation Completed: 6/15/2002 Current Disposition: Displayed in exhibit

Artifact 00-04 is a wedge shaped portion of the breech from the burst cannon (Figure 5:41). Artifact 00-04 was recovered during the 2001 field season. The fragment is from the lower right section of the barrel, it measures 25in (63cm) in length. The cascabel is also present. The maximum diameter of the barrel is 12¾in (32.5cm) with the thickness of the gun walls reaching 6in (15cm). This cannon fragment also contains the end of the bore, which is slightly rounded.

Artifact 00-05: Barrel Fragment

Artifact 00-05 Summary

Found: 8/02/2000

Location: SE: 2/2 18ft – 17ft

Recovered: 7/2001

Conservation Technique: 1

Conservation Completed: 6/15/2002 Current Disposition: Displayed in exhibit

This fragment of the burst 6-pound cannon is from the left side of the first reinforce and a portion of the breech (Figure 5:41). Artifact 00-05 was recovered during the 2001 field season. The fractured side of this piece is 10½in (27cm) wide and 16in (41cm) long. This portion also contains the end of the bore.

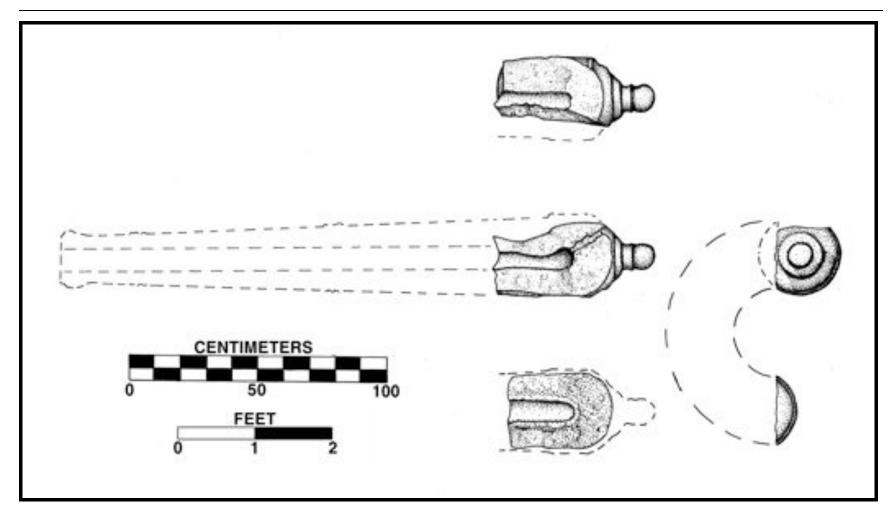


Figure 5:41. Scale drawing showing cannon fragments 00-04 and 00-05 (LCMM Collection, drawn by Gordon Cawood, inked by Adam Loven).

Artifact 01-03: Barrel Fragment

Artifact 01-03 Summary

Found: 8/23/2001

Location: NW: 2/3 18ft – 12ft

Recovered: Proposed for spring/summer 2003

Conservation Technique: NA Conservation Completed: NA

Current Disposition: Bottom of Valcour Bay

Artifact 01-03 is another barrel fragment containing portions of the first and second reinforce (Figure 5:42). It measures 16½ in (42cm) long and 9½ in (24cm) wide. It appears that this fragment fits together with artifact 01-04 which was found nearby.

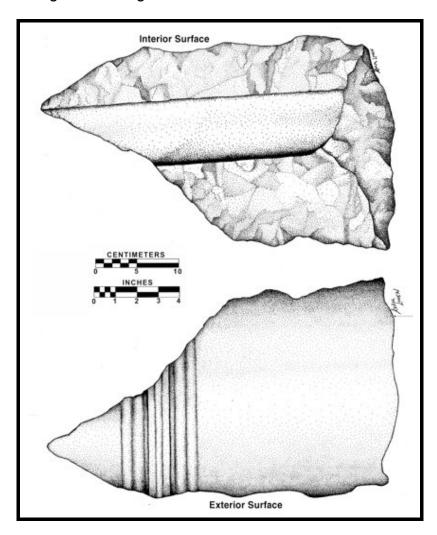


Figure 5:42. Preliminary drawing of cannon fragment 01-03 (LCMM Collection, drawn by Christopher Fox, inked by Adam Loven).

Artifact 01-04: Fragment with Vent Field

Artifact 01-04 Summary

Found: 8/23/2001

Location: NW: 2/3 24ft - 18ft

Recovered: Proposed for spring/summer 2003

Conservation Technique: NA Conservation Completed: NA

Current Disposition: Bottom of Valcour Bay

This portion of the burst gun is $17\frac{1}{4}$ in (43.8cm) long, $10\frac{1}{2}$ in wide at the muzzle end, tapering to $7\frac{3}{4}$ in (19.7cm) on the breech end. It contains the vent field and portions of the base ring and vent field rings. The vent is a simple angled hole into the bore of the gun that measures $\frac{3}{6}$ in (.9cm) in diameter.

Artifact 01-07: Barrel Fragment

Artifact 01-07 Summary

Found: 8/30/2001

Location: NW: 1/4 15ft – 27ft

Recovered: Proposed for spring/summer 2003

Conservation Technique: NA Conservation Completed: NA

Current Disposition: Bottom of Valcour Bay

Artifact 01-07 is the sixth fragment of the six-pound cannon that has been found. This piece contains portions of the first and second reinforce. This artifact is 18½in (47cm) long and 10½in (26.7cm) at its widest point. This artifact has not been documented in detail.

Cannon Assemblage Conclusion

The six fragments of the burst six-pounder represent 80 to 90% of the gun. The only major missing element is the left trunnion. The cast iron of all of the fragments is well preserved with only minimal corrosion. Many of the cannon's surface details were preserved by a dense layer of sediment adhering to the metal of the gun.

Initial research into the history of the cannon has proven challenging. Without the cartouche found on many cannon it is difficult to verify the country of origin or its age. However, the lack of a cartouche and of any broad arrows does indicate that the cannon is not of British origin, as British armaments tend to be well marked. Two cannon from the American Fleet are currently displayed in Whitehall, New York. Both of these cannon are British, and both have cartouches and broad arrows.

Comparison with other Revolutionary War cannon located throughout the Champlain Valley suggests that the gun may be of Swedish manufacture. The arrangement of the reinforcement rings and the generally utilitarian nature of the casting are very similar to the guns recovered from the gunboat *Philadelphia*. Research revealed that *Philadelphia*'s guns were manufactured in Sweden during the late seventeenth century (Bratten 1997:180-184). These characteristics were also found on several Swedish cannon in the collection of the Fort Ticonderoga Museum. Research into the origin of the weapon is ongoing; it is anticipated that future reports on the VBRP will update the status of research into the cannon's origin.

Carriage Fragments

Artifact 99-08: Iron Bracket

Artifact 99-08 Summary

Found: 9/26/1999

Location: NW: 1/1 8ft – 43ft 9in

Recovered: 7/2001

Conservation Technique: 1

Conservation Completed: 8/23/2001 Current Disposition: Displayed in exhibit

Artifact 99-08 is an arched iron bracket from a cannon carriage (Figure 5:43). This bracket almost certainly originated from the carriage that held the burst cannon from *New York*. This bracket sat between the trunnion of the gun and the wood of the carriage. The artifact is 7½in (18.4cm) long and 2¾ (7cm) wide and the metal is ¾in (1.9cm) thick. The trunnion arch is 1¾in (4.4cm) deep. Several small iron spikes pass through the horizontal flanges on either side of the trunnion arch. These held the bracket down onto the carriage assembly. A small filler piece of wood (99-10) was found concreted to one of these flanges.

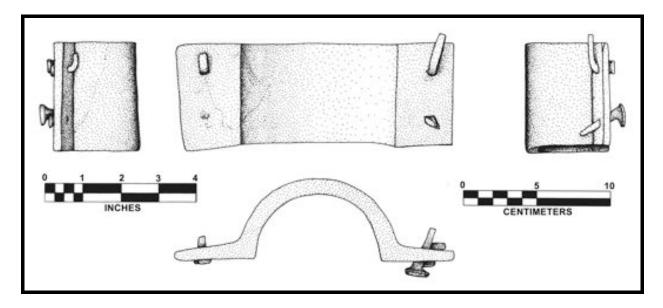


Figure 5:43. Scale drawing of artifact 99-08, an iron bracket from the cannon carriage (LCMM Collection, drawn by Adam Loven).

Artifact 99-09: Lead Bushing

Artifact 99-09 Summary

Found: 9/26/1999

Location: NW: 1/1 8ft – 43ft 9in

Recovered: 7/2001

Conservation Technique: 2

Conservation Completed: 12/15/2002 Current Disposition: Displayed in exhibit

Artifact 99-09 is lead sheeting folded over several times and moulded into the shape of a "C" (Figure 5:44). This artifact appears to be part of the carriage from the cannon that burst. The shape of the lead indicates that it was used as a bushing between the cannon trunnion and carriage. This suggests that the carriage was designed to hold a larger cannon, but was pressed into service for the six-pounder. The artifact's close association with items 99-08 and 99-10 support the theory that these are all part of a gun carriage assembly. This object is almost identical to 01-01.

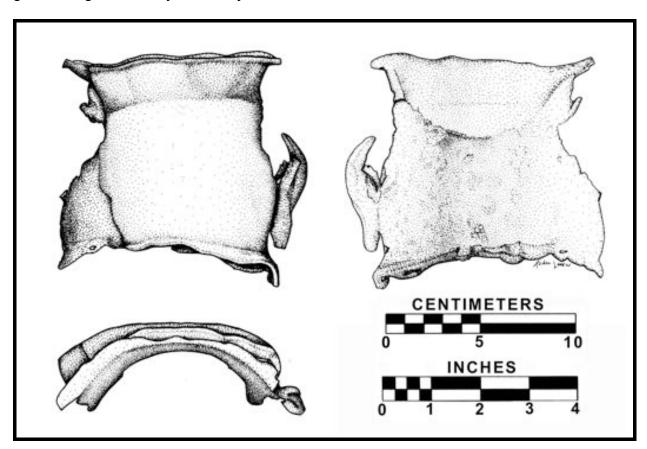


Figure 5:44. Scale drawing of artifact 99-09, a lead bushing (LCMM Collection, drawn by Adam Loven).

Artifact 99-10: Wood Fragment

Artifact 99-10 Summary Found: 9/26/1999

Location: NW: 1/1 8ft - 43ft 9in

Recovered: 7/2001

Conservation Technique: 4

Conservation Completed: 2/6/2002 Current Disposition: Displayed in exhibit

Artifact 99-10 is a fragment of wood from the cannon's carriage (Figure 5:45). The artifact is 11½in (29.2cm) long 2¼in (5.7cm) wide and 1½in (3.8cm) thick. One rounded surface of the artifact suggests that it too was part of the carriage/trunnion junction. The shape of this surface fits around the trunnion arch of artifact 99-08.

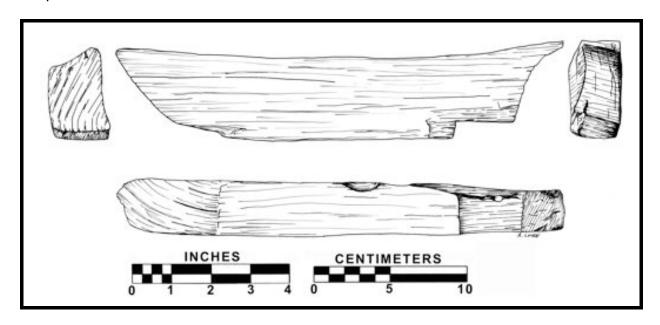


Figure 5:45. Scale drawing of artifact 99-10, a wood fragment from the carriage (LCMM, Collection, drawn by Adam Loven).

Artifact 00-01: Wood and Iron Carriage Fragment

Artifact 00-01 Summary

Found: 4/19/2000

Location: SE: 1/2 6ft – 40ft 6in

Recovered: 7/2001

Conservation Technique: 4

Conservation Completed: Completion expected in 7/2003

Current Disposition: Displayed in exhibit

This artifact is a portion of the left cheek of a gun carriage with remains of three timbers connected by large wrought iron through bolts, a iron ring that was a part of the gun tackle, and the capsquare that held the gun onto the carriage (Figure 5:46). This artifact is 38in (96.5cm) long, 18in (45.7cm) wide, and 3in (7.6cm) thick. The outward bend of the through bolts indicates that this portion of the carriage was bent violently out and downward before it detached from the rest of the carriage and the cannon.

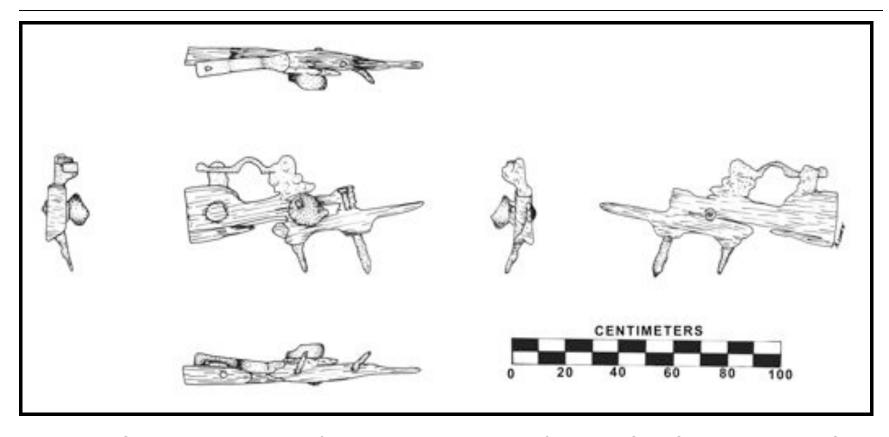


Figure 5:46. Scale drawing showing artifact 00-01, a cannon carriage fragment (LCMM Collection, drawn by Gordon Cawood, inked by Adam Loven).

Artifact 01-01: Lead Bushing

Artifact 01-01 Summary

Found: 8/20/2001

Location: SE: 1/2 24ft – 46ft 10in

Recovered: Proposed for spring/summer 2003

Conservation Technique: NA Conservation Completed: NA

Current Disposition: Bottom of Valcour Bay

Artifact 01-01 is a folded lead sheet that has been flattened and formed into a "C" shape (Figure 5:47). It is almost identical to artifact 99-09. It is believed that this artifact was used as a bushing between the cannon's trunnion and the carriage on which the gun sat.

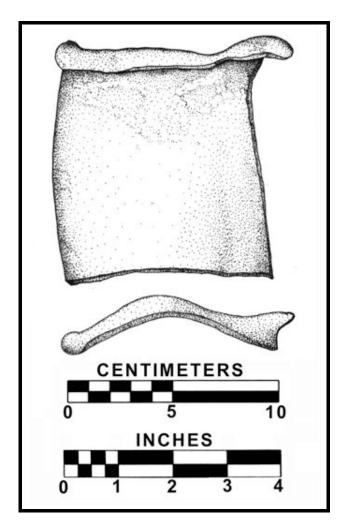


Figure 5:47. Preliminary sketch of artifact 01-01, a lead bushing (LCMM Collection, drawn by Pierre LaRocque, inked by Adam Loven).

Ordnance

Artifact 98-01: 8-Inch Shell

Artifact 98-01 Summary

Found: 1998

Location: Unprovenienced

Recovered: 7/2001

Conservation Technique: None Conservation Completed: 2/15/2002 Current Disposition: Displayed in exhibit

This artifact consists of a 41-pound (18.6kg), 8-in (20.3cm) diameter hollow cast iron sphere with 1in (2.5cm) thick walls. A slightly conical hole allows access to the powder cavity; it measures 1½in (3.1cm) diameter at the top and 1½in (2.6cm) at the bottom. A portion of the wooden plug fuse was found in this hole. The fuse is made of a tapered piece of wood with a ¾in (.95cm) hole bored through its 2in (5cm) length. This cavity would have been filled with a mixture of gunpowder, saltpeter, and alcohol that acted as the ignition mechanism for the large powder charge (approximately 2½ lbs [1.1kg]) located in the shell.

The discovery of the shell at the Valcour Island Battlefield is perplexing. Exploding shells were typically used in siege operations or from naval vessels in shore bombardments. The only vessel known to have carried any shell-guns in the Battle of Valcour Island was the British Radeau Thunderer which carried a couple of howitzers. Earlier in 1776 attempts were made to arm some of the American gunboats with mortars on their quarterdecks. When one of these mortars burst during trials the experiment was abandoned. The origin of this artifact remains unclear.

Artifact 99-03: 6-Pound Round Shot

Artifact 99-03 Summary

Found:9/15/1999

Location: SW: 1/1 20ft - 2ft 6in

Recovered: 7/2001

Conservation Technique: Conservation Completed:

Current Disposition: Displayed in exhibit

Artifact 99-03 is a piece of 6-pound iron round shot. The shot is $3^7/16$ in (8.7cm) in diameter. It is unclear whether this piece of shot was fired at the American vessels or was lost off one of them. It is possible that this piece of shot was the projectile in the cannon that burst, however, this is impossible to verify.

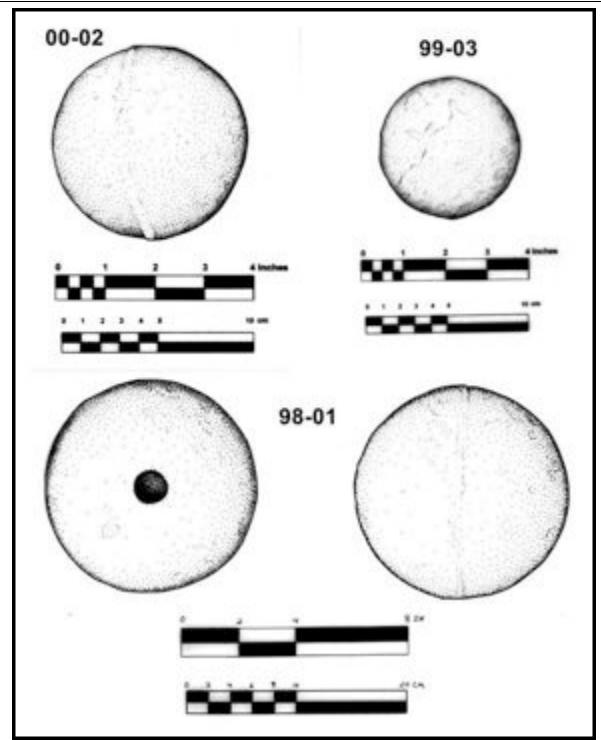


Figure 5:48. 9-pound round shot, 6-pound round shot, and 8in. mortar bomb (LCMM Collection, drawn by Adam Loven)

Artifact 99-12: Iron Canister or Case Shot

Artifact 99-12 Summary Found: 10/05/1999

Location: NW: 2/1 36ft – 35ft

Recovered: 7/2001

Conservation Technique: 1

Conservation Completed: 7/27/2001 Current Disposition: Displayed in exhibit

Item 99-12 is a piece of cast iron canister or case shot (Figure 5:49). The ball measures %in (2.2cm) in diameter and weighs 1.4 oz (39g). The size and weight of the ball suggests that it came from a small caliber weapon, quite possibly a swivel gun (Caruana 1997: 222). Unfortunately, it is impossible to determine if this projectile is of American or British origin.




Figure 5:49. Scale drawings of artifacts 99-12, 00-08, 00-09, and 00-10 (LCMM Collection, drawn by Adam Loven).

Artifact 00-02: 9-Pound Round Shot

Artifact 00-02 Summary

Found: 4/20/2000

Location: SE: 1/2 18ft - 13ft 4in

Recovered: 7/2001

Conservation Technique: 1

Conservation Completed: 7/27/2001 Current Disposition: Displayed in exhibit

Artifact 00-02 is a 9-pound cast iron round shot that is 4in (10.1cm) in diameter, the standard size for 9-pound cannon. The ball has no legible markings and it is therefore impossible to determine its origin.

Artifact 00-07: 9-Pound Bar Shot

Artifact 00-07 Summary

Found: 9/22/2000

Location: SW: 3/1 12ft - 16ft 2in

Recovered: 7/2001

Conservation Technique: 1

Conservation Completed: 7/27/2001 Current Disposition: Displayed in exhibit

This artifact consists of a ¾in (1.9cm) square 4¾in (12cm) long wrought iron bar with a 4in diameter cast iron head on both ends (Figure 5:50). This piece of ordnance was fired out of a 9-pound cannon into an enemy vessel's sails and rigging. As a bar shot leaves the muzzle of the gun it begins to spin and tumble, easily cutting rigging to shreds. This particular piece of bar shot is well preserved.

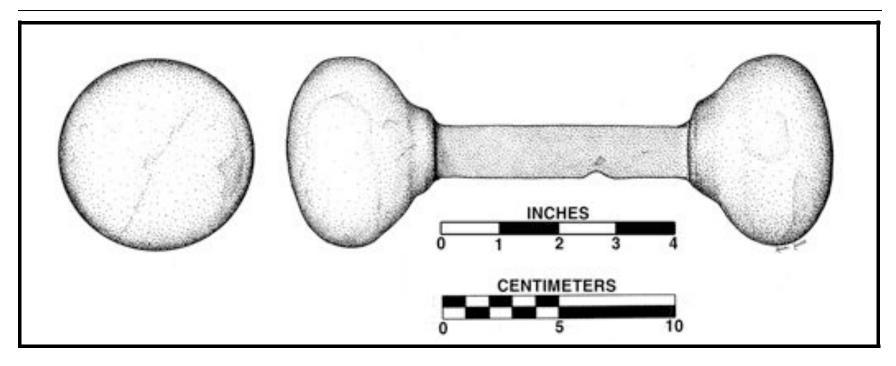


Figure 5:50. Scale drawing of artifact 00-07, a 9-pound bar shot (LCMM Collection, drawn by Adam Loven).

Artifact 00-08: Canister or Case Shot

Artifact 00-08 Summary

Found: 9/29/2000

Location: SW: 4/1 39ft - 34ft 1in

Recovered: 7/2001

Conservation Technique: 1

Conservation Completed: 7/27/2001 Current Disposition: Displayed in exhibit

This piece of canister shot is 1in (2.5cm) in diameter and weighs 1.5 oz (42 g) (see Figure 5:49). Like artifact 99-12 these measurements suggest that this round was fired from a swivel gun (Caruana 1997: 222).

Artifact 00-09: Grape or Canister Shot

Artifact 00-09 Summary

Found: 10/11/2000

Location: SE: 4/1 3ft – 30ft 8in

Recovered: 7/2001

Conservation Technique: 1

Conservation Completed: 7/27/2001 Current Disposition: Displayed in exhibit

Artifact 00-09 is a cast iron ball measuring 1⅓in (3.4cm) in diameter and weighing 5.8 oz (162 g) (see Figure 5:49). These dimensions suggest two things. First, this projectile may have been fired out of an 18-pounder with 41 other balls of the same size in a round or canister. Second, the round may have been one of nine to come from a round of grape shot fired from a four-pounder (Caruana 1997: 222-228).

Artifact 00-10: Canister or Case Shot

Artifact 00-10 Summary Found: 10/11/2000

Location: SE: 4/1 12ft - 26ft 1in

Recovered: 7/2001

Conservation Technique: 1

Conservation Completed: 7/27/2001 Current Disposition: Displayed in exhibit

Artifact 00-10 is a piece of cast iron canister or case shot (see Figure 5:49). The ball measures %in (2.2cm) in diameter and weighs 1.3 oz (36.4 g). The size and weight of the ball suggest that it came from a small caliber weapon, possibly a swivel gun (Caruana 1997: 222). Unfortunately, it is impossible to determine if this projectile is of American or British origin.

Artifact 01-05: 6-Pound Round Shot

Artifact 01-05 Summary

Found: 8/27/2001

Location: NW: 2/3 43ft – 28ft Recovered: not recovered

Conservation Technique: NA Conservation Completed: NA

Current Disposition: Bottom of Valcour Bay

This artifact is a cast iron ball roughly 3.5in (8.9cm) in diameter and weighing approximately 6 pounds (2.7kg). However, as it has not been brought to the surface exact measurements are not available. This cannon ball has a British broad arrow cast into its surface. The cannon ball is certainly of British origin and may have been fired by a British vessel, however, it could have also been dropped overboard from an American vessel.

Artifact 01-06: Iron Canister or Case Shot

Artifact 01-06 Summary

Found: 8/27/2001

Location: SW: 2/4 9ft – 21ft 6in Recovered: not recovered Conservation Technique: NA Conservation Completed: NA

Current Disposition: Bottom of Valcour Bay

Artifact 01-06 is a piece of cast iron grape or canister shot. It is similar in size to item 00-09, though exact measurements have not been taken because has not yet been raised.

Artifact 02-01: 4-Pound Round Shot

Artifact 02-01 Summary

Found: 5/22/2002

Location: SE: 2/2 7ft – 41ft 5in Recovered: not recovered Conservation Technique: NA Conservation Completed: NA

Current Disposition: Bottom of Valcour Bay

Artifact 02-01 is a piece of 4-pound iron solid shot. This artifact has not been documented.

Artifact 02-02: 6-Pound Round Shot

Artifact 02-02 Summary

Found: 5/28/2002

Location: SE: 2/2 20ft – 21ft 3in Recovered: not recovered Conservation Technique: NA Conservation Completed: NA

Current Disposition: Bottom of Valcour Bay

Artifact 02-01 is a piece of 6-pound iron solid shot. This artifact has not been documented.

Artifact 02-03: Grenade

Artifact 02-03 Summary

Found: 8/21/2002

Location: NW: 2/4 33ft - 46ft 6in

Recovered: not recovered Conservation Technique: NA Conservation Completed: NA

Current Disposition: Bottom of Valcour Bay

Artifact 02-03 consists of a hollow cast iron sphere with a hole permitting access to the powder cavity. The artifact weighs 4lbs 1oz (1.8kg) and has a diameter of 3¹¹/₁₆in (9.4cm). This artifact has not been documented in detail.

Artifact 02-04: Grenade

Artifact 02-04 Summary

Found: 8/21/2002

Location: NW: 2/4 36ft – 22ft Recovered: not recovered Conservation Technique: NA Conservation Completed: NA

Current Disposition: Bottom of Valcour Bay

Artifact 02-04 consists of a hollow cast iron sphere with a hole permitting access to the powder cavity. The artifact weighs 3lbs 5oz (1.5kg) and has a diameter of 3⁵/₁₆in (8.4cm). This artifact has not been documented in detail.

Artifact 02-06: 4-Pound Round Shot

Artifact 02-06 Summary

Found: 8/23/2002

Location: NW: 1/5 4ft – 36ft 5in Recovered: not recovered Conservation Technique: NA Conservation Completed: NA

Current Disposition: Bottom of Valcour Bay

Artifact 02-06 is a piece of 4-pound iron solid shot. This artifact has not been documented.

Artifact 02-07: Canister or Grape Shot

Artifact 02-07 Summary

Found: 8/23/2002

Location: NW: 1/8 12ft - 49ft 6in

Recovered: not recovered Conservation Technique: NA Conservation Completed: NA

Current Disposition: Bottom of Valcour Bay

Artifact 02-07 is a piece of small cast-iron canister or grape shot. This artifact has not been documented.

Artifact 02-08: Swivel Shot

Artifact 02-08 Summary

Found: 8/23/2002

Location: NW: 1/8 15ft - 31ft 3in

Recovered: not recovered Conservation Technique: NA Conservation Completed: NA

Current Disposition: Bottom of Valcour Bay

Artifact 02-08 is a piece of small cast-iron swivel shot. This artifact has not been documented.

Artifact 02-10: Canister or Grape Shot

Artifact 02-10 Summary

Found: 8/26/2002

Location: NW: 1/7 12ft - 30ft 2in

Recovered: not recovered Conservation Technique: NA Conservation Completed: NA

Current Disposition: Bottom of Valcour Bay

Artifact 02-10 is a piece of small cast-iron canister or grape shot. This artifact has not been documented.

Artifact 02-11: Canister or Grape Shot

Artifact 02-11 Summary

Found: 8/26/2002

Location: NW: 1/7 20ft – 4ft Recovered: not recovered Conservation Technique: NA Conservation Completed: NA

Current Disposition: Bottom of Valcour Bay

Artifact 02-11 is a piece of small cast-iron canister or grape shot. This artifact has not been documented.

Artifact 02-12: Musket Ball

Artifact 02-12 Summary

Found: 8/27/2002

Location: NW: 1/7 33ft - 16ft 8in

Recovered: not recovered Conservation Technique: NA Conservation Completed: NA

Current Disposition: Bottom of Valcour Bay

Artifact 02-12 is a lead musket ball. This artifact has not been documented.

Artifact 02-15: Lead Pellet

Artifact 02-15 Summary

Found: 8/30/2002

Location: NW: 2/6 27ft - 40ft 3in

Recovered: not recovered Conservation Technique: NA Conservation Completed: NA

Current Disposition: Bottom of Valcour Bay

Artifact 02-15 is a lead pellet. This artifact has not been documented.

Artifact 02-16: Canister or Grape Shot

Artifact 02-16 Summary

Found: 9/03/2002

Location: NW: 2/6 33ft - 26ft 10in

Recovered: not recovered Conservation Technique: NA Conservation Completed: NA

Current Disposition: Bottom of Valcour Bay

Artifact 02-16 is a piece of small cast-iron canister or grape shot. This artifact has not been documented.

Artifact 02-17: Canister or Grape Shot

Artifact 02-17 Summary

Found: 9/03/2002

Location: NW: 2/6 38ft – 35ft 2in Recovered: not recovered Conservation Technique: NA Conservation Completed: NA

Current Disposition: Bottom of Valcour Bay

Artifact 02-17 is a piece of small cast-iron canister or grape shot. This artifact has not been documented.

Artifact 02-18: Canister or Grape Shot

Artifact 02-18 Summary

Found: 9/03/2002

Location: NW: 2/6 42ft – 6ft 8in Recovered: not recovered Conservation Technique: NA Conservation Completed: NA

Current Disposition: Bottom of Valcour Bay

Artifact 02-18 is a piece of small cast-iron canister or grape shot. This artifact has not been documented.

Artifact 02-19: Musket Ball

Artifact 02-19 Summary

Found: 9/06/2002

Location: NW: 1/6 6ft - 42ft 6in Recovered: not recovered Conservation Technique: NA Conservation Completed: NA

Current Disposition: Bottom of Valcour Bay

Artifact 02-19 is a lead musket ball. This artifact has not been documented.

Artifact 02-20: Mortar Fragment

Artifact 02-20 Summary

Found: 9/11/2002

Location: NW: 1/6 35ft - 8ft 3in Recovered: not recovered Conservation Technique: NA Conservation Completed: NA

Current Disposition: Bottom of Valcour Bay

Artifact 02-20 is a fragment from a cast iron mortar. This artifact has not been

documented.

Artifact 02-21: Musket Ball

Artifact 02-21 Summary

Found: 9/12/2002

Location: NW: 1/6 39ft - 46ft 4in

Recovered: not recovered Conservation Technique: NA Conservation Completed: NA

Current Disposition: Bottom of Valcour Bay

Artifact 02-21 is a lead musket ball. This artifact has not been documented.

Artifact 02-22: Canister or Grape Shot

Artifact 02-22 Summary

Found: 9/12/2002

Location: NW: 1/6 39ft - 46ft 4in

Recovered: not recovered Conservation Technique: NA Conservation Completed: NA

Current Disposition: Bottom of Valcour Bay

Artifact 02-22 is a piece of small cast-iron canister or grape shot. This artifact has not

been documented.

Artifact 02-23: Lead Pellet

Artifact 02-23 Summary

Found: 9/12/2002

Location: NW: 1/6 43ft - 38ft 11in

Recovered: not recovered Conservation Technique: NA Conservation Completed: NA

Current Disposition: Bottom of Valcour Bay

Artifact 02-23 is a lead pellet. This artifact has not been documented.

Personal Armament

Artifact 99-02: Belt Axe Artifact 99-02 Summary

Found: 8/31/1999

Location: NE 1/2: 5ft - 5ft 5in

Recovered: 7/2001

Conservation Technique: 4

Conservation Completed: 2/12/2002 Current Disposition: Displayed in exhibit

This artifact is the head, and a portion of the handle, of a square poll belt axe or hatchet (Figure 5:51). The distinctive feature of this axe style is its elongated ears (Neumann 1991: 264). The square poll hatchet was common in the Champlain Valley during the French and Indian War, suggesting that this weapon may have be remnant of the earlier conflict. Belt axes were commonly carried as secondary or close combat weapons and were useful around camp.

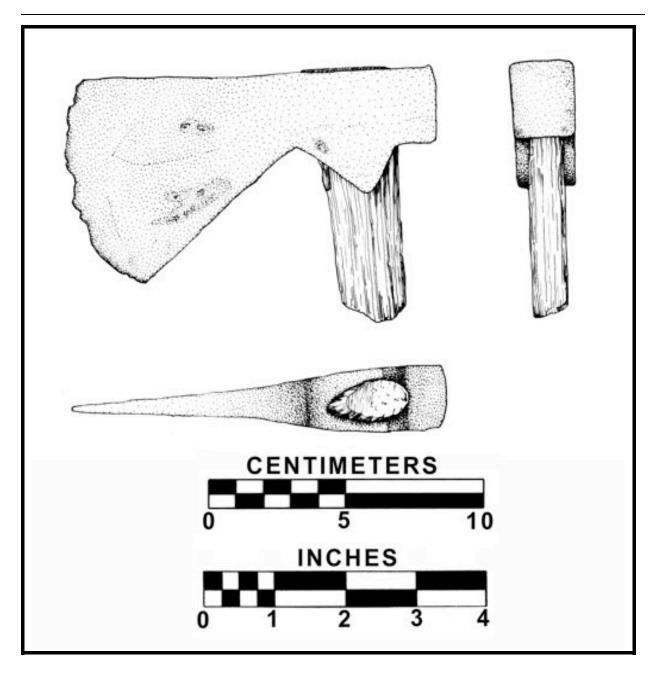


Figure 5:51. Preliminary scale drawing of artifact 99-02, a belt axe (LCMM Collection, drawn by Adam Loven).

Artifact 99-05: Cartridge Box Assemblage. Artifact 99-05 is a composite artifact assemblage consisting of a Revolutionary War soldier's cartridge box and items associated with it (Figure 5:52). The cartridge box itself consists of a wooden block with 19 holes drilled into it (Figure 5:53). Each of these holes held a rolled paper musket cartridge consisting of a lead shot and a measured amount of powder wrapped in a piece of paper. A thin layer of leather originally surrounded the block. Unfortunately, this leather is in very poor condition and only fragments of it survived on the lake bottom. However, the thick leather flap that closed the top of the cartridge box has survived nearly intact. This leather flap has three small letters stamped into it. Though the first letter is illegible, the others are "M" and "B". This is most likely a manufactures mark and research may reveal where and when this artifact was assembled.

This 19-hole box is similar to examples dating to the earliest years of the Revolution in the Fort Ticonderoga Museum and other American collections. One original box of this type is known to have belonged to a soldier of the Connecticut Militia in 1776. New York troops carried cartridge boxes similar to this in 1775. A letter from the delegates of New York to the Continental Congress dated October 1775 states "The first and second Regiments and some part of the other Regiments are...furnished with belts and pouches for nineteen cartridges, bayonet belts, musket slings, coats, canteens, haversacks, &c." (Fernow 1887:38-39).

Twenty .57 caliber musket balls were found in the block along with 3 pieces of scrap lead. Additionally, seven musket flints were also associated with the cartridge box. The flints are the honey color typically associated with flints of French manufacture. Honey flints are a common find on Revolutionary War sites. Several of these flints show evidence of extensive use, while others were unused. A brass buckle was also found lying on the leather flap. This was probably the adjustment for a linen shoulder strap that did not survive.

The state of preservation of these artifacts is extraordinary. The same thick clay silt that has preserved the iron artifacts so well has also preserved the organic components of the cartridge box. It is hoped that further research will lead to identification of the manufacturer of the box and possibly to the regiment that was supplied with them.

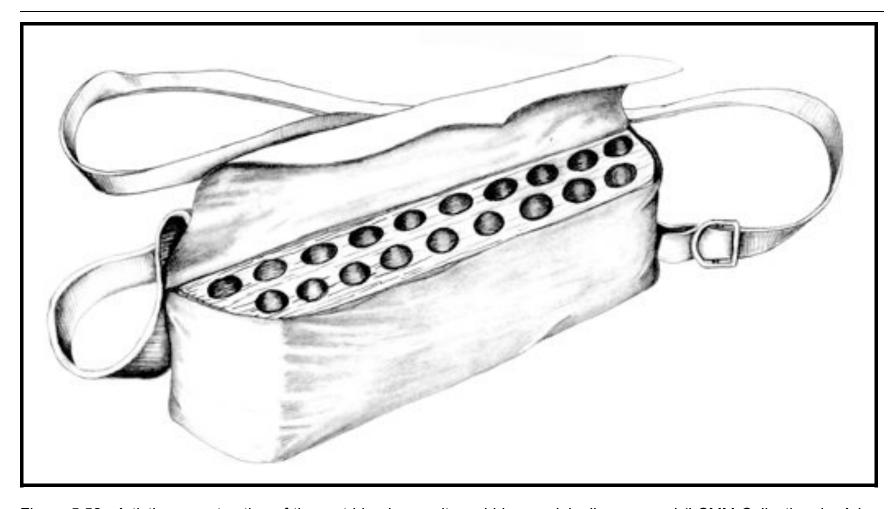


Figure 5:52. Artist's reconstruction of the cartridge box as it would have originally appeared (LCMM Collection, by Adam Loven).

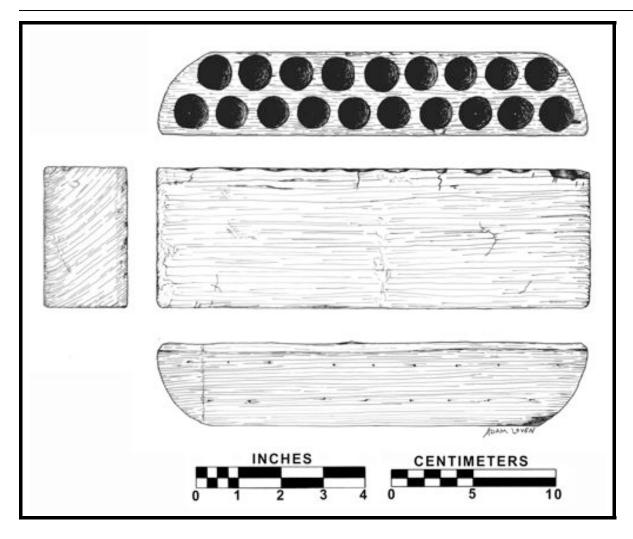


Figure 5:53. Scale drawing of the wooden block portion of artifact 99-05, a cartridge box (LCMM Collection, drawn by Adam Loven).

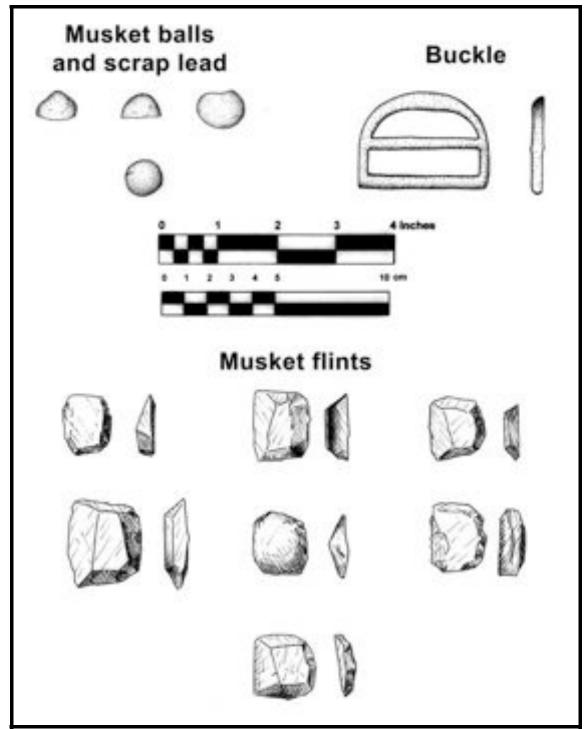


Figure 5:54. Musket balls, flints, and buckle from the cartridge box assemblage (LCMM Collection, drawn by Adam Loven).

Artifact 99-11: Socket Bayonet

Artifact 99-11 Summary

Found: 9/27/1999

Location: NE 1/1: 9ft – 15ft 6in

Recovered: 7/2001

Conservation Technique: 1

Conservation Completed: 7/27/2001 Current Disposition: Displayed in exhibit

This artifact is a well-preserved British Land Pattern Musket Bayonet (Figure 5:55). The blade, which is broken into two pieces, had an original length of 17in (43.1cm) with a maximum width of 1½in (3.1cm) and thickness of ¾in (.95cm). Overall the artifact is 22in (55.8cm) in length. This artifact appears to have been manufactured with the typical triangular blade cross section. However, at some point in this weapon's life the bottom of the blade was hammered flat. The reasoning behind this modification remains unclear. The junction of the neck to the socket displays a attachment shield where the shank of the bayonet was welded to the socket. This is characteristic of early British shield bayonets muskets, and suggests that this piece was manufactured between 1735 and 1745 (Goldstein 2000:57-61, 111). Like the belt axe (99-02) described above, this weapon appears to be a hold over from the Colonial Wars.

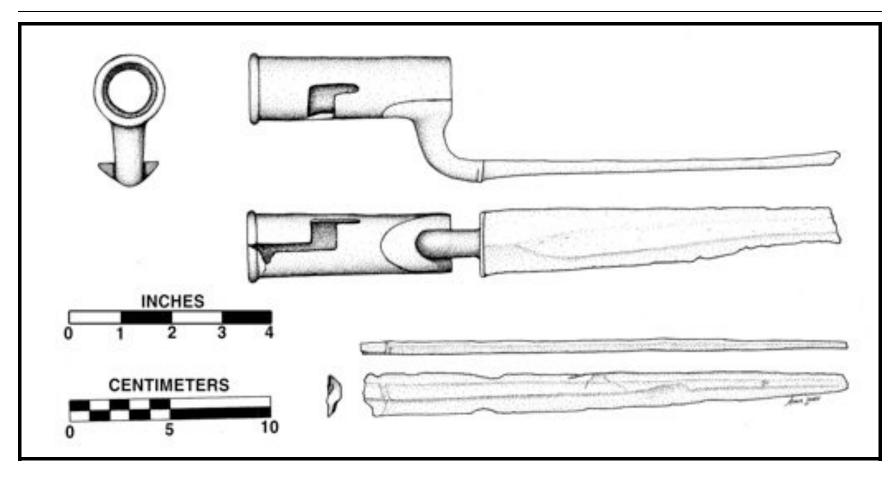


Figure 5:55. Scale drawing of artifact 99-11, a British Land Pattern Musket Bayonet (LCMM Collection, drawn by Adam Loven).

Artifact 00-06: Sword Fragment

Artifact 00-06 Summary

Found: 8/16/2000

Location: SE 3/1: 9ft - 18ft 10in

Recovered: 7/2001

Conservation Technique: 1

Conservation Completed: 8/27/2001 Current Disposition: Displayed in exhibit

Artifact 00-06 is a fragment of a sword that may be associated with item 01-02 (Figure 5:56). The fragment is $11\frac{1}{4}$ in (28.6cm) long, $\frac{5}{8}$ in (1.6cm) wide and $\frac{3}{8}$ in (.95cm) thick. The blade has a triangular cross sectional shape with a ferule running the length of the fragment. Researchers initially believed that this might be a bayonet blade, however, the width of the blade and the extension of the top-side groove along the entire length of the artifact is not consistent with a bayonet blade. The type of the blade suggests that it was part of a small sword, similar to the type an officer is likely to have worn (Chris Fox, personal communication, 2002).

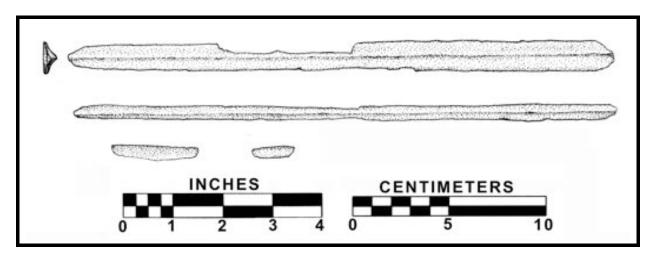


Figure 5:56. Scale drawing showing artifact 00-06, a broken sword or bayonet blade (LCMM Collection, drawn by Adam Loven).

Artifact 01-02: Sword
Artifact 01-02 Summary

Found: 8/21/2001

Location: SE 2/2: 45ft – 19ft 6in

Recovered: Proposed for spring/summer 2003

Conservation Technique: NA Conservation Completed: NA

Current Disposition: Bottom of Valcour Bay

Item 01-02 is a broken sword (Figure 5:57). The grip of the weapon, counter guard, scabbard hook and a portion of the blade have survived. Though artifact 01-02 was not raised, a drawing of the artifact was made on the lake bottom. Approximately 10in (25cm) of the blade remain with a width of 1½in (3.1cm) near the grip tapering to ¾in (1.9cm) at the broken end. The blade has a triangular cross section and ferule similar to artifact 00-06.

Unfortunately, the concretion around the grip of the sword is very thick, obscuring most details. It appears that the grip is either wood or bone. Directly below the counter guard, a brass scabbard hook is bound to the blade with copper/brass wire, this would have been used to hang the weapon from a belt. It appears that the hook came loose and the wire was meant to reinforce or hold it to the leather.

Artifact 01-02, a broken sword, and artifact 00-06, a broken sword blade, may be from the same weapon. The blades of each artifact have similar cross-sections. However, the artifacts were located 100ft (30.5m) from each other, a separation which the current archaeological evidence is unable to conclusively explain. Artifact 01-02 was not raised; until the artifacts are examined together their relationship will be unresolved.




Figure 5:57. Preliminary sketch of artifact 01-02, a broken sword (LCMM Collection, drawn by Erick Tichonuk, inked by Adam Loven).

Vessel Equipment

Artifact 99-07: Grapnel Anchor

Artifact 99-07 Summary

Found: 9/18/1999

Location: NW 1/1: 13ft – 35ft 4in

Recovered: 7/2001

Conservation Technique: 1

Conservation Completed: 6/15/2002 Current Disposition: Displayed in exhibit

Object 99-07 is an iron four fluke grapnel anchor (Figure 5:58). The anchor is 42½ in (108cm) long, with a 1¼ in (3.1cm) square shaft. The shaft swells to 2¼ in (5.7cm) at the top where it is pierced to hold a 5¼ in (13.3cm) diameter iron ring. The shaft also swells at it lower terminus where the four arms are welded to it. The maximum spread between fluke points is 31½ in (80cm). This anchor may have been used by a smaller vessel, like a bateau, as its primary anchor, or by one of the American gunboats as a spring anchor.




Figure 5:58. Scale drawing of Artifact 99-07, a grapnel anchor (LCMM Collection, drawn by Gordon Cawood, inked by Adam Loven).

Artifact 00-03: Iron Thimble

Artifact 00-03 Summary

Found: 4/25/2000

Location: SE 1/2: 24ft - 35ft 10in

Recovered: 7/2001

Conservation Technique: 1

Conservation Completed: 8/23/2001 Current Disposition: Displayed in exhibit

Artifact 00-03 is a wrought iron thimble (Figure 5:59). This item is circular in shape with a concave groove on its outer surface into which rope was fitted. The purpose of the thimble was to prevent the rope from chaffing. The thimble is 2½in (6.4cm) in diameter 1¼in (3.2cm) wide and ¾in (.95cm) thick. This artifact's proximity to the cannon cascabel (00-04) suggests that it may have been part of the gun tackle.

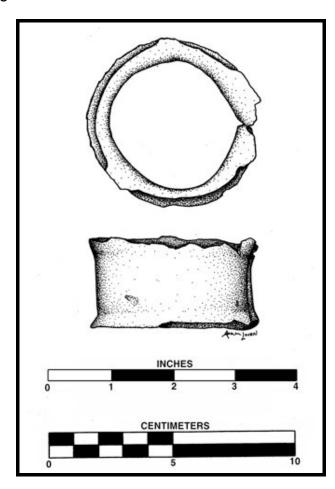


Figure 5:59. Scale drawing of artifact 00-03, an iron thimble (LCMM Collection, drawn by Adam Loven).

Artifact 02-05: Nail

Artifact 02-05 Summary

Found: 8/22/2002

Location: NW: 2/8 33ft - 39ft 9in

Recovered: not recovered Conservation Technique: NA Conservation Completed: NA

Current Disposition: Bottom of Valcour Bay

Artifact 02-05 is an iron nail of unknown type. This artifact has not been

documented.

Artifact 02-09: Nail

Artifact 02-09 Summary

Found: 8/24/2002

Location: NW: 1/9 1ft – 3ft 9in Recovered: not recovered Conservation Technique: NA Conservation Completed: NA

Current Disposition: Bottom of Valcour Bay

Artifact 02-09 is an iron nail of unknown type. This artifact has not been

documented.

Unidentified Debris

Artifact 99-04: Iron Fragment

Artifact 99-04 Summary

Found: 9/16/1999

Location: NW 1/1: 36ft - 40ft 10in

Recovered: 7/2001

Conservation Technique: 1

Conservation Completed: 7/27/2001 Current Disposition: Displayed in exhibit

This artifact is an amorphous iron fragment with no worked surface apparent (Figure 5:60). The piece is 1½in (3.2cm) long, 1in (2.54cm) wide, and ¾in (.95cm) thick. It is possible that this is a fragment of the burst cannon or simply a piece of scrap metal.

Artifact 99-06: Iron Fragment

Artifact 99-06 Summary

Found: 9/16/1999

Location: NW 1/1: 30ft - 35ft 11in

Recovered: 7/2001

Conservation Technique: 1

Conservation Completed: 7/27/2001 Current Disposition: Displayed in exhibit

This item is an amorphous iron fragment with no worked surface apparent (Figure 5:60). The piece is 1% in (4.8cm) long, 1% in (3.2cm) wide, and 1% in (1.3cm) thick. This may be a fragment of the burst cannon or simply a piece of scrap metal.

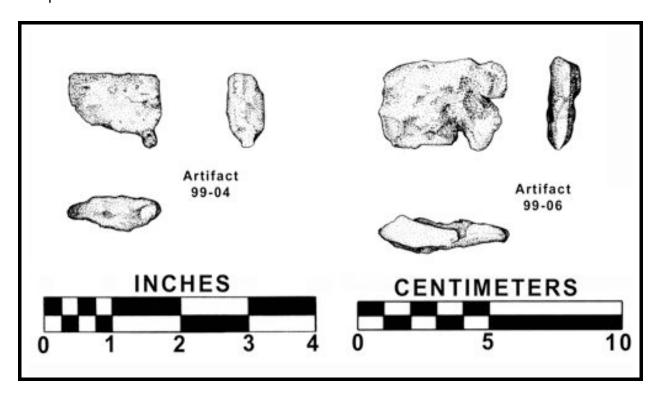


Figure 5:60. Scale drawings of artifacts 99-04 and 99-06, iron fragments (LCMM Collection, drawn by Adam Loven).

Artifact 02-13: Unidentified Metal Fragments

Artifact 02-13 Summary

Found: 8/29/2002

Location: NW: 2/7 36ft – 25ft Recovered: not recovered Conservation Technique: NA Conservation Completed: NA

Current Disposition: Bottom of Valcour Bay

Artifact 02-13 appears to be an amorphous lump consisting of several thin pieces of sheet metal, possibly tin. The artifact is poorly preserved; due to its fragile condition, researchers did not remove it from the bottom sediments. The identification of this artifact will be possible only in a conservation laboratory.

Artifact 02-14: Copper Fragment

Artifact 02-14 Summary

Found: 8/29/2002

Location: NW: 2/7 43ft – 8ft 8in Recovered: not recovered Conservation Technique: NA Conservation Completed: NA

Current Disposition: Bottom of Valcour Bay

Artifact 02-14 is a small thin piece of copper or brass of unknown origin. The artifact may be a gun part, however, examination in a laboratory will be necessary for confirmation.

CHAPTER VI: CONCLUSIONS

ARCHAEOLOGICAL CONCLUSIONS

The VBRP's four years of archaeological survey demonstrate the value of a systematic archaeological survey for shedding new light on battlefield events. Artifact provenience in the project area has proven crucially important to understanding the actions leading to their deposition. Based on the survey data and primary historical accounts, researchers can piece together a credible series of events surrounding the explosion of *New York's* cannon.

Is the Cannon from New York?

A critical first piece in interpreting the battle scatter is establishing with reasonable certainty that the cannon in question originated from the gunboat *New York*. This can be accomplished through historical accounts of the battle and from information known about the gunboat *Philadelphia*, currently displayed in the National Museum of American History.

New York was a sister ship to *Philadelphia*, therefore, they were similar in size, shape, layout, and rig. *Philadelphia's* main armament consisted of three cannon: a twelve-pounder for a bow gun and two nine-pounders for waist guns. Based on Philadelphia's layout it can be assumed that *New York* also carried three cannon: one in the bow and two waist guns.

More specific information about the armament of *New York* is contained in the Townsend Document (Figure 6:61), a primary source of information about the American fleet. The Townsend Document became known in 2000 when John Townsend, a Connecticut book dealer, brought forward a document which had been in his family for several generations. The document proved to be a tremendously important, previously unknown source about the Battle of Valcour Island. The document was entitled "A Return of the fleet belonging to the United States of America on Lake Champlain under the Command of Brigadier General Arnold together with the Naming of the Caps. Vessels Ticonderoga October 22, 1776." The "Return" was divided into columns providing the reader with "Vessel" [type], the "Name" of each vessel, "By Whom Commanded", the size and number of the cannon of each vessel, the number of men on each vessel, and "The fate of the Fleet", recounting what happened to each vessel.

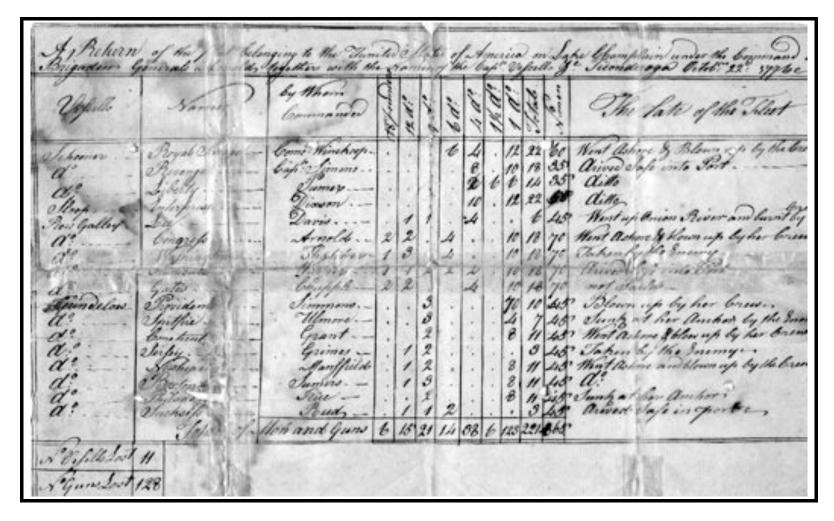


Figure 6:61. The Townsend Document, written on October 22, 1776 at Ticonderoga (LCMM Collection, courtesy of John Townsend).

This document relates specific information on vessel armament, and is the best source for determining the size and number of *New York's* cannon. However, the Townsend document must be carefully scrutinized because it contains a number of errors. Of particular concern for this discussion is the misnaming of the gunboat *New York* as the gunboat *Success*. It is known that one of the gunboats was originally named *Success*, but was later renamed *New York*. The gunboat *New York* was under the command of Captain Reed, who is listed as the captain of *Success* in the Townsend Document.

Additionally, there are numerous errors in the calculations of the exact numbers and caliber of the guns aboard the fleet. Each column for a particular weight of cannon in tallied at the bottom; in several of the columns the arithmetic is incorrect. Specifically, *New York* is listed as carrying one twelve-pounder, one nine-pounder, and two six-pounders. The total number of cannon, which based on this tally should amount to four, is listed as only three in the "total" column. This discrepancy is easy explained through an error during the compilation of the document. The row for *Philadelphia*, which is located directly above that for *Success* (*New York*), indicates that *Philadelphia* carried two nine-pounders and eight swivels guns, for an incorrect total of eleven guns. The inconsistencies in the numbers of cannon for both of these vessels can be removed if one of the twelve-pound guns attributed to *New York* is moved up one row and given to *Philadelphia*. This leaves *New York* with one nine-pounder and two six-pounders, and *Philadelphia* with one-twelve pounder and two nine-pounders.

The cannon onboard the 1776 gunboats were distributed in a manner designed to maximize the vessel's stability, with the largest gun in the bow and two equally sized cannon amidships. In the case of *New York*, the nine-pounder was placed in the bow and the two six-pounders in the waist. Further analysis of the Townsend document reveals that only five of the fifteen American vessels engaged at Valcour Island carried six-pounders. The five vessels were: *New York*, *Royal Savage*, *Congress*, *Washington*, and *Trumbull*. Based on Randle's depiction of the American line (see page 47) only the gunboat *New York* and the galley *Trumble* were stationed on the eastern side of the line-of-battle.

In conclusion, both the historical and archaeological evidence support the assertion that the cannon is from the gunboat *New York*. The Townsend document indicates that *New York* carried two six-pound cannons; the same weight as the cannon located during this project. Six-pound cannons were carried by only five of the 15 American vessels, with only two vessels (*New York* and *Trumble*) stationed on the eastern end of the American line. Finally, the only know account of a cannon exploding during that battle was onboard *New York*, therefore it can safely be presumed that the cannon originated from that vessel.

Artifact Scatter Analysis

A cursory inspection of the artifact scatter suggests that its distribution is solely the result of the blast from the explosion of the cannon, resulting in a roughly linear distribution of debris combined with a random scattering of shot across the project area. A closer analysis of the data, however, proves otherwise.

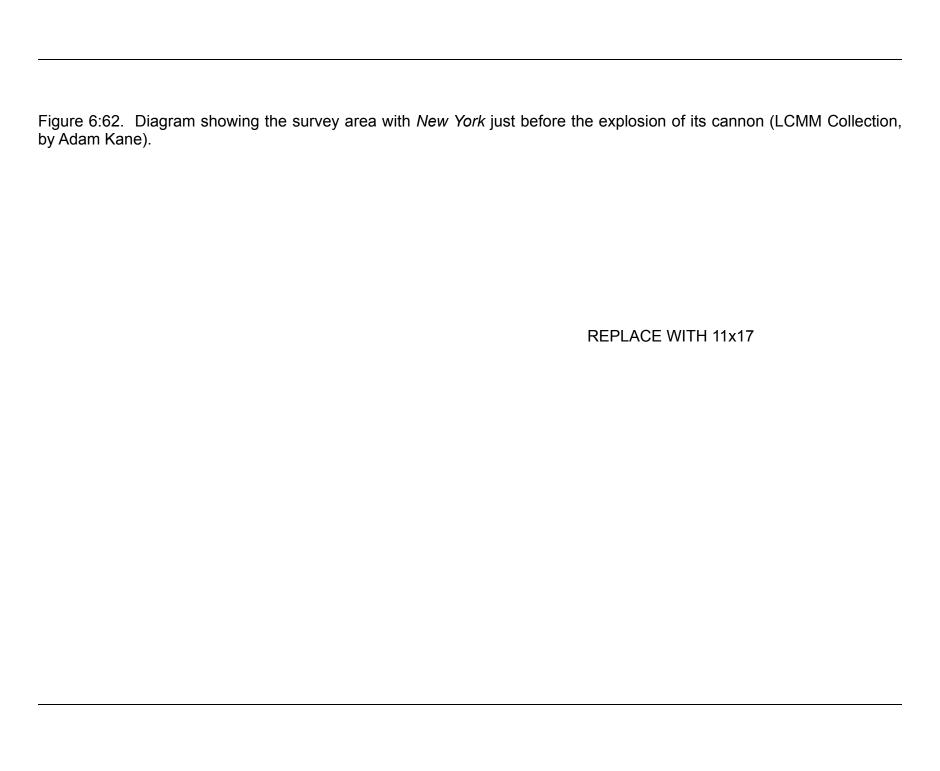
Cannon Explosion

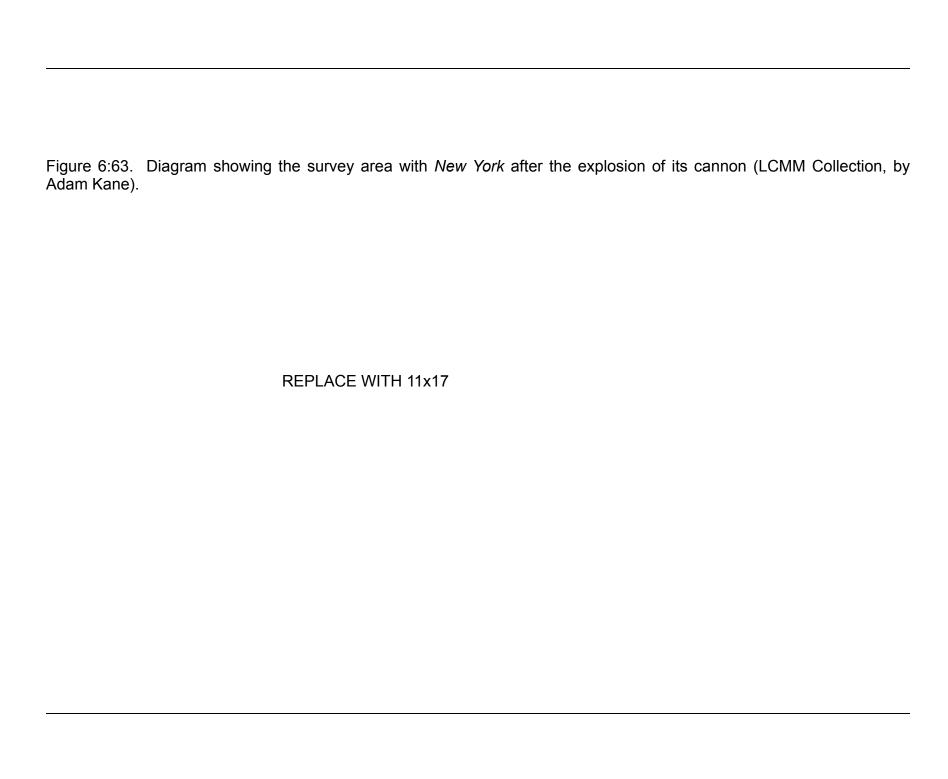
The plan view of the artifact scatter shows that there are three areas containing cannon fragments (Figure 6:62 and Figure 6:63). One to the southeast in grids SE 1/2 and SE 2/2 containing two fragments: the cannon cascabel (00-04) and a smaller piece consisting of the first reinforce (00-05). The second area contains only one fragment. This piece of the cannon (99-01), containing the muzzle, chase, and right trunnion, is located near the zero point of the grid. The third grouping is found to the northwest in grids NW 2/3 and NW 1/4. These three fragments (01-03, 01-04, and 01-07) are between 140 and 180ft (42.6 and 54.9m) from the cannon's muzzle.

The muzzle fragment almost certainly marks the epicenter of the explosion and the position of the *New York* at the time of the mishap. We can assume that the gunboat's broadside was facing in a southerly direction toward the British line. We do not know, however, which direction the bow and stern were facing. For the purpose of the following discussion, we will presume that the bow was facing east. During the explosion the cannon split into at least seven, perhaps as many as eight or nine pieces; the largest fragment consisted of its muzzle and right trunnion. Without counterweight of the first and second reinforce, the muzzle's center of gravity was moved forward of the vessel's gunwale. As the cannon broke into several pieces the muzzle toppled directly into the water.

The explosion also caused the back half of the cannon to fracture into multiple pieces, sending fragments hurling in the opposite direction from the expanding gases in the cannon's bore. The fragments located along the upper face of the gun were sent into the air, while others on the underside were directed down into the carriage and the vessel's hull.

The fragments that were propelled into the air came to rest in the northwestern portion of the survey area. These fragments, one of which includes the vent field, were located on the cannon's upper face. Other debris was also ejected toward the northwest during the explosion. Grid square NW 1/1 contains fragments of the right side of the carriage, two metal fragments, and the cartridge box. These items, having considerably less mass than the cannon fragments and positioned further from the center of the explosion, were not propelled as far.





The explosion certainly must have stunned the majority of the crew. From Holden's pension record, we know that it injured Sgt. Holden and killed Lt. Rogers. In a dispatch to Major General Horatio Gates, Brigadier General Benedict Arnold reported that the *New York* had lost all of her officers with the exception of its captain. Certainly, the splitting of the six-pounder was a contributing factor to that circumstance.

Although we can surmise that the scene immediately after the explosion was dreadful, the archaeological evidence speaks of a rapid attempt to bring the gunboat back into a fighting state (Figure 6:63). Critical to this hypothesis are the cannon and carriage fragments located in grid squares SE 1/2 and SE 2/2. The two cannon fragments, which were located on the underside of the cannon, were not ejected from the vessel by the explosion, but were sent careening into the vessel's interior. The portion of the carriage cheek recovered in this area also demonstrates this pattern. The through bolts in the cheek are bent outward, indicating that the cheek was bent out and down before dislodging from the remainder of the carriage. This pattern suggests that immediately after the explosion several pieces of the cannon and the carriage were still inside the vessel.

At the time of the explosion the gunboat's broadside faced in a southerly direction. The archaeological evidence suggests that after the explosion *New York* moved toward the southeast. During this movement the decks were cleared of debris, creating a dump field. The artifacts located in SE 1/2 and SE 2/2 provide evidence of this process. The clutter of cannon and carriage fragments was thrown into the lake, as were broken personal armaments such as the hatchet and sword.

The distribution of this dump field also provides clues as to the sequence of events after the explosion. The fragment of the cannon in SE 1/2 comprises the cascabel and a portion of the right side of the gun, while the first reinforce in SE 2/2 is from the left side of the rear of the gun. Logically, during the explosion the cascabel would have been directed in a westerly direction (right), while the first reinforce toward the east (left). If these fragments were sent in opposite directions, and came to rest some distance from each other inside the gunboat, then the vessel's eastern end must have led the boat in its southeasterly movement. We can assume this based on the relative positions of the cannon fragments on the lake floor. The exact method by which the vessel moved is unknown. It could have been propelled by its crew using the sweeps, by warping, or it may have been adrift.

Ordnance Scatter

The only class of artifact not yet discussed in this analysis is the scatter of ordnance around the site. Not surprisingly, the various types of ordnance, including bar shot, six-and nine-pound shot, grenades, grape shot, and canister shot are distributed across much of the survey area. These artifacts represent spent British ordnance, or some may be American ordnance that was dropped overboard. One particular piece of shot, a six-pound cannonball (02-02) located in SE 2/2 may be the ball that was in *New York's* cannon when it exploded. This cannonball, in addition to being the proper size to be fired from a 6-pound cannon, is located in the dump field. The cannon ball may have ended up in the bottom of the gunboat's hull after the explosion, and been thrown overboard as the decks were being cleared. A preliminary inspection of this cannonball also revealed it to be misshapen, which could have contributed to the explosion.

The most interesting scatter of ordnance is that located in the western portion of the survey area. The concentration of shot in NW 1/7, NW 1/6, NW 1/5, and NW 2/5 may be the result of a vessel being anchored in that area (see Figure 6:63). This concentration of shot is considerably denser than the area where *New York* was located when its cannon exploded, and may represent the location of the next vessel to the west of *New York*. The distance between the *New York*'s station and the western shot concentration is 150 to 200ft (46 to 61m), which would seem an appropriate vessel spacing along the line of battle. The importance of this shot concentration is not necessarily in being able to map where the next vessel west of *New York* was located, but the promise it holds for future years of the survey. If the pattern of shot concentrations located where vessels were anchored is consistent across the bay, researchers will be able to map the exact locations of the vessel in the fleet. This has the potential to answer research questions as the alignment of the vessel of the fleet (linear or staggered), and whether some vessels received more fire than others.

Researchers anticipate that future years of the VBRP will come across additional shot concentrations, marking the locations of vessels. As a larger view of the line-of-battle is gained, the analysis of shot patterns will be a valuable tool in site analysis, and the prediction of shot concentrations will be useful in guiding the survey.

Artifact Interpretation

Contemporary accounts of the American shipbuilding effort on Lake Champlain in 1776 suggest significant problems acquiring the necessary supplies and armament to build and fit-out a naval fleet. These hardships are reflected in many of the artifacts located during the VBRP.

At least three of the armaments appear to date from earlier North American conflicts. The bayonet (99-11) and the belt axe (99-02) both are types that were common during the French and Indian War. The cannon (99-01, 00-04, 00-05, 01-03, 01-04, and 01-07), although not yet conclusively identified, has similarities to the seventeenth century Swedish cannon found onboard the gunboat *Philadelphia*. These artifacts seem to confirm the belief that the Americans were gathering all available supplies from the long used fortifications at Crown Point and Ticonderoga.

Other artifacts located during the VBRP appear to be modified in unusual ways. The sword (01-02) has a decidedly homebuilt appearance. The weapon has a narrow thin blade joined to a small undecorated wooden handle. The sword lacks the refinement expected if a professional sword maker made the weapon. The cannon carriage (99-08, 99-09, 99-10, 00-01, and 01-01) was modified to fit a six-pound cannon. The two lead bushings (99-09 and 01-01) were used to enlarge the diameter of the cannon's trunnion, thereby making it fit more snuggly into the carriage's brackets. The lead bushings suggest that the carriage was built to hold a cannon larger than a six-pounder.

The small sample of artifacts thus far located by the VBRP confirms many of the previously held beliefs about the American Fleet at Valcour Island. The army was clearly having difficultly finding arms and equipment to supply the fleet. This is reflected in the archaeological record by an unusually high percentage of artifacts that appear either to be from an earlier conflict or to be modified for their current usage.

Artifact Analysis Conclusions

The information gained from the analysis of the Valcour artifact scatter demonstrates how crucial site integrity and artifact provenience are in the analysis of battlefield scatters. If major elements of the scatter such as the cannon or carriage fragments, personal armaments or even ordnance were missing or their provenience was unknown the interpretation would have materially suffered. The results achieved in the four years of surveying the underwater battlefield unequivocally prove both the effectiveness of the methodology and the value of the mapping underwater battlefields.

The artifact collection attests to a surprising degree of site integrity in the area thus far surveyed. Although researchers will never know what artifacts were previously collected from the survey area, the presence of so many large metallic artifacts indicates that collecting has not been as widespread as researchers believed. This is especially surprising in the case of the cannon fragments. Thus far six cannon fragments have been found; they are large ferrous objects which metal detectors located with relative ease. The six fragments account for at least 80 percent of the gun,



with perhaps only one or two pieces still unaccounted for. The missing section of the gun is in the area of the left trunnion, which, if the current interpretation of the scatter is correct, should have been found in the dump field. Its absence may be the result of artifact collecting or metal detector or operator error during the survey. In either case, the multiple cannon fragments attest to a high degree of site integrity, despite the efforts of artifact collectors over the years.

INTERPRETIVE SIGNAGE

Regional facilities such as the Clinton County Historical Museum, the Fort Ticonderoga Museum, and the Lake Champlain Maritime Museum all interpret the Revolutionary War in the Champlain Valley, however, historical interpretation in proximity to Valcour Island is lacking. The most cost-effective way to interpret the Battle of Valcour Island to the local population and recreational boaters is through outdoor signage. Two locations are well-suited to convey this information: the Peru Boat Launch and the Bluff Point Lighthouse Station on Valcour Island. Each of these sites would serve different segments of the population of recreational boaters.

The Peru Boat Launch is located on the western shore of Lake Champlain approximately one mile (1.6km) from Valcour Island. The boat launch, which is administered by the NYDEC, is used primarily by local boaters for day-use activities. Mainly residents of Clinton County, New York would read signage at that location. Signage at the Bluff Point Lighthouse, a structure listed on the National Register of Historic Places, would be read by recreational boaters from outside Clinton County. The natural harbors created by Valcour Island draw many overnight boaters to those locations. These persons are from a larger region; the majority are Canadian, however, boaters from Vermont, New York, and all of New England also frequent the area. They overnight close to the island and often explore the hiking trails around Valcour Island during the day. The Bluff Point Lighthouse is owned by the State of New York and managed by the NYDEC. The lighthouse is part of a conservation easement that gives the responsibility for maintaining the historic structure to the Clinton County Historical Association. The CCHA is currently negotiating with the NYDEC to place interpretive signage about the lighthouse at or near the lighthouse itself; this could reduce potential obstacles in placing signage about the Battle of Valcour Island there as well (John Tomkins, pers. comm. 2001).

There is currently a program sponsored by the Lake Champlain Basin Program (LCBP) for creating low-cost interpretive outdoor signage in the Lake Champlain region. The signs, generally modeled after those used by the National Park Service, are 2ft by 3ft (.61 to .91m), and allow for approximately 200 words and several images. The LCBP charges only for the cost of materials, which for an outdoor sign is approximately \$1000.

Since the publication of the draft version of this report in January 2002, the Lake Champlain Basin Program has underwritten a signage project at the Peru Boat Launch. The display will include four signs: 1) Battle of Valcour Island, 2) Valcour's Archaeological Legacy, 3) Valcour Island Primitive Area, and 3) Lake Commerce (see Appendix 9). The signs will be installed in the spring of 2003.

The content for the Peru Boat Launch signs was developed by the Lake Champlain Maritime Museum, the Clinton County Historical Association, and the New York State Department of Environmental Conservation.



EVOLVING DIVER ETHICS

One of the significant accomplishments of the Valcour Bay Research Project is the involvement of a large number of sport divers in a formally permitted archaeological project. Since the development of SCUBA in the 1950s and its popularization in recent decades, sport divers have frequently been the first people to locate and disturb submerged cultural resources. In the recent past, divers were encouraged to go out and find artifacts through national diver certification agencies that sanctioned "Collecting" as a specialized activity. Whole weekends were planned at historic sites to see who could find the best artifact. Designed to keep divers interested in diving, a vast quantity of cultural material was collected and today is in a variety of venues and states of preservation.

The development of diving equipment placed divers on society's leading edge for locating and recovering underwater cultural heritage. For decades, submerged cultural material was simply managed by the "finders-keepers" approach. In recent years society has struggled with traditional salvage law. Maritime salvage law evolved over centuries to reward the recovery of commercial property. In recent times it has become clear that the application of salvage law to historic properties has resulted in the irretrievable loss of valuable information about humankind. In the United States, the conflict between traditional salvage law and advocates who recognized the value of underwater cultural heritage came to a head in 1987 with the passage of the Abandoned Shipwreck Act (ASA). The ASA essentially eliminated salvage law jurisdiction to historic shipwrecks and transferred their management to the States. On the international stage, the debate about the nature, value and management options for underwater cultural heritage is currently taking place under the supervision of the United Nations.

On a societal level the debate about the value of underwater cultural heritage has only begun to be appreciated by the public. New concepts about what constitutes a public resource and how that resource should be managed take time to become understood and accepted. The diving community has been engaged in this debate for several decades, and a variety of points of view have developed. Many diving instructors now teach preservation of both natural and cultural resources, but to some die-hard wreck divers the doctrines of salvage law and free enterprise are used to justify their collecting activities. While the overall position of the dive community seems to be slowly moving toward preservation, for many divers the issue is unclear.

On Lake Champlain the debate over public access to submerged cultural sites is more than two decades old. Rather than just deny recreational diver access to historic properties, a more foresighted plan was implemented. Central to the Lake Champlain approach was fostering a preservation ethic within the dive community. To that end, the Vermont Underwater Historic Preserve was established in the Vermont waters of Lake Champlain in 1985. It provided engineered diver access to selected historic



shipwrecks. It currently includes eight shipwreck sites in both Vermont and New York waters, and is now known as the Lake Champlain Underwater Historic Preserve. The Vermont Underwater Historic Preserve took root in Vermont, and with the support of the local dive instructor community, helped develop a new and largely preservation-based approach to Vermont recreational diving. The same preservation path has been slower to develop in the New York waters of Lake Champlain.

In New York waters, the artifact collecting is more firmly established. The waters around Plattsburgh Bay and Valcour Island were the scene of two major naval battles, the Battle of Plattsburgh Bay (1814) and the Battle of Valcour Island (1776). The resulting artifact scatter became a great incentive for people to take up and continue diving. In the past, regional dive operators actively promoted the activity both locally, and as a means of attracting out-of-town dive groups to the area. Over the past four decades, literally thousands of artifacts have been recovered. Privately held artifact collections of museum quality material are currently housed in homes and garages all around region. The New York State Divers Association (NYSDA) while recognizing the preservation value of not collecting, still stages an annual Valcour Island dive weekend.

The discovery of the Valcour Island cannon by Ed Scollon provided a unique opportunity to demonstrate that mapping a submerged battlefield was possible. important goal, however, a second equally important opportunity emerged. The Valcour Bay Research Project had the potential to be a mechanism for significant sport diver involvement in a permitted archaeological project. Shortly after the 1999 discovery of the cannon, a meeting was held at LCMM with Ed Scollon, the diver who triggered the project; Art Cohn, LCMM director and coordinator of the Lake Champlain Underwater Historic Preserve; and Phil Lord, permit manager from the New York State Museum. The goal was to determine how best to configure the proposed project to achieve the greatest good. It was determined that by using the cannon as the zero point, we could establish grid squares on the bottomlands and begin systematically mapping the submerged American battle-line. However, we were also aware that a number of still active collectors had been utilizing metal detectors to work the Valcour Island site for many years. How should we deal with this active collecting? Clearly it violated New York State law, but the law was little known and had never been applied in an underwater context. What emerged from this discussion was a separate and equal project goal of protecting the integrity of the underwater sites by inviting all community sport divers, including the collecting divers to participate in an active, permitted archaeological project.

A permit was issued to Ed Scollon and LCMM by the New York State Museum to begin mapping an area encompassing a portion of the American line. Our method of study was to sub-divide the bottom into 50 by 50ft (232.3m²) areas to be examined by divers using hand-held metal detectors. The project's characteristics provided a good scenario for active participation by a large number of sport divers. The site was large, in fact, very large. Working at a water depth of approximately 50ft (15.2m), the maximum depth was modest. The bottom was a flat, soft mud which, while prone to silt-out conditions,



had limited archaeological sensitivity. As boring and non-descript as the bottom appeared, the sub-surface silt contained an important collection of Revolutionary War material. These characteristics provided a perfect opportunity for involving large numbers of sport divers. The divers would need to be comfortable in 50ft (15.2m) of cold water, and have good buoyancy control skills to minimize silting out the visibility, but with a modest level of experience, a large number of divers could be trained to actively participate in the project.

Ed Scollon, who invited many of his fellow dive buddies to participate in the project, led the 1999 effort. That first season Ed and the crew, supported by the LCMM, established the underwater grid system and began mapping the bottom. Everyone involved saw it as a good start to a long-term project. In 2000, Ed and the crew took the initiative to perform the bulk of the survey, but this year LCMM was able to schedule a weeklong participation of five members of its archaeological team. The LCMM crew worked with the local dive group to provide training in underwater archaeological techniques, learn the mapping process, and extend the area covered. The 2000 project was a success with everyone feeling a sense of participation in a project that was larger than themselves. One of the participants had been a diver who had collected in the Valcour Island area for more than twenty years, but his conversations with Ed had encouraged him to participate. At the conclusion of the project he was so pleased with the positive nature of working under the permit process, he inquired about getting his own permit for a similar study of the British battle line. While we would have preferred to incorporate this new initiative under the existing permit, it was agreed that encouraging the diver would be valuable, and a separate permit with LCMM providing institutional support was submitted.

During this time, there was a concern about the on-going activities of another group of divers who had recently begun collecting in the Valcour Island area. This created a dilemma for project participants. Ed Scollon was a State Trooper and in 2000 had been made a member of their boat patrol. Ed as a trooper had responsibility to enforce New York law and as a permit holder was concerned about protecting his assigned area. He was also sensitive about aggressively enforcing a law that had never been enforced on Lake Champlain, and the polarizing effect that this would have upon the dive community. We decided to open a dialogue with the divers and let them know our goals and direct concern for the permitted area. The conversations ranged from hard to cooperative, but at least everyone knew each other's positions. During the winter of 2000, a meeting of interested divers was held a Roger Harwood's home to allow Ed Scollon to make a presentation on his ongoing work. This presentation stressed the importance of a coordinated effort by all divers in the area, and did a great deal to help in the understanding of the project. As a result of this presentation, the seeds were planted that led to more complete participation and cooperation in the project.

Also during the winter of 2001 we began planning for the coming season and decided to attempt two ambitious project undertakings. To commemorate the 225th anniversary of the Battle of Valcour Island, we would stage a recovery of the artifacts already located



from the battle. This would meet the concerns of some project participants who believed that the materials located thus far were at some jeopardy from collectors. It also provided the opportunity for the project to reconnect the public to this important history. In addition, LCMM, after receiving a grant from the American Battlefield Protection Program of the National Park Service, planned a two-week field project involving many volunteer divers.

The successful artifact recovery was executed in late June and has been addressed in other parts of this report (see pg. 73). During the preparation for the recovery, divers who had not previously been involved with the VBRP offered to assist with recovery of the heavy artifacts from the permitted area. This was facilitated by Roger Harwood, a retired teacher and history enthusiast with lines of communication to both groups. In the course of the discussions, the outside group offered to help Ed with preparations to lift the heavy cannon pieces. This was a positive development and these divers provided great support for this aspect of the project.

A new dialogue was begun with the various parties as we tried to work through the pros and cons of various scenarios. It soon became clear to everyone involved with the project that there was a need to discuss the possibility of a unified permit for the entire Battle of Valcour area. It also became clear to everyone that no forward motion could take place unless any previously recovered artifacts were returned to their original positions in the lake. As the project progressed during the final week of the August 2001 survey, one of the great moments of the project happened. One evening, after a long day on the water, the "nonmembers" appeared at the VBRP camp. They stated that they had returned the previously recovered material back to the water prompting discussions about how we all might work together under a unified permit.

This action proved to be an energizing and validating event that had all the project participants confident that we could achieve a breakthrough in diver cooperation. We agreed that after the field project ended we would convene a meeting of all parties having an interest in the permitted project. The meeting took place at the home of Roger Harwood. Present were Ed Scollon, a permit holder for a portion of the American line; Tony Tyrell, a permit holder for the British line; Arthur Cohn, Director of the LCMM and co-permit holder with both Ed and Tony; John Tompkins, director of Clinton County Historical Museum and Association; and Greg Durocher and Dennis O'Neil, new diver/investigators cooperating in the project. Art Cohn acted as the meeting facilitator and laid out a proposed re-organization of the entire project and permit structure for comment.

LCMM proposed that the two existing permits be merged into one new umbrella permit to include the entire Battle of Valcour battle site. The new boundaries would be significantly larger than previously established and would incorporate all the areas currently being examined. The permit would be taken out in the name of LCMM and all the involved divers as project investigators. The Clinton County Historical Association also became another institutional partner. We would establish a standardized set of



archaeological, record keeping, and on-water procedures and all project participants would agree to follow them. No artifacts would be raised unless it was part of the preapproved permit process. A good discussion followed in which all participants had the opportunity to express their hopes and concerns. At the conclusion of the discussion it seemed that we had emerged to consensus to move forward in the future as one integrated group. In doing so, some very talented and competent divers have been added to the VBRP.

After allowing some time for reflection, a memorandum of understanding was circulated to the participants and all responded with agreement to the key elements of the new permit format:

A new permit application will be drafted by LCMM. We will coordinate with New York State officials and project participants to facilitate this process.

A report summarizing the project's results will be prepared for all the agencies sponsoring the project.

Conservation on the 2001 recovered artifacts will be continued

Work will continue with the New York Office of General Services to establish better geographic references

Project participants will continue their public education and outreach presentations throughout the community

A public exhibit about the Battle of Valcour and the Valcour Bay Research Project incorporating the 2001 recovered material will be developed to open at LCMM in June and the Clinton County Historical Museum in November

Proposals for 2002 project funding will be developed, and presuming that effort is successful, it will lead to an artifact recovery and conservation of selected additional material for Spring 2002.

The enlarged project team will stage an additional two weeks of survey and mapping fieldwork in August 2002.

Looking forward, the participants of the VBRP are poised to enlarge, consolidate, and maximize their efforts. In December 2001 a permit application was submitted to the NYSM outlining the new structure and naming the VBRP's additional participants. Researchers are only now beginning to fully realize the archaeological potential of systematically surveying significant portions of this submerged battlefield. Thus far the results, both archaeologically and in regards to incorporating local volunteer divers into the survey, have exceeded all of the principle investigators' expectations. Future years of research will undoubtedly lead to a greater understanding of the events of October 11, 1776 and to a more secure future for the preservation of the battlefield.

BIBLIOGRAPHY

Abandoned Shipwreck Act of 1987 (43 U.S.C. §§ 2101-2106).

Allen, Ethan

1807 A Narrative of Colonel Ethan Allen's Captivity. Thomas and Thomas, Walpole, NH.

Anderson, R.K., Jr.

1988 Guidelines for Recording Historic Ships. Historic American Buildings Survey/Historic American Engineering Record, National Park Service, U.S. Department of the Interior, Washington, DC.

Arnold. Benedict

- 1775 Letter to Massachusetts Committee of Safety, 19 May 1775. In *Naval Documents*. U.S. Government Printing Office, Washington, DC.
- 1776a Letter to Horatio Gates, 21 September 1776. In *Naval Documents*. U.S. Government Printing Office, Washington, DC.
- 1776b Letter to Philip Schuyler, 12 October 1776. In *Naval Documents* 6: 1235-1237. U.S. Government Printing Office, Washington, DC.
- 1776c Letter to Philip Schuyler, 15 October 1776. In *Naval Documents* 6:1276. U.S. Government Printing Office, Washington, DC.

Barnard, S.

n.d. Journal of Major Salah Barnard. MS. Fort Ticonderoga Museum Library.

Barranco, A. Peter, Jr. et. al.

1999 Lake Champlain, Lake George, and the Upper Richelieu River Naval and Military Vessel Inventory 1742-1836. Lake Champlain Maritime Museum, Basin Harbor, VT.

Bell. Peter

1772 A map of the British dominions in North America, according to the Treaty in 1763. G3300 1763.B3 Vault. Library of Congress Geography and Map Division, Washington DC.

Bellico, Russell P.

1992 Sails and Steam in the Mountains: A Maritime and Military History of Lake George and Lake Champlain. Purple Mountain Press, Ltd., Fleischmanns, New York.

Bellesiles, Michael A.

1993 Revolutionary Outlaws. University Press of Virginia, Charlottesville, VA.

Bergen, Jenifer, Trudy Caswell, Christine Mazzaferro, and Anthony Scuderi.



1988 Raising the Philadelphia. *Lake Champlain Horizons* 1: 4-6, 12, 15.

Biggar, H.P. (ed.)

1925 The Works of Samuel De Champlain, Volume 2. The Champlain Society, Toronto.

Boston Gazette and Country Journal

1758a 20 November.

1758b 28 August.

Bratten, John R.

1997 *The Continental Gondola* Philadelphia. Ph.D. dissertation, Department of Anthropology, Texas A&M University, College Station Texas.

Burgoyne, John

1780 State of the Expedition from Canada. London

Canada, National Archives

A View of New England Armed Vessels, on Valcure Bay on Lake Champlain, 11 October 1776. Charles Randall, editor. National Archives of Canada C-13202, Ottawa, Canada.

Carleton, Guy

1776a Letter to John Burgoyne, 12 October 1776. In *Naval Documents* 6:1272-1274. U.S. Government Printing Office, Washington, DC.

1776b Letter to John Burgoyne, 14 October 1776. In *Naval Documents* 6:1272-1274. U.S. Government Printing Office, Washington, DC.

Caruana, Adrian B.

1997 The History of English Sea Ordnance 1523-1875. vol. II. Jean Boudroit Publications, East Essex.

Champion, Henry

1891 The Journal of Colonel Henry Champion. In *Champion Genealogy* by Francis Bacon Trowbridge. F.B. Trowbridge, New Haven, CT.

Coast and Geodetic Survey, NOAA

1988 Cumberland Head to Four Brothers Islands. Chart no. 14782. U.S. Department of Commerce, National Oceanic and Atmospheric Administration (NOAA), National Ocean Service, Coast and Geodetic Survey, Washington, D.C.

Cohn, Arthur, Laurie Eddy, Lee Petty, and Erick Tichonuk

1996 Zebra Mussels and Their Impact on Historic Shipwrecks. Lake Champlain Basin Program, Grand Isle, VT.



Cohn, Arthur and Adam Kane

2002 Spitfire *Management Plan: Phase One Draft Report*. Lake Champlain Maritime Museum, Basin Harbor, VT.

Coolidge, G.O.

1989 French Occupation of the Champlain Valley from 1609 to 1759. Hargor Hill Books, Mamaroneck, NY.

Cronyn, J.M.

1990 The Elements of Archaeological Conservation. Routledge, London and New York.

Dean, M., B. Ferrari, I. Oxley, M. Redknap, and K. Watson (editors)

1995 Archaeology Underwater: The NAS Guide to Principles and Practice. Nautical Archaeology Society, Portsmouth, UK.

Delage, D.

1993 Bitter Feast: Amerindians and Europeans in Northeastern North America, 1600-64, translated by Jane Brierley. University of British Columbia Press, Vancouver.

Douglas, Charles

1776 Letter to Philip Stephens, 21 October 1776. In *Naval Documents* 6:1334. U.S. Government Printing Office, Washington, DC.

Dunn, S.W.

1994 *The Mohicans and Their Land 1609-1730*. The Purple Mountain Press, Fleischmanns, NY.

Fernow, Berthold (ed.)

1887 Documents Relating to the Colonial History of the State of New York. Vol. XV. Weed, Parsons and Co., Albany, NY.

Flemming, N.C. and M.D. Max

1996 Scientific Diving: A General Code of Practice. 2nd editon. Best Publishing, Flagstaff AZ.

Gates. Horatio

1776 Letter to Philip Schuyler, 15 October 1776. In *Naval Documents* 6:1276. U.S. Government Printing Office, Washington, DC.

Goldstein, Erik

2000 *The Socket Bayonet in the British Army 1687-1783.* Andrew Mowbray Publisher, Lincoln, Rhode Island.



Green, J.N.

1990 Maritime Archaeology: A Technical Handbook. Academic Press, San Diego, CA.

Haldimand Papers,

n.d. Endorsed List of Vessels. PRO CO 5/62, UP microfilm reel 7. frame 446.

Hamilton, D.L.

1996 Basic Methods of Conserving Underwater Archaeological Material Culture. U.S. Department of Defense, Legacy Resource Management Program, Washington, D.C.

Haviland, W.A. and M.W.Power

- 1981 *Original Vermonters: Native Inhabitants, Past and Present.* University Press of New England, Hanover, New Hampshire.
- 1994 Original Vermonters: Native Inhabitants, Past and Present. Revised and expanded edition. University Press of New England, Hanover, New Hampshire.

Hawks, J.

1911 Orderly Book and Journal of Major John Hawks 1759-1760. New York Society of Colonial Wars.

Hill. H.W.

1913 The Champlain Tercentenary: First Report of the New York Lake Champlain Tercentenary Commission, 2d. ed. J.B. Lyon Company, State Printers, Albany.

Hill, Ralph Nading

1977 Lake Champlain, Key to Liberty. The Countryman Press, Taftsville, VT.

Lake Champlain Basin Program

1998 State of the Lake. Lake Champlain Basin Program, Grand Isle, VT.

Le Rouge, Georges-Louis

1755 Vue de Quebec, capitale du Canada. Library of Congress Geography and Map Division, Washington, DC.

Lipke, P., P. Spectre, and B.A.G. Fuller (editors)

1993 *Boats: A Manual for Their Documentation*. American Association for State and Local History, Nashville, Tennessee.

Maguire, J. Robert

1978 Dr. Robert Knox's Account of the Battle of Valcour, October 11-13, 1776. *Vermont History* 3.



Mahan, Alfred Thayer

1969 The Major Operations of the Navies in the War of American Independence. Reprint of 1913 edition. Greenwood Press, NY.

McConnell, David

1988 British Smooth-Bore Artillery: A Technological Study. Parks Canada, Ottawa, Ontario.

Middlekauf, Robert

1982 The Glorious Cause. Oxford University Press, NY.

Miller, J. W. (editor)

1991 *NOAA Diving Manual: Diving for Science and Technology*. 2nd edition. National Oceanic and Atmospheric Administration, Bethesda, MD.

National Park Service

1983 Archeology and Historic Preservation: Secretary of the Interior's Standards and Guidelines. *Federal Register* 48(190). Washington, DC.

Neumann, George C.

1991 Swords and Blades of the American Revolution. Rebel Publishing Co. Texarkana, Texas.

New York Archaeological Council

1994 Standards for Cultural Resource Investigations and the Curation of Archaeological Collections in New York State. Ms on file, New York State Office of Parks, Recreation, and Historic Preservation, Waterford, NY.

O'Callaghan, E.B.

1850 The Documentary History of the State of New York. Weed, Parson, Albany, NY.

Oswald, Eleazar

1775 Journal of Eleazar Oswald, May 1775. In *Naval Documents*. U.S. Government Printing Office, Washington, DC.

Proud

1759 A North View of Fort Frederic or Crown Point. Royal Magazine, London.

Randall, Willard S.

1990 Benedict Arnold. William Morrow and Company, New York, NY.

Ritchie, William A.

1995 *The Archaeology of New York State*, revised edition. Purple Mountain Press, Fleischmanns, NY.

Sabick, Christopher, Anne Lessmann, Scott McLaughlin



2000 Lake Champlain Underwater Cultural Resources Survey, Volume II: 1997 Results, Volume III: 1998 Results. Lake Champlain Maritime Museum, Ferrisburgh, VT.

Sayer R., and J. Bennett

1776 A Description of the Engagement on Lake Champlain. MS on file, Wilbur Collection, University of Vermont.

Singley, K.

1988 Conservation of Archaeological Artifacts from Freshwater Environments. Lake Michigan Maritime Museum, South Haven, Michigan.

Snow, D.R.

1994 The Iroquois. Blackwell Publishers, Inc., Cambridge, MA.

Steffy, J.R.

1994 Wooden Shipbuilding and the Interpretation of Shipwrecks. Texas A&M University Press, College Station, TX.

Sullivan, John

1776 Letter to George Washington, June 24, 1776. In *Naval Documents* 5: 701-702. U.S. Government Printing Office, Washington, DC.

Thompson, Zadock

1842 History of Vermont. Chauncey Goodrich, Burlington, VT.

Townsend, John

1776 A Return of the Fleet Belonging to the United States of America on Lake Champlain Under the Command of Brigadier General Arnold... Ticonderoga October 22nd, 1776. MS from the collection of the Lake Champlain Maritime Museum.

Trumbull, John

1841 Autobiography. New York, NY.

United Nations Education, Scientific and Cultural Organization

2001 Annex Rules Concerning Activities Directed at Underwater Cultural Heritage. Paris.

Wells, Bayze

1776 Journal of Bayze Wells of Farmington, Connecticut. Collections, Connecticut Historical Society, Hartford, CT.

Wilson, Commissary

1857 Commissary Wilson's Orderly Book, 1759. J. Munsell, Albany.



Zaboly, Gary S. (ed.)

1993 A Royal Artillery Officer with Amherst: The Journal of Captain-Lieutenant Henry Skinner May-28 1759. *The Bulletin of the Fort Ticonderoga Museum* 15.



APPENDIX 1: GLOSSARY

Aft Near or at the stern of a vessel.

Amidships The middle of a vessel.

Archaeological Site Locations where signs of human activity are found.

Archaeology A subdiscipline of anthropology involving the study of the human past through its material remains.

Artifact Any object used or manufactured by humans.

Bateau (plural bateaux) A lightly built, flat-bottomed, double-ended boat.

Bathymetry Data through study and examination of water depths

Bedrock A mining term for the unweathered rock below the soil

Boat An open vessel, usually small and without decks, intended for use in sheltered water.

Brig A two-masted vessel square-rigged on both fore and main masts.

Cultural Resource A nonrenewable historical resource such as archaeological sites, artifacts, and standing structures.

Cutter A single-masted fore-and-aft rigged sailing vessel with a running bowsprit, mainsail, and two or more headsails.

Deck A platform extending horizontally from one side of a ship to the other.

Epilimnion The layer of water above the thermocline

Escarpment the steeper slope of a geomorphological unit consisting of a gently inclined surface parallel to the dip of the bedding planes.

Fault A fracture in rock along which there has been an observable amount of displacement

Fore Located at the front of a vessel.

Fore-and-aft From stem to stern, from front to back, oriented parallel to the keel.

Galley A shallow-draft vessel that is propelled by sails or oars.



Gneiss A term applied to banded rocks formed during high-grade regional metamorphism.

Gondola A large, flat-bottomed, double-ended vessel propelled by oars or sails.

Gunboat see Gondola.

Harbor A safe anchorage, protected from most storms; may be natural or manmade; a place for docking and loading.

Historic The period after the appearance of written records for a given region. For the Champlain Valley this date is AD 1609.

Hold The lower interior part of a ship, where the cargo is stored.

Hull The structural body of a vessel, not including the superstructure, masts, or rigging.

Hull plank A thick board used to create the outer shell of a hull.

Hypolimnion The layer of water below the thermocline

Inboard Toward the center of the vessel.

Keel The main longitudinal timber upon which the framework or skeleton of a hull is mounted; the backbone of a hull.

Keelson An internal longitudinal timber, fastened on top of the frames above the keel for additional strength.

Knee An L-shaped timber used to strengthen the junction of two surfaces on different planes.

Outboard Outside or away from the center of a vessel's hull.

Plank A thick board used as sheathing on a vessel.

Port The left side of a vessel when facing forward.

Primary Source An artifact, document, or individual that provides information based on personal observations. A firsthand account.

Provenience The location of an artifact within an archaeological site.

Quagga Mussels a small freshwater mollusk native to the Eurasian Caspian and Black



Seas.

Radeau (plural **radeaux**) A flat-bottomed barge partially enclosed by inward sloping sides, propelled by both sails and oars, and carrying heavy guns.

Rigging Hardware and equipment that support and control the spars and sails of a vessel.

Schooner A fore-and-aft-rigged sailing vessel with two or more masts.

Seiche The oscillation of the water of a lake, bay, etc., caused by wind or earthquake.

Shallop a small vessel with a single mast, fore-and-aft rigged.

Sloop A single-masted, fore-and-aft-rigged sail boat.

Spar A pole used to help support the sail of a vessel.

Spike A large nail.

Starboard The right side of a vessel when facing forward.

Stern The after end of a vessel.

Strake A continuous line of planks, running bow to stern.

Timber In a general context, all wooden hull members; specially those that form the framework or skeleton of the hull.

Underwater archaeology The archaeological study of submerged cultural resources.

Underwater cultural resource A nonrenewable historical resource that partially or entirely lies below water, such as submerged prehistoric archaeological sites, artifacts, bridges, piers, wharves, and shipwrecks.

Veligers Zebra mussels during the juvenile stage of their lifecycle.

Vessel A watercraft, larger than a rowboat, designed to navigate on open water.

Zebra Mussels a small freshwater mollusk native to the Eurasian Caspian and Black Seas.





APPENDIX 2: ABBREVIATIONS

ABPP: American Battlefield Protection Program

AD: Anno Domini (in the year of the Lord)

AM: ante meridiem (before noon) **A&M**: Agriculture and Mechanics

A.B.: Artium Baccalaureus (Bachelor of Arts)

A.S.: Associates of Science **ASA**: Abandoned Shipwreck Act

B.A.: Baccalaureus Artium (Bachelor of Arts)

BC: before Christ

BP: before present (1950) **B.S.**: Bachelor of Science

°C: Celsius c.: circa

CCHA: Clinton County Historical Association

cm: centimeter

CMS: Champlain Maritime Society **CPR**: cardiopulmonary resuscitation

DC: District of Columbia

ed.: edition

e.g.: exempli gratia (for example) **EPA**: Environmental Protection Agency

et al.: et alii (and others)

°F: Fahrenheit

ft: feet

GPS: Global Positioning System

hp: horsepower

i.e.: id est (that is [to say])

in: inch

Inc.: incorporated kHz: kilohertz km: kilometer

km²: square kilometers

LCBP: Lake Champlain Basin Program
LCMM: Lake Champlain Maritime Museum
LCT: Lake Champlain Transportation

LCT: Lake Champlain Transportation

LCTC: Lake Champlain Transportation Company

L: liter m: meter

M.A.: Magister Artium (Master of Arts)

mi: mile

mi²: square miles Ms.: manuscript



NAD: North American Datum

NAUI: National Association of Underwater Instructors

NHC: Naval Historical Center

n.d.: no date

No. or no.: number

NOAA: National Oceanic and Atmospheric Administration

NPS: National Park Service

NY: New York

NYDEC: New York Department of Environmental Conservation

NYOPRHP: New York Office of Parks, Recreation, and Historic Preservation

NYS: New York State

NYSDA: New York State Diver's Association

NYSM: New York State Museum

p.: page

Ph.D.: *Philosophiae Doctor* (Doctor of Philosophy)

pp.: pages

PM: post meridiem (after noon)

RV: research vessel

SRB: Sulfur reducing bacteria **TAMU**: Texas A&M University

UNESCO: United Nations Education, Scientific and Cultural Organization

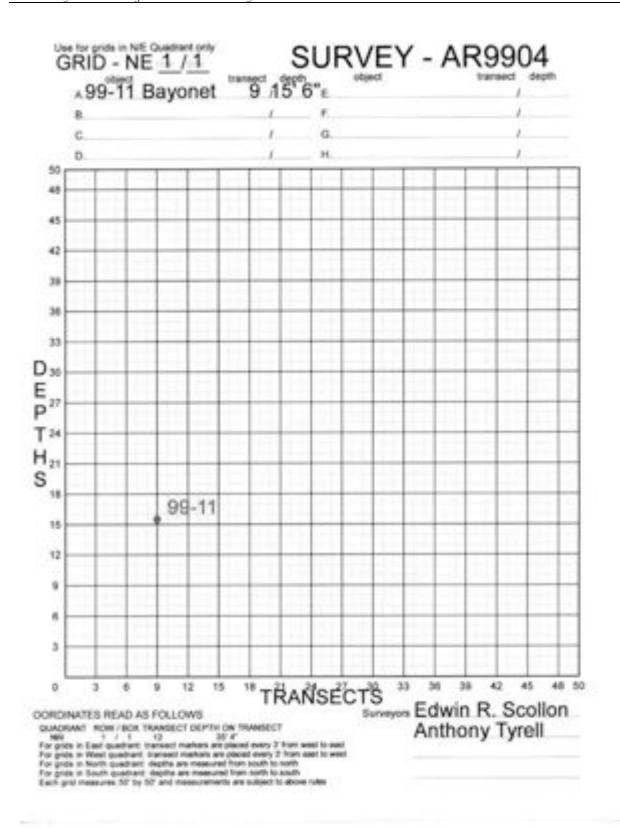
U.S.: United States of America

USGS: United States Geological Survey **UTM**: Universal Transverse Mercator **VBRP**: Valcour Bay Research Project

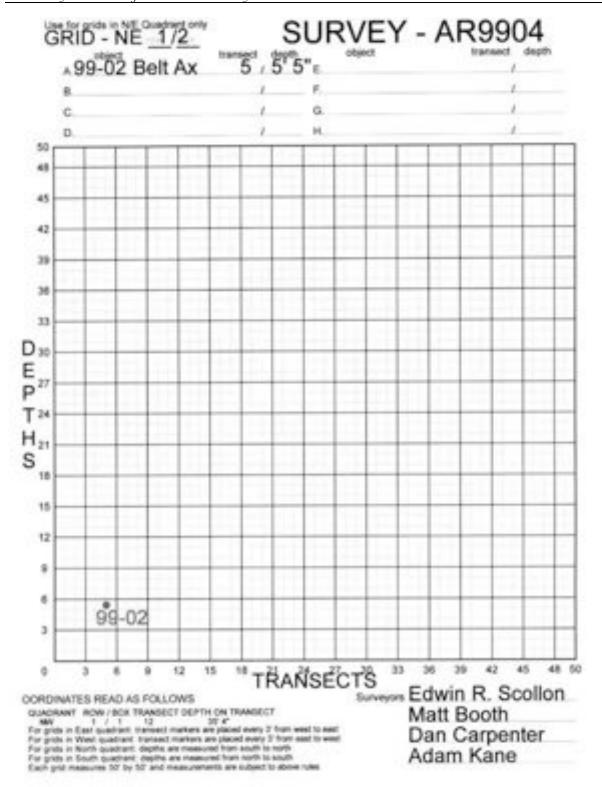
VT: Vermont

APPENDIX 3: GRID SQUARE MAPS

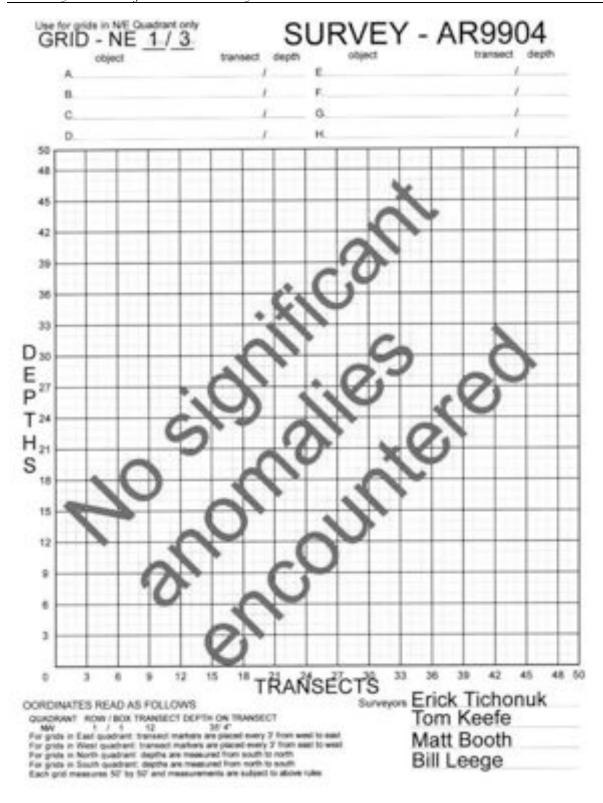




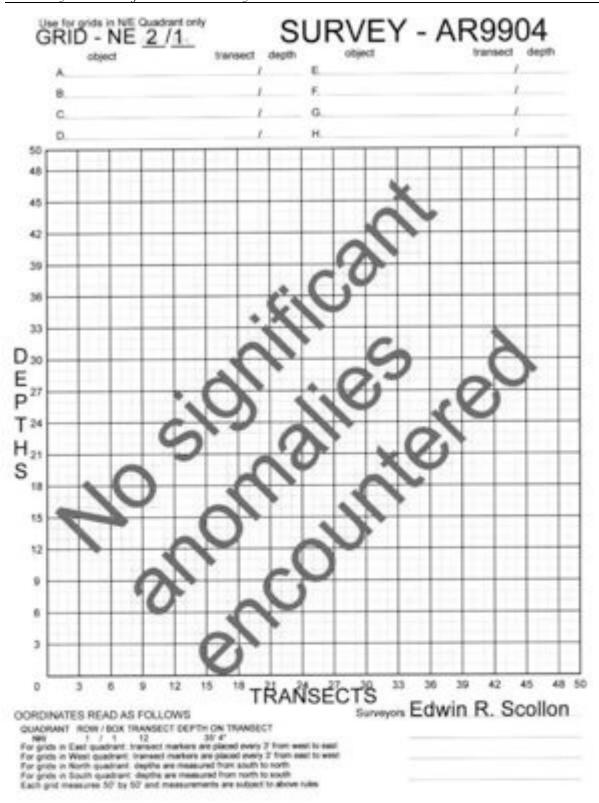




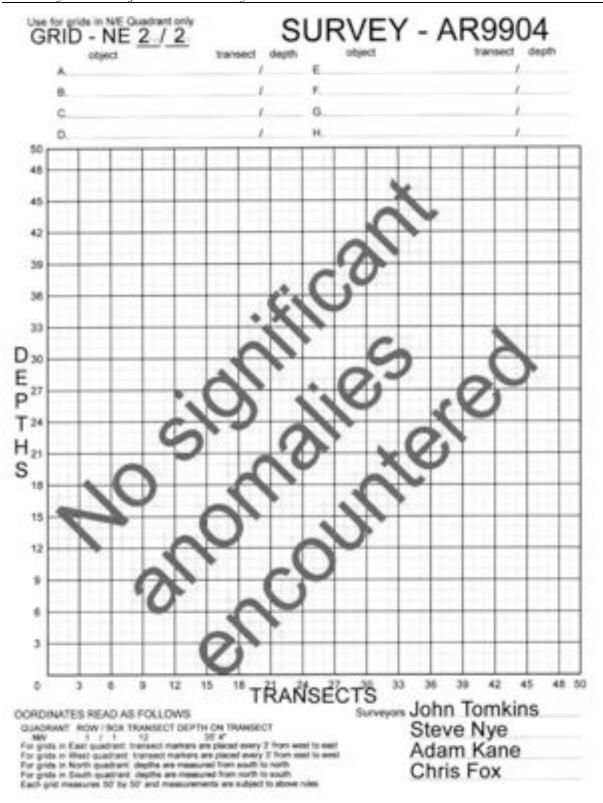




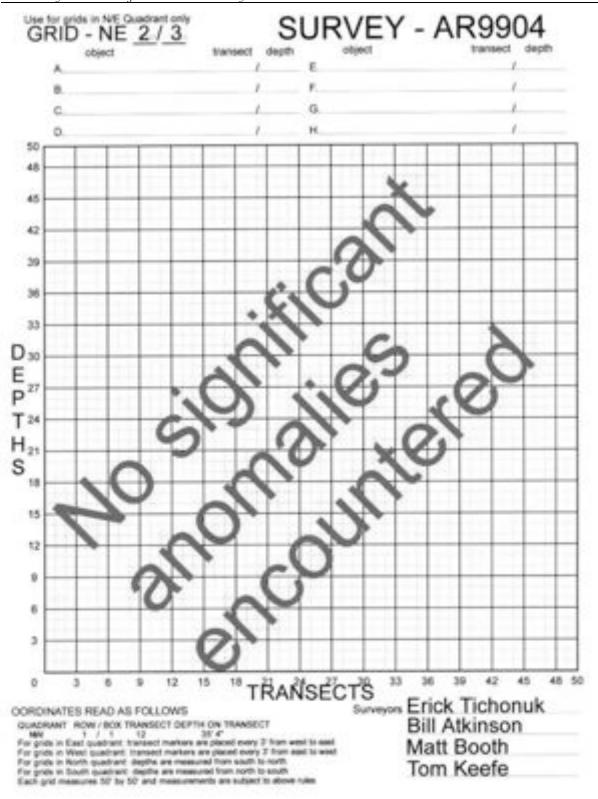




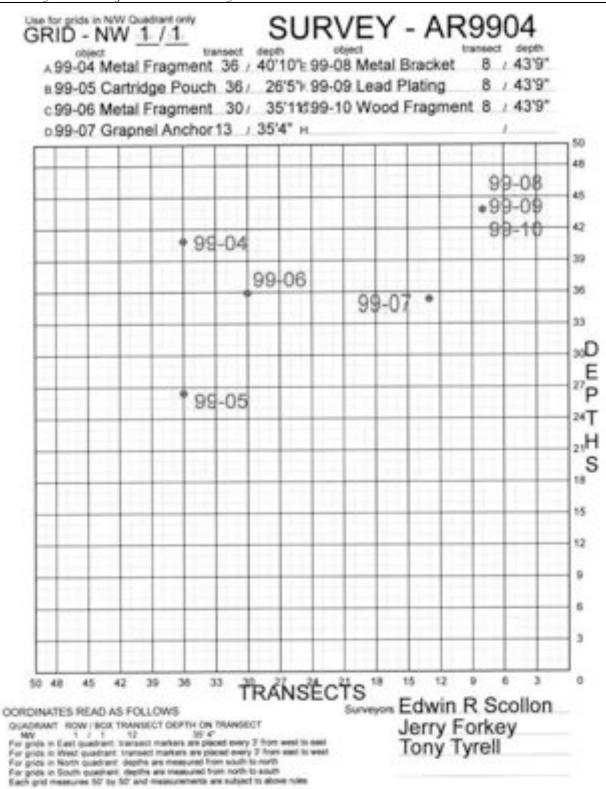




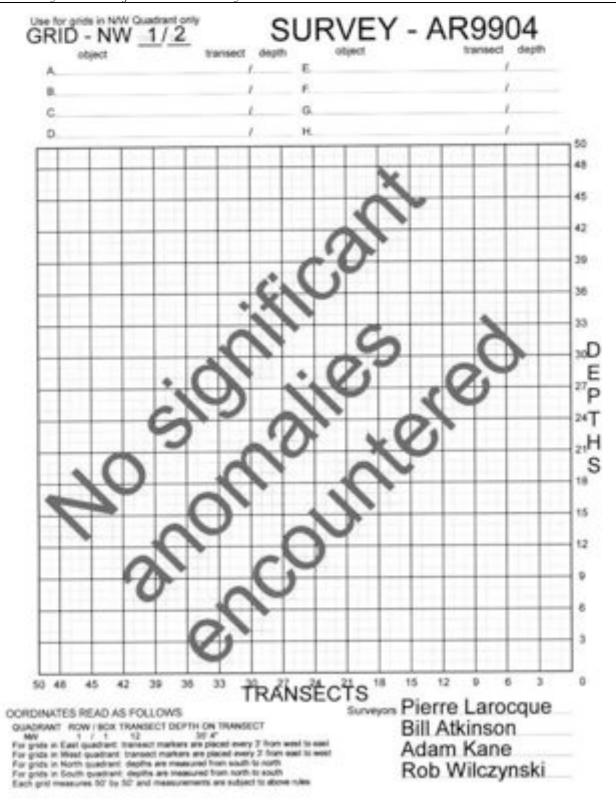




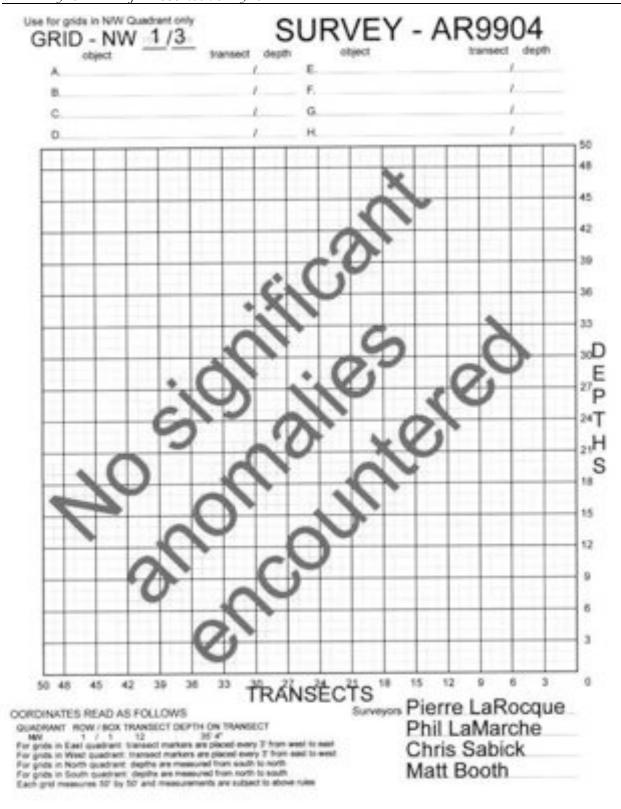




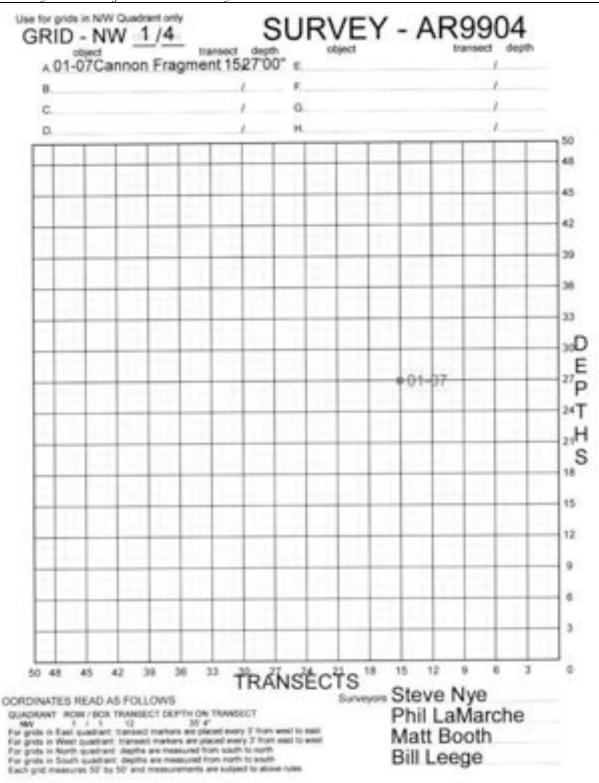




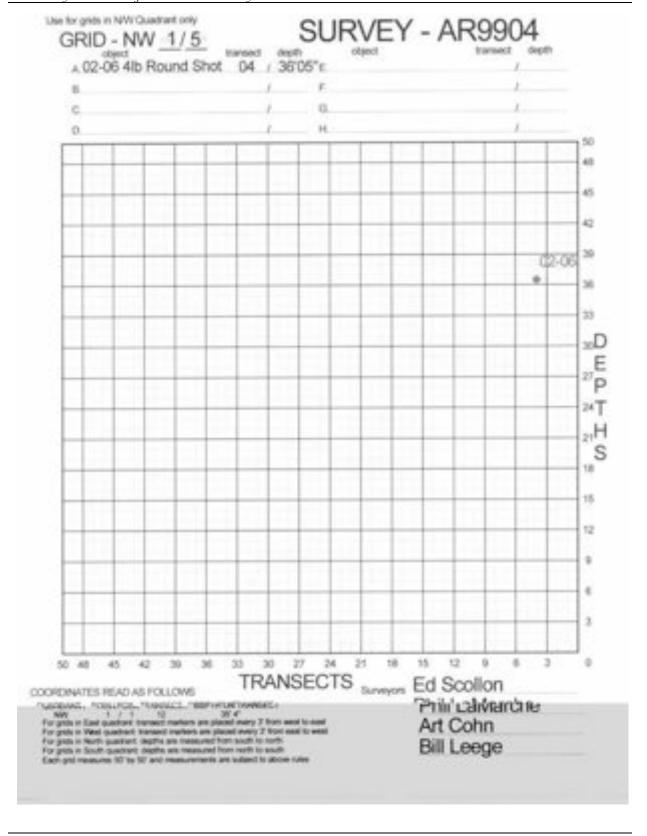




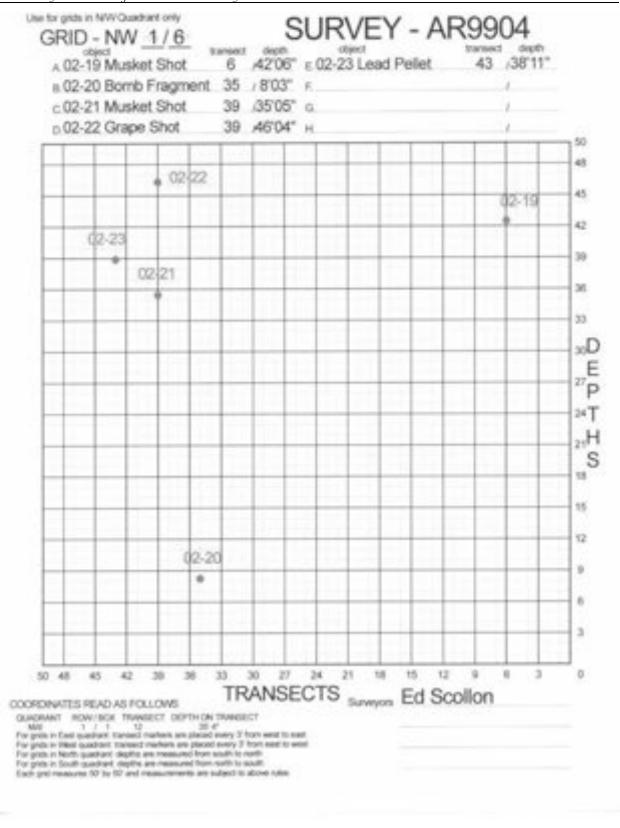




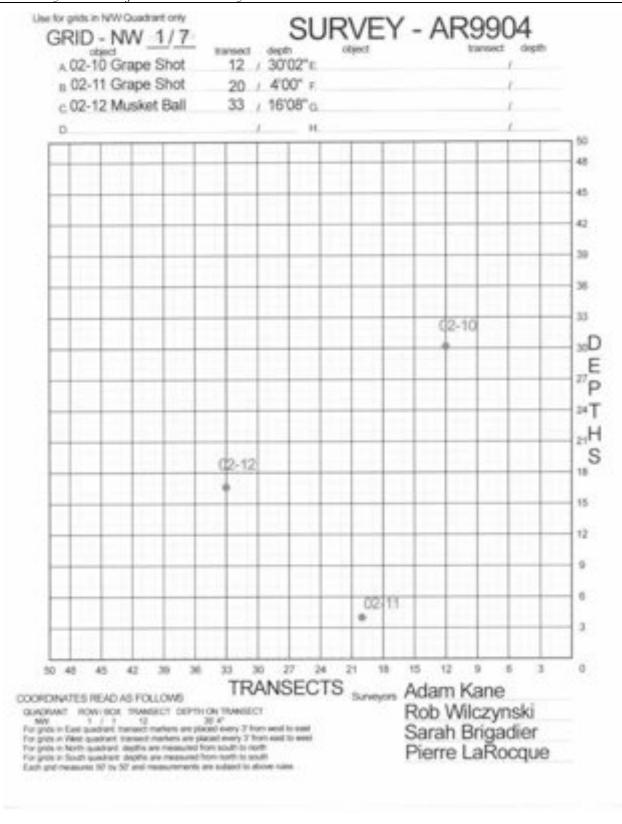




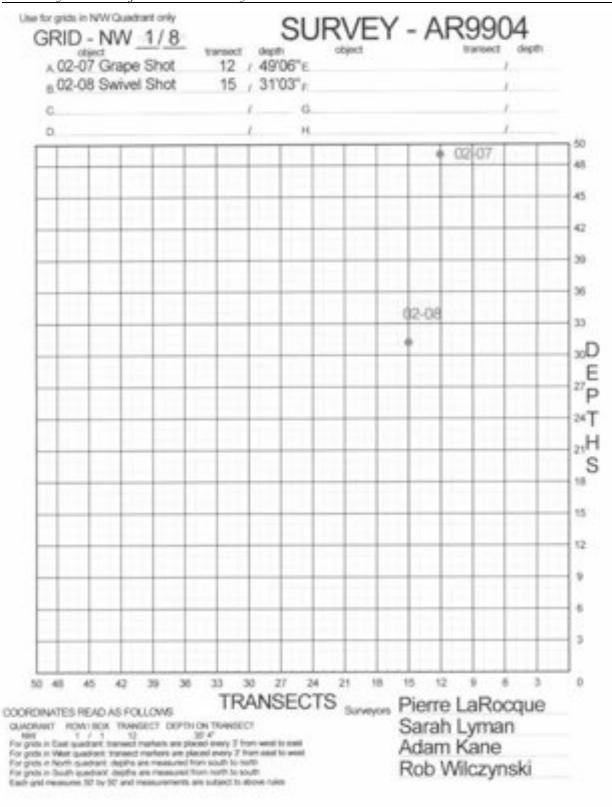




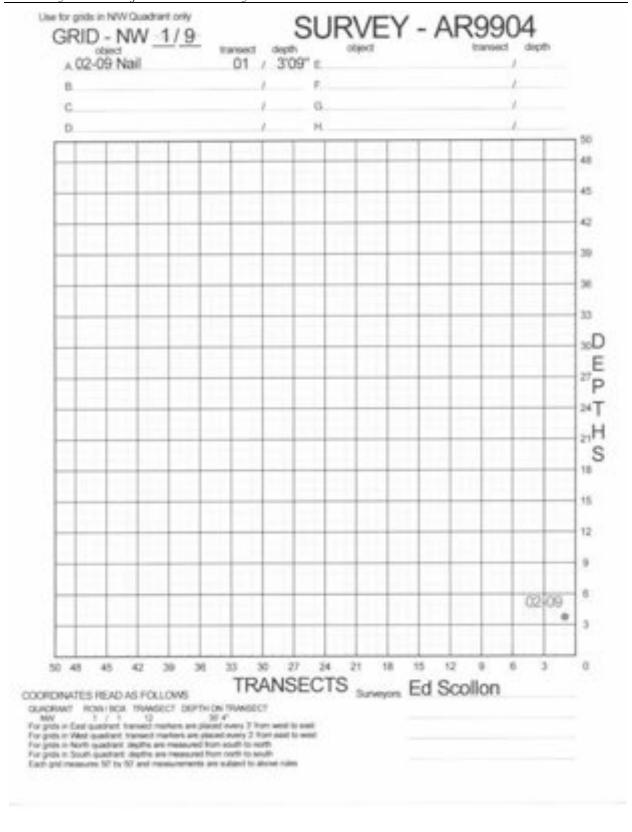




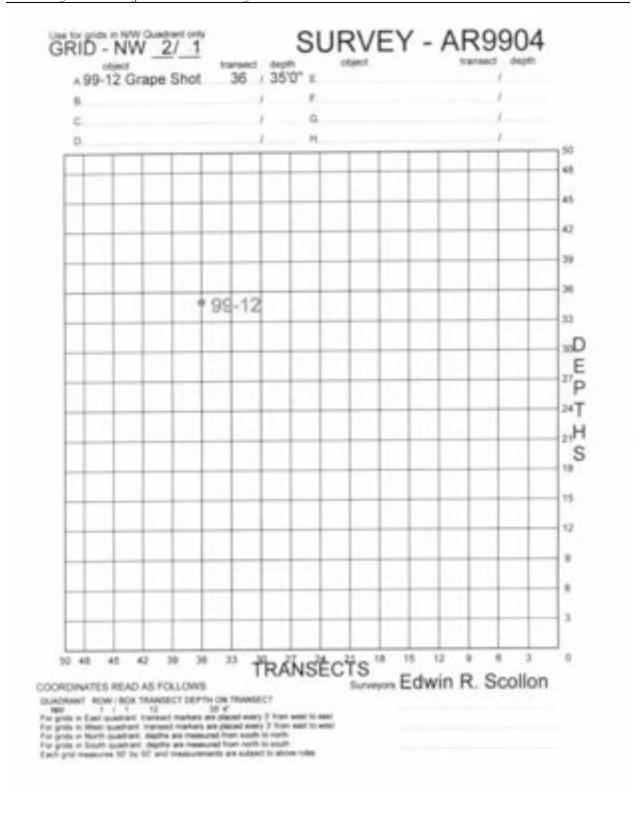












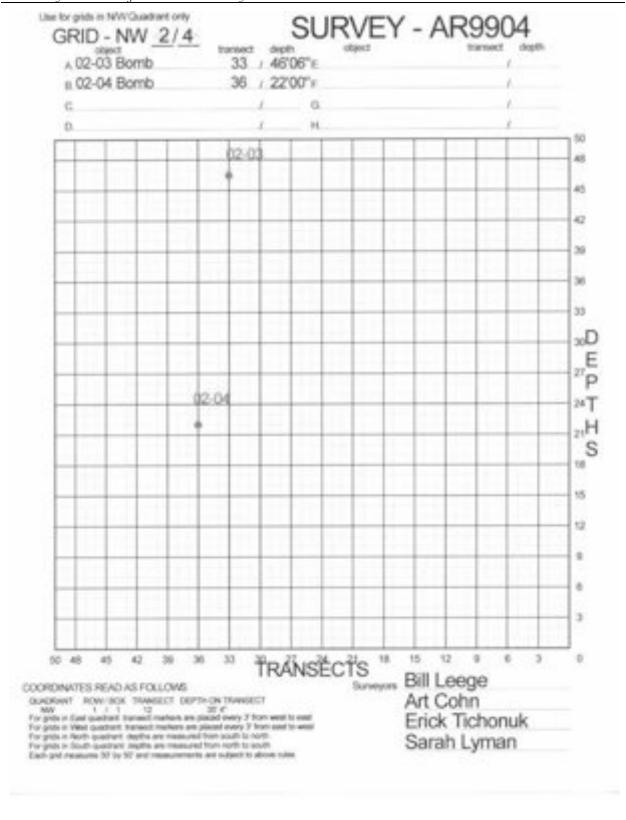












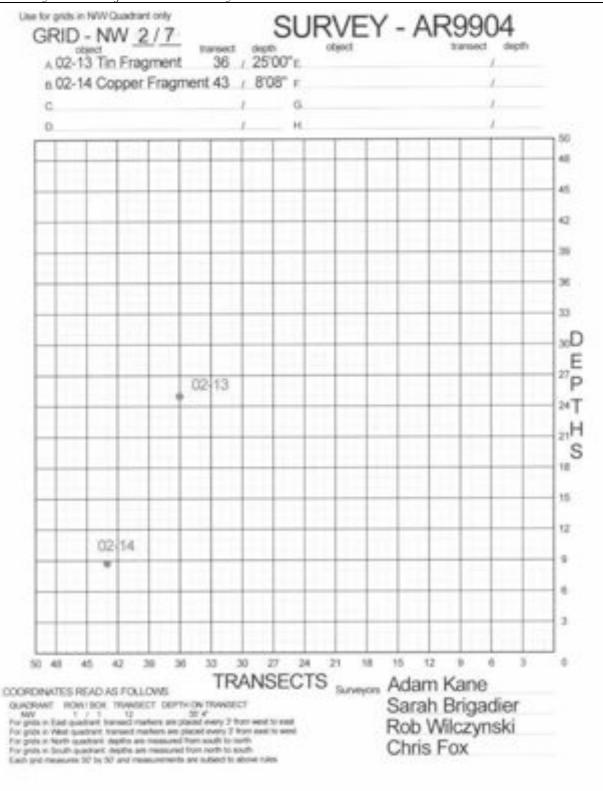




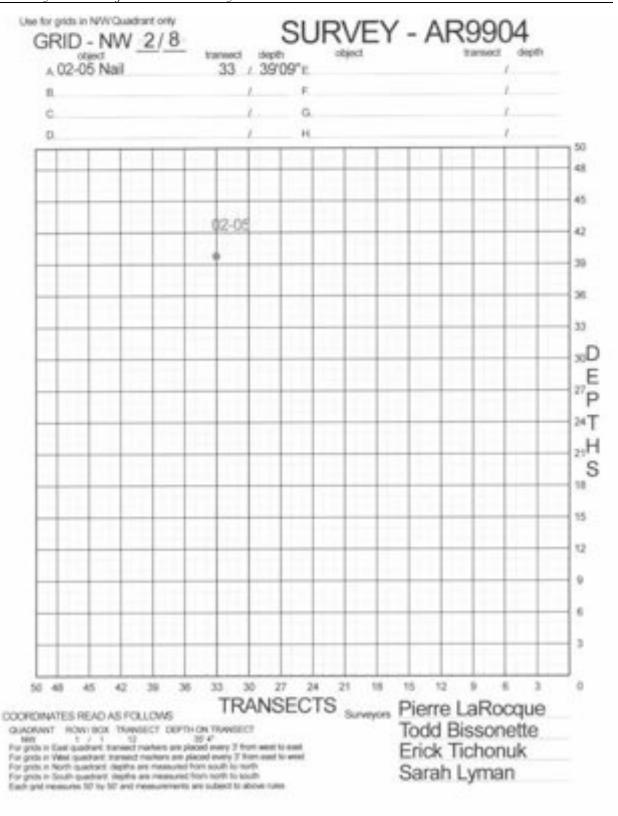




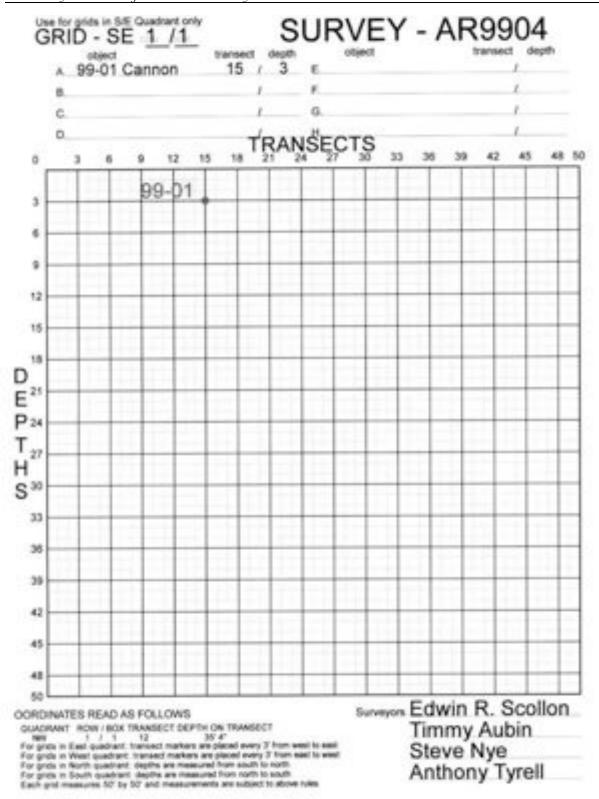




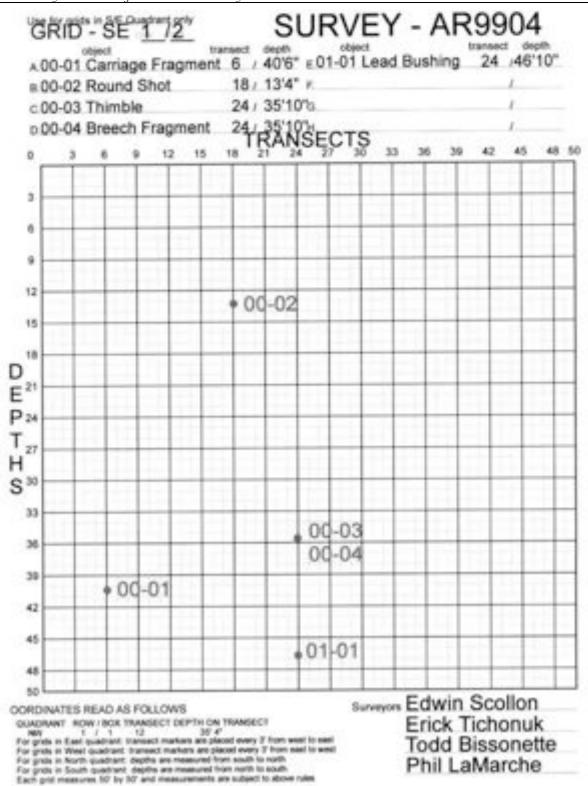




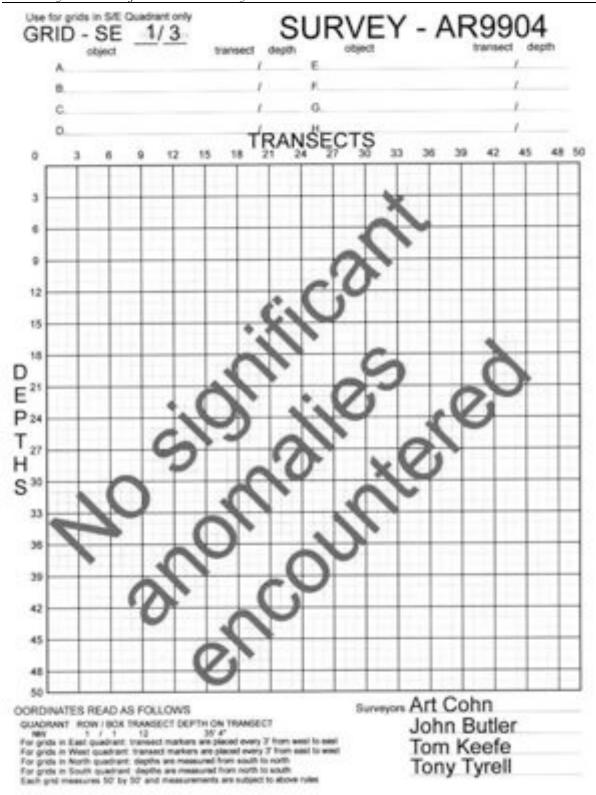




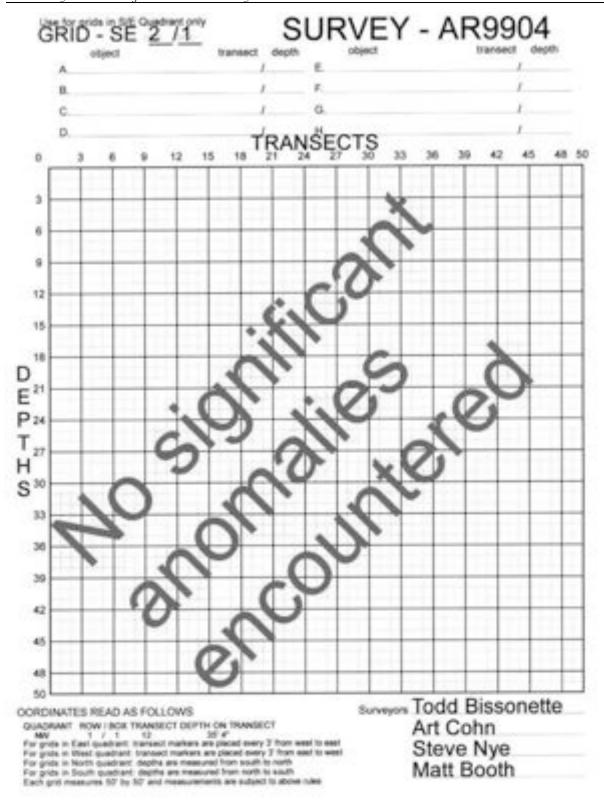




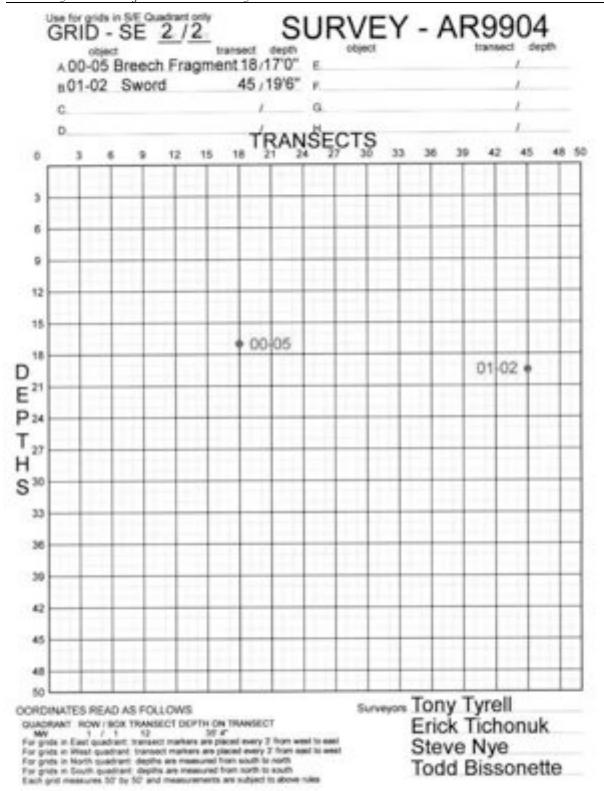




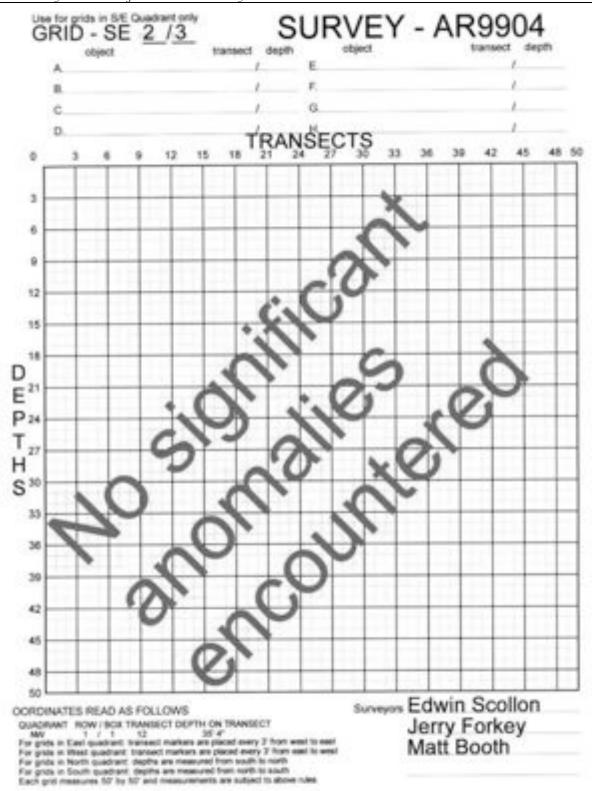




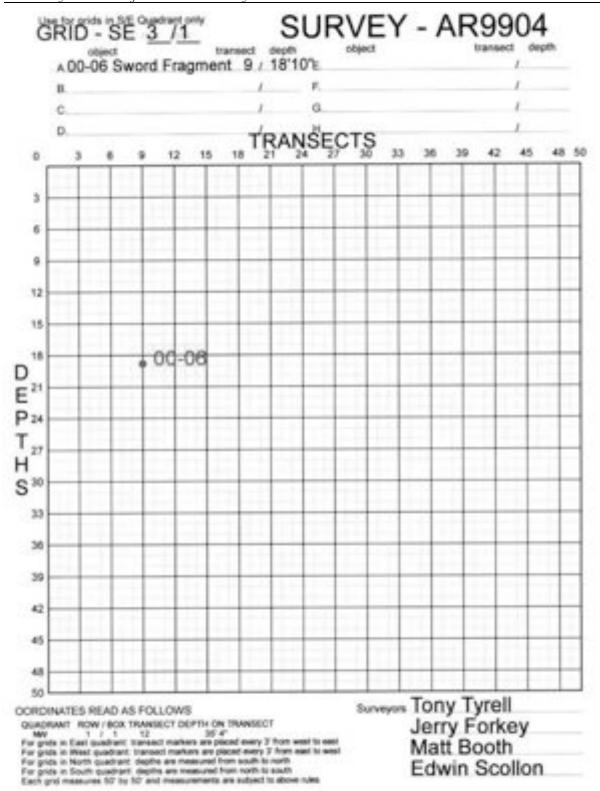




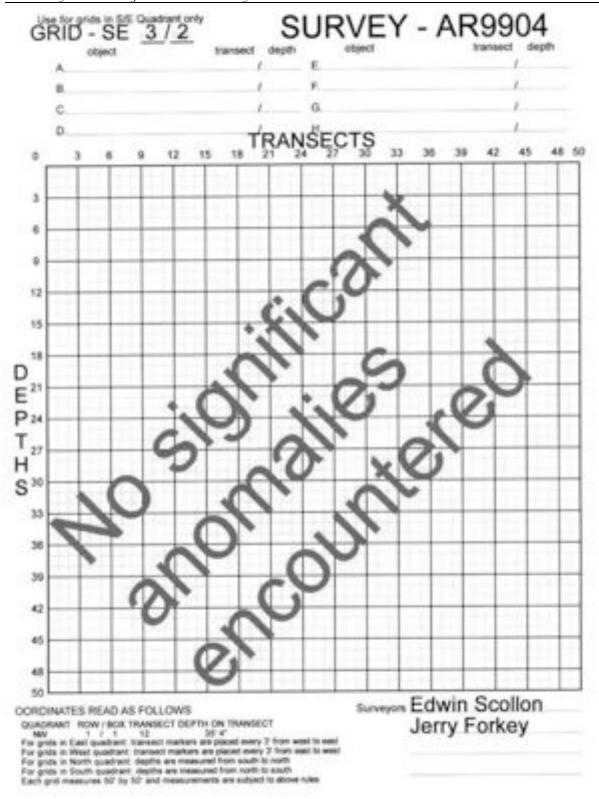




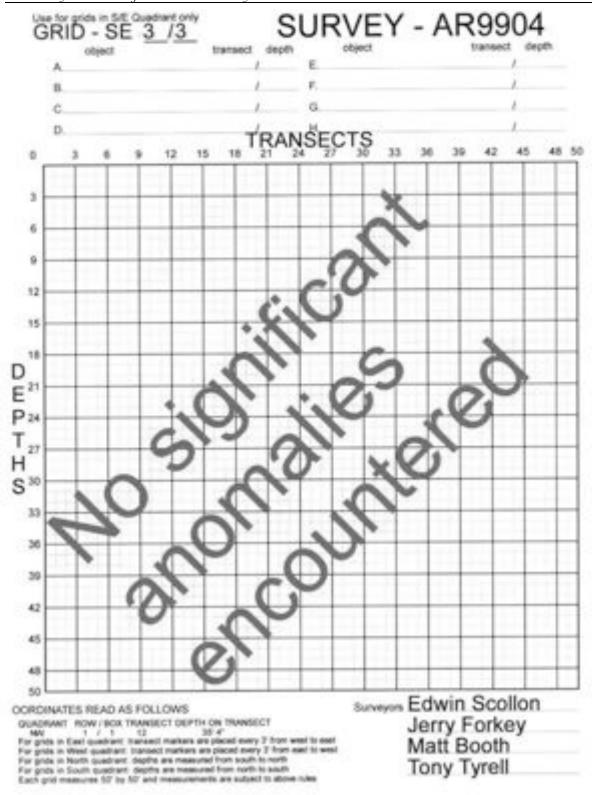


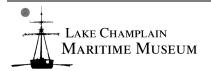


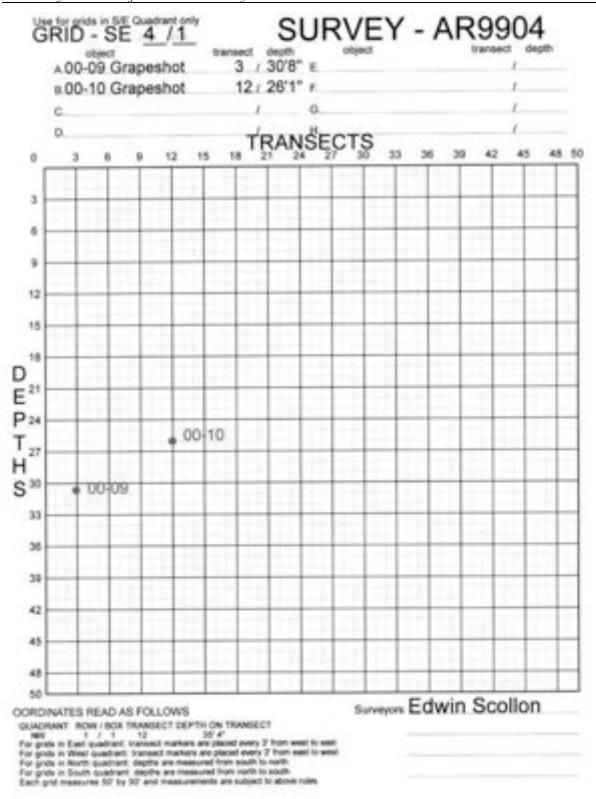




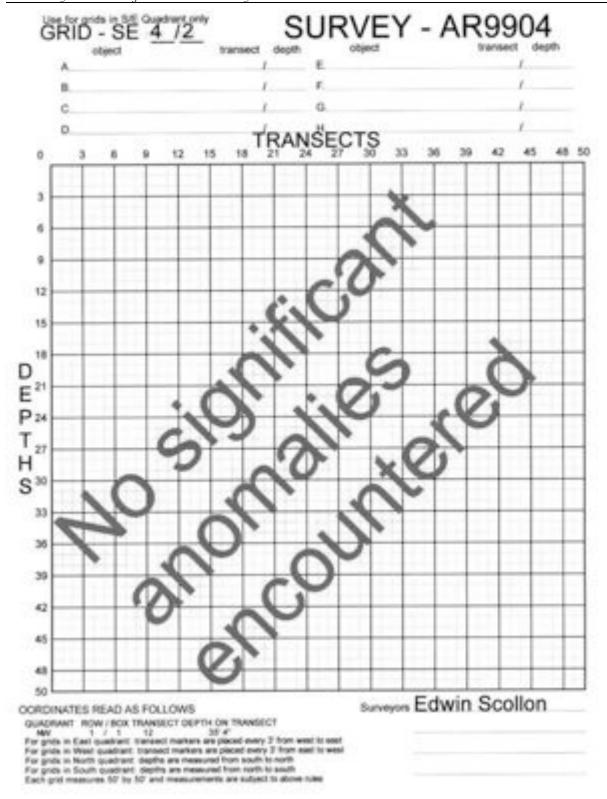




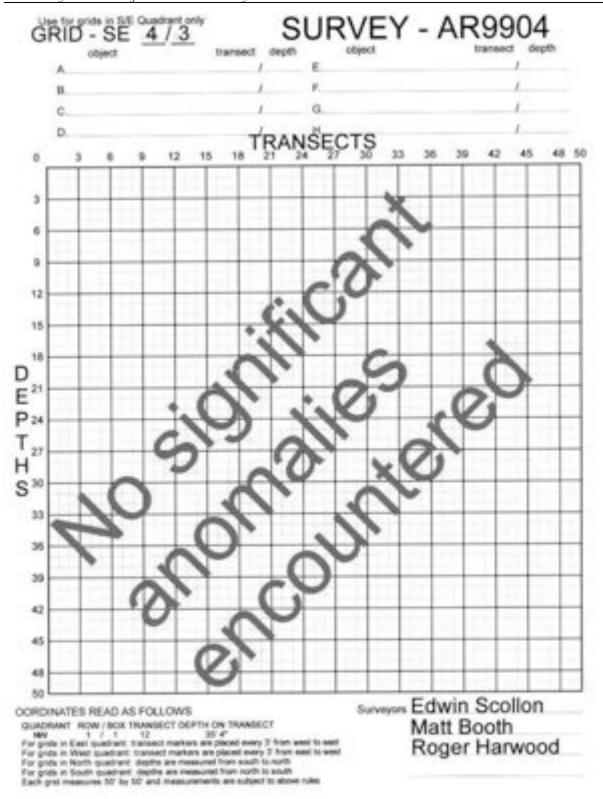




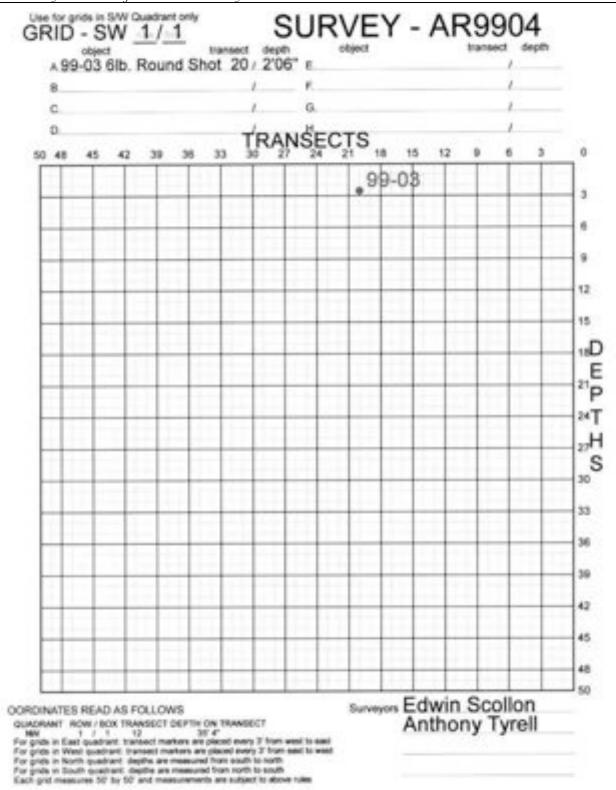




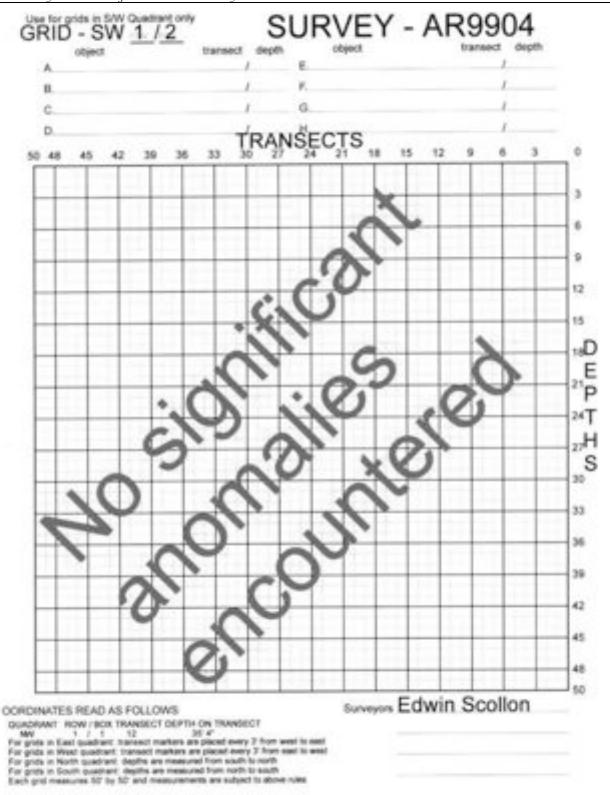




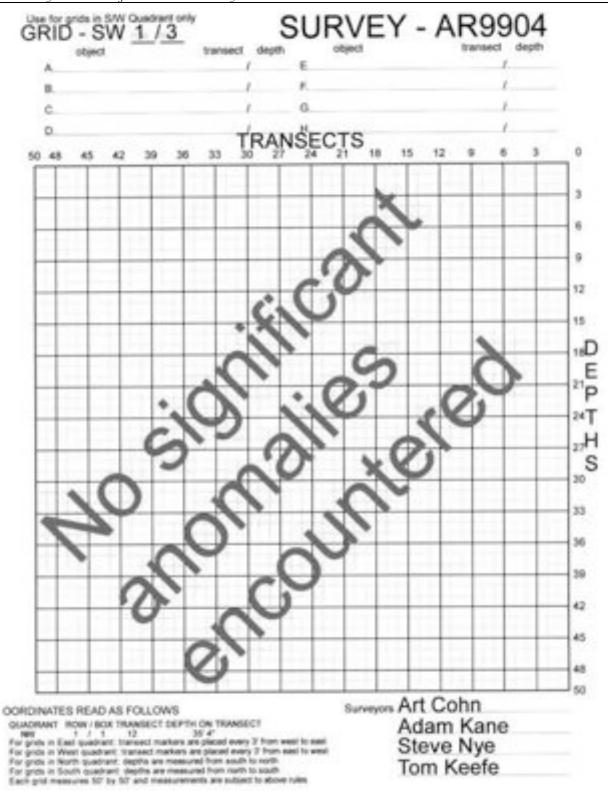




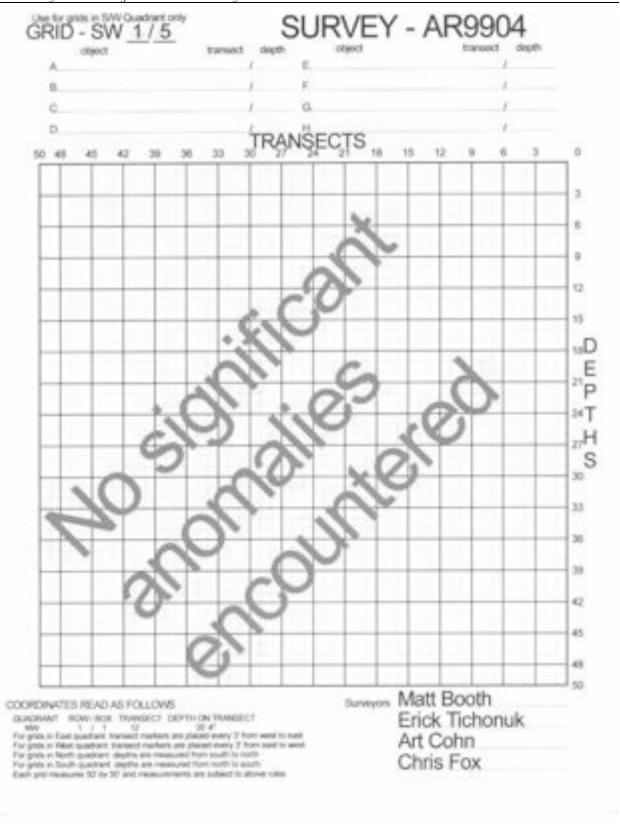




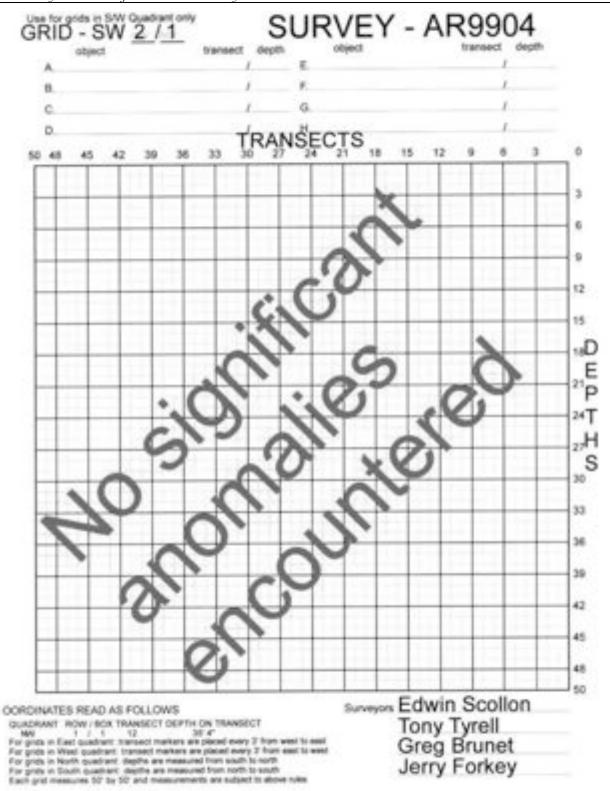




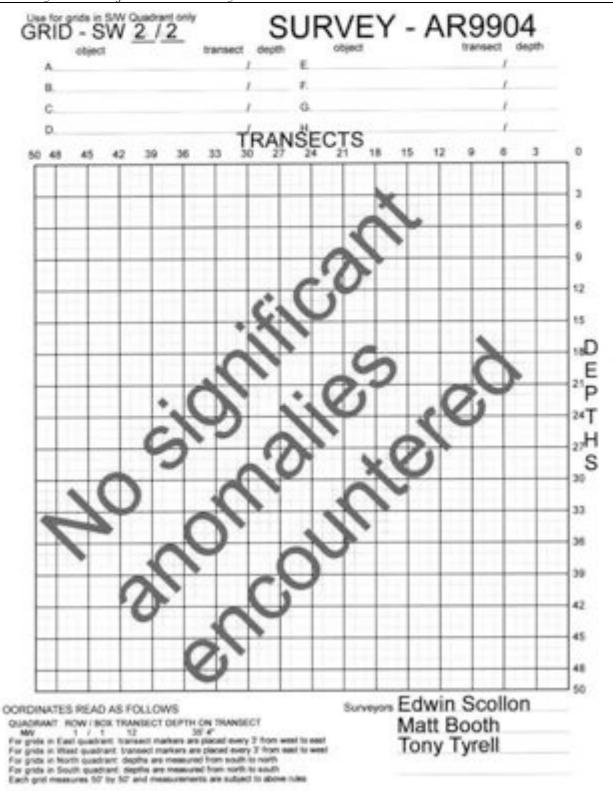




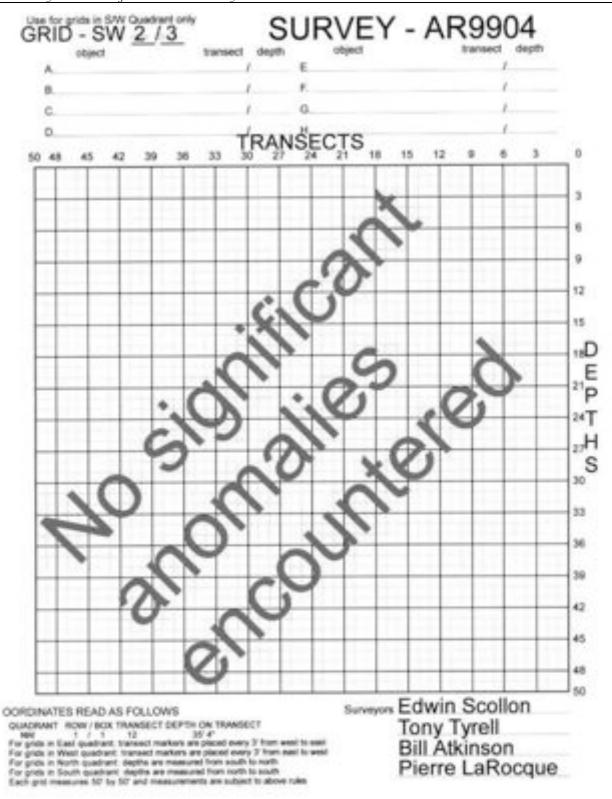




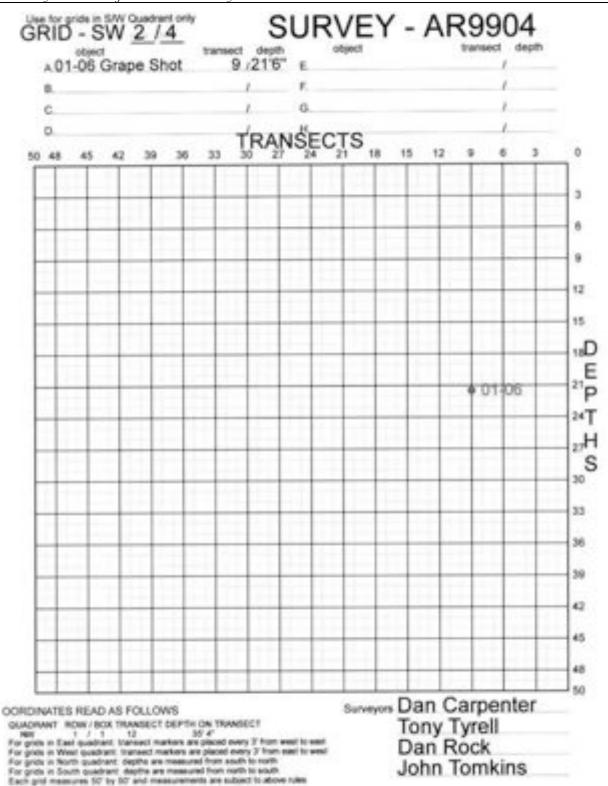


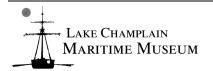


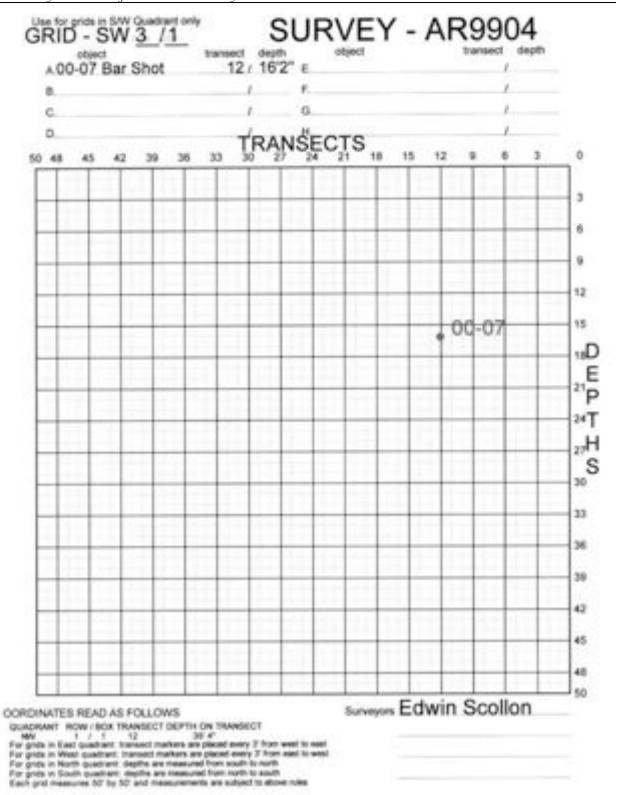




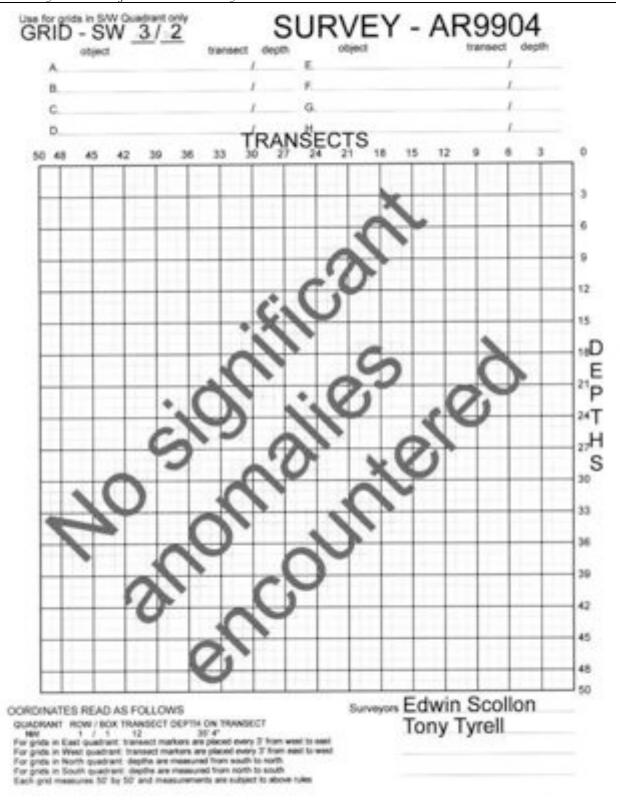




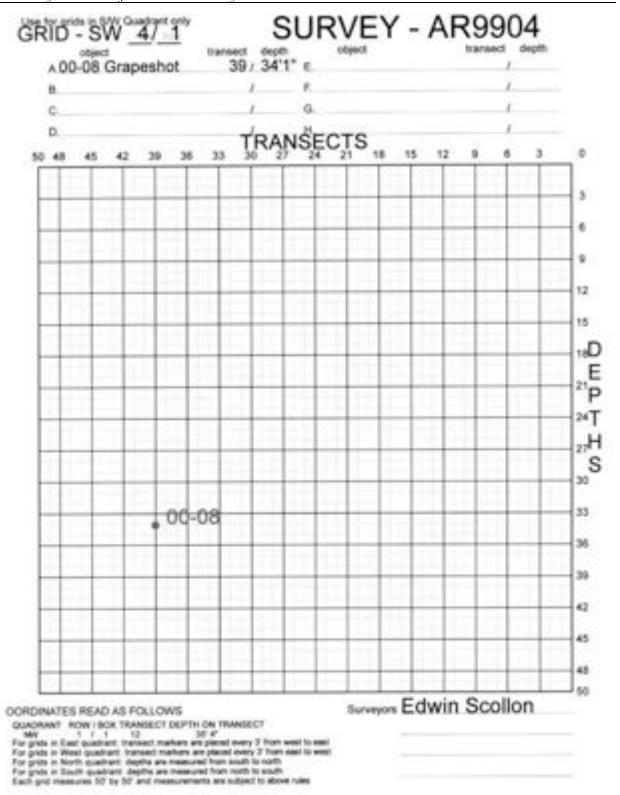




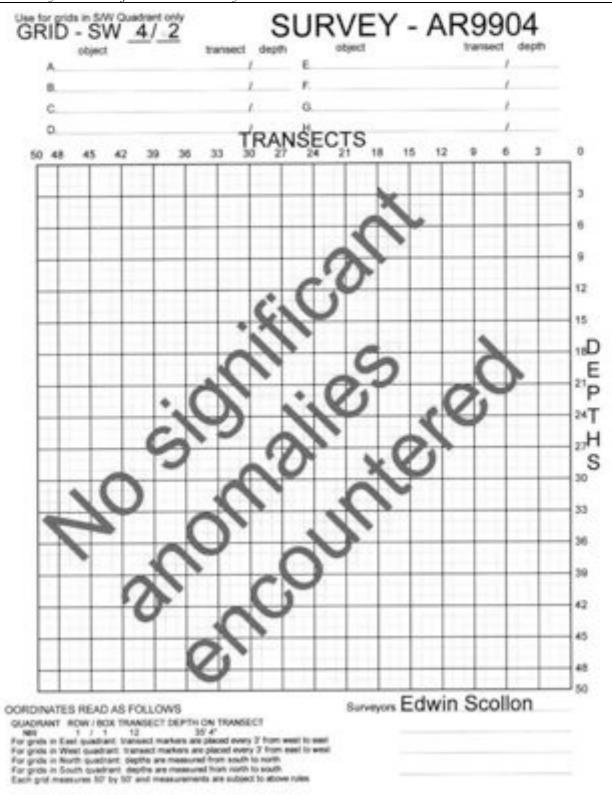














APPENDIX 4: PRESS CLIPPINGS

PRESS REPUBLICAN 14 AUGUST 2000

Project looks to uncover history on lake floor

By JEFF MEYERS Staff Writer

VALCOUR — Divers have begun mapping the lake bottom near Valcour Island to better understand what happened during the eventful Oct. 11, 1776, Battle of Valcour.

"We've already completed an exhaustive examination of the historical and archival records of the battle," said Arthur Cohn, executive director for the Lake Champlain Maritime Museum in Basin Harbor, Vt.

"Now we're adding an archaeological study to that history to better understand and preserve the area for future generations."

Mapping the floor

Using metal detectors, about 14 divers are mapping the silty lake bottom, identifying any objects they might pick up buried in the mud.

"It's a pretty tedious but straightforward process," Cohn said. "If you think about a battlefield above ground, we're trying to do that same kind of study under water by determining what

Arnold's gutsy strategy led to shocking victory

By JEFF MEYERS Staff Writer

VALCOUR — When Benedict Arnold sailed his fleet of 15 vessels into the channel between Valcour Island and New York's mainland, he was taking a defensive position against a much superior enemy.

He knew the British ships would not enter the channel from the north but swing around the outside of Valcour and come in from the south. That meant Arnold's fleet didn't fear an attack from the

objects might still remain there."

Piece of cannon

The concept to map the battle site was actually born last year when New York State Police diver Ed Scollon found a portion of a cannon in the murky waters last summer. rear and could concentrate on the deep south entrance. Arnold also believed a strong

Arnold also believed a strong wind from the north would further hinder the British attack as they moved into posi-

On Oct. 11, 1776, the British fleet passed Valcour and came into view of the Americans south of the island. Arnold sent the flagship Royal Savage and four smaller galleys into the bay to entice the British into battle.

However, the Royal Savage struck the shallows at the southern tip of Valcour and eventually had to be abandoned. Several British sailers boarded the flagship and actually turned its cannons against the Americans.

The battle lasted throughout the day with both sides suffering severe losses. As twilight approached, the Americans were nearly defeated, having lost several vessels. The British set up a barricade along the southern edge of Valrour, satisfied they would capture the Americans the next morning.

Please see BATTLE Page A10 ▶

"I have a historical interest in the area," Scollon said. "I was trying to approximate where the American line was (during the Battle of Valcour) and came across a lot of large debris."

The lake bottom at Valcour, about 40 to 50 feet below the surface, is extremely silty, and Scollon was using a metal detector when he discovered the debris. But there was no way of knowing exactly what it was because it was buried deep in the muck.

Please see PROJECT Page A10 ▶



Project: Local divers give time to mapping

From Page A1

By sticking his hand into the sile, however, Scollen traced the conline of the object and realized it was a fairly large piece of cannon.

Fumiliar with historical references to the area, he knew that a cannon had exploded during the buttle aboard one of the American vessels

He also know the name of a man, Lt. Thomas Rogers, who was killed by the splitting of that piece of artillery on Lake Champlain during the battle. With other large pieces still un-

covered in the area, Scollon beeved he had found the site where the explosion occurred.

It's not conclusive, but the more idence we collect points to it," he said. So Scollon contacted the Maritime Museum, and the oncept of m ping the buttle site was born. Withip a month, a permit was issued by the state to conduct the survey.

Preserved underwater

Divers are cataloging the items they find, but all objects are stay-ing as the lake bottom. The cool, fresh water and silty bottom are perfect environments for protecting the artifacts until a plan can be devised for preserving and dieplaying them in a public setting

"As divers, we get to look at these objects first-hand," said for mer Plattsburgh City Police Chief Matthew Booth, one of the volunteer divers working on the project. 'But if we can recover these arti-facts and put them on display. then everyone gets a chance to appreciate and study them.

"They belong to everybody, not the city or county or state of New York. This is a regional effort. Lake Champlain is a curridor where a lot of important history took place. It's stverytody's job to preserve that

Link to people of past

Besides cannons, bayonets and generalities, the survey is also identifying the human aspect of the buttle. For instance, one of the objects surveyed is a cartridge beat that still has part of the leather cover and clear initials, "GMB," of the man who used it.

"We've narrowed (the man's identity) down to two possibili-ties," Scollon said. "Finding a cannon is one thing, but whe start to find things that identify people, that changes your entire perception of things. These men were our first venerans.

"Lask at the human sacrifice that task place here," Booth stifed. "When you think of the conditions they were placed in, it's just amazing. When you make these kinds of discoveries, it perspealizes their sacrifices.

Line of defense Section believes the survey has

Battle: British delayed at Valcour

➤ From Page A1

But, using darkness and a thick fig. Arnold led his re-maining bests out of the chan-nel that night. At daylight, the British were stortled to find so trace of the Americans.

The British turned south and chased the remaining Ameri-can boats down Lake Chamsin. Several boats were even toally captured or sunk, and only four made their way to

Fort Cown Paint

British Commander Sir Guy Carlton planned to attack Teconderuga following the hat-tle at Valcour, but a stiff southorly wind arose Oct. 15 and prevented his fleet from ing south four days.

Finally, when the weather let the British reach Timedoroga, they found the area rich with 13,000 American troops. Carlton turned his fieet around and sailed back to Canada for the winter. "The little Navy on Lake

Champiain was wiped out, but never had any force, large or small, lived to better purpose or died more gloriously val historian Alfred Thoyer Mahen in 1913.

That the Americans were atrong enough to impose ca-pitulation of the British Army at Saratoga was due to the invaluable year of delay secured by their little Navy on Lake Champlain."

already clearly identified the American line of defense during the battle. The permit allows the divers to search a 1,000-equarefact section of the lake bottom. It may take several years to fully identify the remains of the hattle but to those involved, the effort is more than worth it.

"If you're a history buff and ap proviate the culture that this lake offers, then this is fun," said vol-unteer Jerry Forkey, "We're findunneer serry Forkey. We're find-ing objects that haven't been seen in 224 years. To me, that's very significant."

"It's very exciting," added Tony Tyredi, who works for the Depart-ment of Environmental Conserva-

tion as the Valcour Island caretaker.

"This area almost takes on a sa-cred graveyard atmosphere. These men were our forefathers. They're why we're not paying too toxes to-

Jeff Mayors can be reached by a-mail: |pseyuna@pressropublican.com



PRESS REPUBLICAN 23 AUGUST 2000



LETTERS TO THE EDITOR 8-23 - 2000

Irked at being stopped

To the Editor: I am writing about a recent experience a coworker and I had while out on lunch break in Westport.

It was about 7:30 in the evening when we left to go to a local store to pick up something for dinner. On the way to the store, we passed a State Police with someone pulled over. When we were returning to work, we passed the same State Police as he was heading in the opposite direction. I turned into the parking lot at work and started to park. While parking, the State Police pulled us over. Uncertain of what I had done, the young trooper informed me that I was traveling a little fast. Knowing that this was not true, I handed him my driver's license and started searching for my registration. When I was searching, I told the trooper that we were on break and just picked up dinner. After observing the facility and the back of my truck, the officer asked if I were a Mountain Dew man. My response was, I guess so, and he handed back my license and was gone before we continued backing in.

I just find it ironic how this officer was aggressively pulling over southbound traffic appearing to have passed the only bar I ever recognized in Westport. Is there an overabundance of law enforcement in these small communities or was this trooper just being aggressive to give out a DWI?

After speaking to several other co-workers I heard several other similar situations. Maybe it is just time for the law officers to lighten up a little and let people live.

Brian Osher Plattsburgh

Project credited

To the Editor: I am greatly appreciative of Staff Writer Jeff Meyers's coverage of the Valcour Bay Research Project's efforts. Many positive steps have been taken to preserve the heritage of the Champlain Valley in the last few years. The Press-Republican has played an integral role in bringing these efforts and related issues to the public's eye.

I believe it's also important to give credit where credit is due. The Valcour Bay Research Project was developed mainly through the advice and support of Arthur Cohn, director of the Lake Champlain Maritime Museum; and Dr. Philip Lord, Jr., historical survey chief of the New York State Museum. The project's main goal is to conduct a formal, systematic survey of Valcour Bay and accurately assess its wealth of historical resources. It is also designed as a means to introduce the local diving community to New York state's archeological-permit process. It's an opportunity for local divers to proactively and legally explore these fragile and finite resources. It's a volunteer effort, and the reward is in protecting these objects for all to enjoy.

LCMM Historian George Quintal uncovered the historical reference of a cannon exploding upon the New York and fatally injuring Lt. Thomas Rogers. We were made aware of this reference after the discovery of the cannon. Mr. Quintal continues to compile significant information about the participants of this battle. Undoubtedly, his work will be invaluable in placing these objects in their proper historical context.

It's also important to mention the many divers and supporters who were not included in Monday's article. They are: Tim and Terry Aubin, Tammy and Steve Bezio, Todd Bissonette, Dan Carpenter, John Kelley, Jeff LaBombard, Andre Lawliss, Bill Leege, Dr. David Mc Dowell, Steve Nye, Steve Posada, Dan Rock, Valerie and Walter Stanley.

Ed Scollon Saranac



PRESS REPUBLICAN 28 JULY 2001

A tug of war

Display site of local war artifacts at issue

By JOE LOTEMPLIO

PLATTSBURGH — The artifacts that will be raised Saturday from the Revolutionary War Battle of Val-cour will be displayed in both Vermont and New York. Organizers of the event say the idea is to promote

the history of the entire lake as one package instead of dividing it.
"This is a true partnership," said Art Cohn, director

> Champlain Maritime

agenda we

have is to do

right by this history that we are the

caretakers

question has

been raised

whether the

artifacts.

found in New

York waters.

But

which.

Museum Basin Harbor, Vt. "The only



Frank Pabet is a fervent advocate of any Battle of Valcour artifacts retrieved from Lake Champlain staying in Plattsburgh, although he sees the need for taking them to Vermont for presentation and he doesn't object to their being temporarily displayed in Vermont.

old stay on this side of the lake permanently. "It's Plattsburgh's history, and it should stay in Plattsburgh," said Frank Pabet, a longitime sea cap-tain, diver and steward of Lake Chomplain history.

"We have to make sure that our history doesn't get away from us.

sttaburgh Mayor Daniel Stewart also said he would like to see the artifacts eventually wind up in Plattsburgh on permanent display.

But Pubet is backing off a full-fledged protest of the display sites in deference to the work that was done by the Lake Champlain Maritime Museum, the Val-cour Bay Research Project, the Clinton County Historical Association and several other groups to bring the items to the surface.

PABST STILL CONCERNED

"For the greater good, I will settle down, but I still

have some concerns."

The artifacts were discovered two years ago as a group of about 20 New York divers searched the hat-

tle site off Valcour Island just south of Plattsburgh.

The battle occurred on Oct. 11, 1776, and featured legendary Revolutionary War figure Benedict Arnold.

The centerpiece of the discoveries is a ship cannon that exploded during the battle.

Diver Ed Scollen, who led the diving expedition, who led the diving expedition.

aid the artifacts were found in an area that ranges from 40 to 60 feet deep.

There is a deep layer of silt that has protected many of the artifacts, and they are in great shape. Scollon said.

Among those is a leather peach.

SATURDAY CEREMONY

More details of each artifact will be unveiled Saturday when they are brought to the surface

The ceremony will be witnessed by about 200 offi-ials, including U.S. Sens. Hillary Clinton of New York and Patrick Leahy of Vermont, both Democrats The artifacts will be taken to the Lake Champlain

Please see ARTIFACTS Page A5 ▶

Artifacts: Grant funding preservation

From Page A1

Maritime Museum in Vermont, where it will take about a year to have them preserved.

The preservation, which cost

about \$20,000, is being paid for by a federal grant.

Once they are preserved, the artifacts will be displayed in both Vermont and New York.

The tentative schedule has the artifacts being displayed at the Maritime Museum in Ver-mont starting next summer and then moving to Clinton County

in October.

"They could stay in Platts-burgh for six months or maybe even longer than that," Cohn said. "We haven't worked all of that out yet.

Cohn said the lake should be touted as one area of history within the entire country.

"We have tried every way that we know how to make this a positive experience," he said.

We're trying to remove any boundaries

Scotlon, the New York diver who found the cannon, supports the display-schedule agree-

"It's not a matter of being New York or Vermont property, it's federal property, and we are not going to be territorial about this, Scollon said.

"Everyone should have a chance to see it."

Cohn hopes the discovery of the Battle of Valcour artifacts will hasten the movement to build a historical museum in Plattsburgh to showcase the Battle of Plattsburgh, which oc-curred in Plattsburgh Bay in

September of 1814.

"We support that wholeheartedly, and this will fuel the need for a public place in Platteburgh where there already is so much stuff."

Joe LaTempile can be reached by e-mail:



PRESS REPUBLICAN 23 JUNE 2001

Senators to help mark raising of Battle of Valcour artifacts

By JOE LoTEMPLIO Staff Writer

PLATTSBURGH — Artifacts from the Revolutionary War Battle of Valcour Island will be raised from the bottom of Lake Champlain next Saturday.

Officials hope the find will dramatically raise the profile of the historic battle to the level that the Battle of Plattsburgh is now achieving.

"This could be a catalytic event for the Battle of Valcour, and it will give people a whole new perspective," said Art Cohn, director of the Lake Champlain Maritime Museum in Basin Harbor, Vt.

The Maritime Museum, the Valcour Bay Research Project and the Clinton County Historical Museum are joining efforts to bring about 20 artifacts out of the water on Saturday, June 30. U.S. Sens. Hillary Clinton (D-New York) and Patrick Leahy (D-Vermont) are expected to attend the event.

Cohn said the senators from both states were invited because the Battle of Valcour and so many other historic events on the lake have forever linked both sides of the lake as well as Canada.

"Our goal is to put the spotlight on the history of the lake in general," he said.

The Battle of Plattsburgh, which many historians point to as the turning point of the War of 1812, has become much more well known in recent years since the discovery of the anchor of the British warship The Confiance.

Those involved in the Battle of Valcour project believe the discovery and retrieval of the artifacts could be the event that propels the battle to the front pages of lake history publications.

"Since the anchor was found, the Battle of Plattsburgh has taken on a life of its own, and this could be the same for Valcour," Cohn said.

In addition to the artifacts from the battle, divers have been trying to systematically map out the battle area on the lake through their discoveries.

"This will be the catalyst for even more research," Cohn said.

About 200 invited guests will also attend the raising of the artifacts along with Clinton and Schumer.

The group will leave via ferry from Port Kent at 9 a.m., weather permitting.

Joe LoTemplio can be reached by e-mail: Jiotemplio@pressrepublican.com

PRESS REPUBLICAN 01 JULY 2001

1776 Battle By DIANE PETRYK of Valcour cannon recovered

By DIANE PETRYK Staff Writer



A Revolutionary War cannon is lowered aboard Lake Champlain Transportation Company's Adirondack ferry Saturday morning near Valcour Island in Lake Champiain.



Senators Patrick Leahy and Hillary Clinton talk with guests of the Lake Champlain Maritime Museum before boarding a ferry at Port Kent Saturday morning.

PLATTSBURGH - The burrel of a 300-pound cannon blasted from its support structure in a Revolutionary War battle 225 years ago was hoisted on deck of a Lake Champlain ferry Saturday as more

han 200 guests watched.

Among them, Senators
Hillary Clinton (D-N-Y.) and
Patrick Leahy (D-Vt.) and
state Sen. Bonald Stafford.

The politicians had joined lo-cal officials and history buffs on a trip to the waters off Val-cour Island, where a cram-hauled up the cannon barnel to the delight of the crowd on board and spectators in a clus-ter of small boats that followed.

The event focused attention on an underground mopping project that is helping histori-ans understand what took place there during the War for independence.

The cannon, they feel, is one that burst apart during the Battle of Valcour Island on Oct. 11, 1776. Historians know of accounts that mentioned the cannon explosion, including the inscription on the tomb state of a 26-year-old sailor it apparently killed.

In that battle, 15 vessels and 700 men commanded by Henedict Arnold were attacked by the British for five hours, Lake Champlain Maritime Museum Director Art Cohn told the gathering.

The fighting only stopped when it was too dark to aim, he

As Cohn continued the tale, Clinton nodded as if the story were familiar to her.

Arnold and his men made a daring nighttime escape past the British blockedo.

During the spring and summer of 1777, the British moved their army and navy south. Gen. John Burgeyne and his army were defeated at Sarataga by a strong American force, and the tide of the American Revolution changed.

The little navy on Lake Champlain was wiped out, Cohn said, but none was ever last for better purpose and no sailor ever died more gloriously, for the buttle bought the petri ets an invaluable year's delay in which to gather strength.
"We'd be citizens of different

countries if not for that battle, Leahy said.

Clinton thanked New York

Please see CANNON Page A4 >



"It sends a

message,

particularly to young people.

We did not

get here by

accident.

Hillary Clinton

Cannon: Items to go to museum for display

State Police diver Edwin Scollon, who dis-covered the metal object buried in

5 feet of silt two years ago. The discovery triggered a Valcour Bay Research Project.

"We have a lot to celebrate to-day," Clinton said. "We are honor-

"When I was in the White House, we began to look for ways to celebrate the millennium. We decided to look where America has been, to where we are, to where we're going."

Part of that, she said, was creatng a program to save America's treasures, like be remnants of a Revolutionary War battle. "It sends a message, particularly to young people," Clinton said. "We did not get here by accident.

"We got here because a lot of brave people, particularly a lot of brave men, gave their lives.

That is really what we are celebrating here today. Before we had a Constitution, before we had a Constitutional Convention, there were people dreaming of liberty."

As the excursion started back, a thunderstorm overtook the Clinton ferry, whipping rain water onto a sumptuous lunch. Spirits remained undampened, however, with the opportunity to chat with Clinton and possibly pose for a photo with her or

get her autograph.

Cohn said he hopes publicity from the event will bring more funding for the under water mapping and retrieval of more Revolutionary War artifacts.

"This is just the tip of the iceberg," he said. To date, divers have examined more than 63,000 square feet of lake bed under the battlefield. Twenty artifacts located during the survey include a leather cartridge pouch and cannon shot.

The items will go to the Lake Champlain Martitime Museum for conservation and dis-play. In October 2002 they will be exhibited at the Clinton County Historical Museum in Plattsburgh.

Diane Petryk can be reached by o-mail: dpetryk@pressrepablican.com

BURLINGTON FREE PRESS 01 JULY 2001

Cannon raised to lake surface

The Associated Press

ABOARD THE ADI-RONDACK — Historians, divers and politicians gathered Saturday aboard the Adirondack, a Lake Champlain ferry, to watch a crane haul an 800-pound Revolutionary War cannon to the surface and lay it on the deck.

The trip was set up to call attention to a mapping project that details the events that took place in the area during the Revolutionary War and garner more money for projects aimed at restoring the lake's war relics.

Democratic Sens. Hillary Rodham Clinton of New York and Patrick Leahy of Vermont went along, as did the mayors of Burlington, Vt., and Plattsburgh, N.Y., and an assemblyman from St. Jean, Quebec.

The cannon, buried 5 feet beneath the bottom of the lake between Vermont and New York, appears to be the one that burst during the Battle of Valcour Island in 1776, killing one soldier and injuring others.

The battle took place on Oct. 11, 1776, when 15 vessels commanded by Benedict Arnold were attacked by the British near what is now Plattsburgh before escaping under cover of night.



Sen. Hillary Rodham Clinton, D-N.Y. and Sen. Patrick Leahy, D-Vt., inspect a cannon brought up Saturday from the bottom of Valcour Bay. Story, Page 6A

INSIDE

Today the underwater museum of Lake Champlain faces the triple threat of piferage, politics and parasites. Yet curators say public respect and government goodwill have led to minimal disruption.

Story, Page 6A

DEMOCRAT AND CHRONICLE 02 JULY 2001

Historic cannon hauled ashore

■ Weapon from Revolutionary War rescued from Lake Champlain mud.

THE ASSOCIATED PRESS

ABOARD THE ADIRON-DACK - New York State Police Diver Ed Scollon was 50 feet underwater in Lake Champlain and deep in a cloud of silt when he realized he had found something significant.

Scollon's metal detector had alerted him to a Revolutionary War cannon buried 5 feet under the bottom of the lake between Vermont and New York.

On Saturday, two years later, he stood on a ferry crowded with historians, divers and politicians to watch a crane haul the 800-pound cannon to the surface and lay it on the deck.

Scollon, of Dannemora, Clinton County, is a diver who loves the lake and its history. He said the cannon and other artifacts found on the bottom are more than relics of a long-ago

"They may also serve to enlighten and remind us of the many great sacrifices that were made in the pursuit of American independence - an effort that was forged more through the mettle of men than by the metal. of guns," he said to a crowd gathered on the deck.

And so it went on the Adirondack, a Lake Champlain ferry requisitioned Saturday by the Lake Champlain Maritime Museum for a trip to Valcour-Island.

The trip was set up to call at-

details the events that took place the area during the Revolutionary War.

Democratic Sens. Hillary Rodham Clinton of New York and Patrick Leahy of Vermont went along, as did the mayors of Burlington, Vt., and Plattsburgh, Clinton County, and an assemblyman from St. Jean, Quebec.

The ferry departed Burlington Saturday morning and took about 100 passengers to Port Kent, Essex County, where it picked up Clinton, her small entourage, and another 125 or so historians, divers and politicians.

It then stopped near Valcour Island, where a crane hauled up the cannon.

As the crowd gazed down at the cannon from nearby and from an upper deck, snapping pictures, Art Cohn, the executive director of the maritime museum, explained its significance and thanked Leahy for helping the museum get funding it needs for his research.

Clinton questioned Scollon closely about how he found the

Meanwhile, a small flotilla of rafts, sailboats and other craft full of curious onlookers bobbed around the ferry as Clinton made her first-ever voyage on the 125-mile-long lake.

"It makes it more real if you can actually see it, touch it, feel the experience of the people who were willing to risk their lives for a totally unproven idea," tention to a mapping project that she said of the soldiers who

fought in the Revolutionary War. To stand against the British Navy - what an incredible act of faith."

The cannon appears to be the one that burst during the Battle of Valcour Island in 1776, killing one soldier and injuring several others. Historians had found accounts that mentioned the explosion before the cannon was found.

The battle took place on Oct. 11, 1776, when 15 vessels commanded by Benedict Arnold were attacked by the British near what is now Plattsburgh before escaping under cover of night.

Although most of Arnold's fleet was eventually destroyed or damaged, many historians believe that Arnold's actions led to delays for the British that set up the American victories the following year.

'Here we are on the eve of the Fourth of July celebrations," Cohn said to the crowd. "It's fitting that we recall the events in the Champlain Valley that took place on the eve of the American Revolution."

Cohn waited two years to

bring up the cannon because he wanted to have the mapping project in place. He hopes the publicity from the event Saturday will garner more funding for projects aimed at restoring Lake Champlain's Revolutionary War relies.

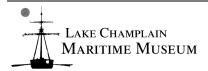
The cannon was an exciting draw, but Clinton's presence was the main attraction on the ferry. She shook hands, posed for photographs and signed autographs for most of the several-hour trip, chatting with dozens of people who crowded around her as she moved from one place to another on the ship.

She ignored the raindrops that started falling as Cohn was finishing his presentation, and the thunderstorm that sent rain lashing into the open sides of the

"We are honoring our history by doing this," Clinton said.

"It sends a message to people, particularly to young people, that we did not get here by accident," she said.

'We got here because a lot of brave people, particularly a lot of brave young men, gave their lives," ca



PRESS REPUBLICAN 08 JULY 2001

Relics belong in New York

Here's hoping the relics raised from the bottom of Lake Champlain off Plattsburgh over the weekend wind up permanently displayed on this side of the lake.

. This could occur either in the museum that will be boused in the Old Stone Barracks on the former Plattsburgh Air Force Base or in a separate building but on the same campus.

In a show of solidarity, U.S. Sens. Hillary Clinton (D-N.Y.) and Patrick Leahy (D-Vt.) attended a ceremony in Plattsburgh last weekend celebrating the recovery of some Revolutionary War relics from the bottom of Lake Champlain just off the northern New York shore.

The plan is to alternately display the artifacts in Vermont and New York, as Lake Champlain Maritime Museum near Vergennes, Vt., was key in recovering them.

Nevertheless, Northern New Yorkers must feel that the finds belong in New York, since the Battle of Valcour, whence the items came, was fought on the New York side of the lake.

It may seem somewhat petty, at this point, to haggle over their eventual siting, but their whereabouts will become more important with the passing months, as a comprehensive museum on Northern New York's military history comes into fo-

The Battle of Valcour was one of America's most important naval battles. While the fight was eventually lost, it occupied British forces long enough to keep them from proceeding to Saratoga,

ere's hoping the relics where they might have reraised from the bottom of Lake Chamn off Plattsburgh over Revolutionary War.

> The key artifact is a 300pound cannon that apparently was lost when it exploded during the battle and sank to the bottom of the lake.

> The Maritime Museum has earned the respect of historians in both states for its research into the early years. It has opened a satellite in Burlington, and perhaps now is the time to explore the idea of becoming a partner here, with the Battle of Plattsburgh Association.

> The military museum proposed for the Old Base would be the ideal repository for any findings on the New York side of the lake, such as the artifacts newly unveiled.

> These findings would be centerpieces of the Plattsburgh museum's exhibition on the Revolution. It seems a shame to have to share them, especially since they are so pivotal to our history and so peripheral to Vermont's.

> If dreams of a Northern New York historic corridor, as envisioned by Assemblyman Chris Ortloff (R-Plattsburgh) and others, are to come to fruition, the best pieces available must stay here. From Saratoga to Plattsburgh, the new nation's key battles were fought. This rich heritage will be diluted as long as the best testaments to it are exhibited elsewhere.

> We hope that the Maritime Museum will become a partner with northern New York for the mutual benefit of both.

PRESS REPUBLICAN 15 JULY 2001

IN MY OPINION

Broader view urged in artifacts placement

It was disturbing

that, even before the artifacts were

raised, concern was

expressed that they

would be going to

Vermont and would

not immediately

reside in New York.

It was reminiscent

of the undertone

that accompanied

recovery of the

"Conflance" anchor

just a few years ago.

By ART COHN

would like to take this opportunity to respond to the Viewpoint editorial of July 8 titled "Relics Belong in New York."

Much in the editorial is both positive, and compli-mentary, ie., the recognition of a show of solidarity U.S. Sens. Hillary Clinton (D-N.Y.) and Patrick Leahy (D-Vt.) and that the Lake Champlain Maritime Museum "has earned the respect of historians in both states" and was "key in the recovery."

The editorial even concludes with the "hope that the Maritime Museum will become a partner with northern New York for the mutual benefit of both."

The museum sincerely appreciates these sentiments. However, within the editorial is a historical perspective that is troubling and counterproductive and will certainly limit how well our communities can work together.

It was disturbing that, even before the artifacts were raised, concern was expressed that they would be going to Vermont and would not immediately reside in New York. It was reminiscent of the undertone that accompanied recovery of the "Confianchor just a few years ago.

While, in our view, the museum was playing a constructive role in facilitating the anchor's management and conservation, we heard a persistent

message that the anchor should never have gone to Vermont and might never be returned to New York.

Ahead of schedule and a month before the September, 2000, Battle of Plattsburgh celebration, the museum returned the fully conserved anchor to

your community.

The museum's involvement in the Valcour Day Research Project came at the request of a dedicated team of local New York divers. This excellent partnorship included permits and support from the New York State Museum, the New York Office of General Services, the New York Historic Preservation Field Service Bureau, Lake Champlain Basin Program, the Navy Historical Center and, importantly, the Clinton County Historical Museum.

There is a conservation schedule that will return the conserved artifacts to the Plattsburgh community in the fall of 2002 for exhibit at the Clinton

County Historical Museum.

Long term, the project participants, the New York. State Museum and the Navy, with input from the public, will determine the most appropriate place for the artifacts to reside.

A new interpretive center in Clinton County would certainly be a contender, but should not the Massachusetts community that sent Lt. Thomas Rogers to Valcour Island be considered eligible for a traveling exhibit?

The most troubling statement in the editorial sug ested "it seems a shame to have to share them (ar tifacts) with Vermont, especially since they (artifacts) are so pivotal to our history and so peripheral to Vermont's.

In many ways, this sentiment is at the heart of the problem. It seems to be the perception of some in the community that the extraordinary history made at Valcour Island and Plattsburgh Bay somehow uniquely belongs only to them.

With all due respect, this is a distortion of history

and a counter-productive excess of community pride. We know that the shipbuilders and participants at Valcour Island came from all the New England states and beyond. One has to wonder how this nationally significant event, which took place over three days, 60 miles of lake and deposited five vessels in what is now Arnold's Bay, Vt., becomes so "pivotal" to Plattsburgh's history, a town which did not exist in 1776, that it excludes consideration of other inter-

The Battle of Plattsburgh Bay certainly took place in your community, but where did the fleet come from? The American fleet was built in an extraordinary effort in Vergennes, Vt. On the banks of the Saranac River, as many as 2,500 Vermont volunteers crossed the lake and stood shoulder to shoulder with the New York militia to defend the Champlain Valley and

turn back the British army.

The point is not to argue over which state made the greater contribution to the legacy of history we share but to recognize that Champlain Valley history is a shared history.

The military history of the Champlain Valley didn't happen in one place or on one side of the lake but suc-ceeded because we came together to accomplish important results. The museum applauds and supports efforts to create a new historical interpretive center in Clinton County, but the bickering is not productive.

Managing and interpreting this important heritage is now our generation's opportunity and challenge. If we are to properly preserve and share the Champlain Valley's history with our citizens, school children and visitors, we must work together.

The decisions we make today will determine what is preserved for future generations. It is in that spir-it that the Lake Champlain Maritime Museum has worked for more than two decades on both sides of Lake Champlain.

As the honorable Sen. Ronald Stafford declared at the 1991 launching of LCMM's replice "Philadel-phia," "The lake should be a bridge, not a barrier."

Art Cohn is executive director of the Lake Champiain Maritime Museum and managing director of the affed Lake Champiain Maritime Research Intilitate.



PRESS REPUBLICAN SEPTEMBER 2001

Valcour Bay discovery a first in underwater battleground mapping

VALCOUR - Lives were shat-VALUATION — Lives were shall-tered in an inetiant when a can-non exploded sheard the goadula. New York some time during the Rastle of Valouse in 1776. Amid the violent action be-teres American sullers and an invasion Portion layer on that

eviding British force on that chilly Oct. 11 battle, the expla-ging about the American vessel injured many and killed at least ope young patriot.

Tiday, researchers have taken to the depths of Valouur Ray to search for more cluss about that

sourch for more close about that tragic moment.

The like a police officer collecting evidence at an accident sense to discount the cause of the accident," said area diver Edward Sodion, who has beined develop at extensive plan to map the lide bottom under the site of the Baptie of Videout.

"We know what round outfared the epidential, while the explosion, and groungly werk we can determine the motwement of the boat staid. Kvery elipset we find in a chan."

Ristorical excerds have identificated from hand accounts of the explosion that confirm the sequences.

field Erret-band accounts of the explanion that confirm the acci-dent happened abourd the New Year, one of eight gondains in Benedict Arneid's time American Sect. The New York was the only golddid to successfully make the trip south to Feel Tromderings Selpromy the front's buttle along the western shore of Valouar Is-

hand.
Last year, divers discovered convincing evidence of the explosion when they found several pieces of a shattered carnon in about 50 feet of water in the area where the New York was positioned during the bartle.

These constants were primal

tioned during the bartle.

These remnants were raised earlier this summer and are now being preserved at the Lake Champian Maritime Museum in Bosin Harbor, Vt. They will likely go on display at the Clinton County Museum later next year as part of a new exhibit on the Revolutionary Warhattle.

evidence of this and other events during the battle.

This has been a positive, up-best experience for us all, said Arthur Cula, director of the Lake Champlain Maritime Mu-seum. We've had 20 people par-ticipate over the two weeks, and we've exceeded our expectations



at the Sattle of Velcour site pose on the shore after sponding a long day in the murky depths of Lake Champlein, Several organizations and individuals are weeking to find more evidence of on the shore after sponding a long the battle 275 years after it took place.

IF YOU GO

Edward Scotion, one of several divers participating in the mapping of the Satthe of Valcour underwater battle-field, will give a presentation on the diving activities during a presentation at Yokum Hati on the semanus of Petitoburgh State University 7 p.m. Thursday. The weet will feature several appealant 1 coking at the history of Lake Champiein from £17% to 2005. The presentations, part of the Battle of Plattaburgh Workland.

or of what we hoped to ac-

escapios).
"This is history in the making."
Professional historians and ar-chaeologists joined forces with area divers to map the region off Valcour Island where the Ameri-Valouer Island where the Ameri-can boats formed a creatoni-shaped line from the island to the mainland. From there, the Americans sugaged the British fleet, which had passed the is-land to the east before turning about to do builts.

"Obviously, there have been ar-

Obviously, there have been ar-

contribution of the Revolutionary Warlastic.

Divers found the largest artifact, the common's harvel, or the
sitly lake bettion exactly where it
should have been, amoreling to
the historical reports.

However, other pieces were
found away flour the burel.
Their plecement suggests that
they were probably toused overbeant by the New Yorks crow as
the bust was being moved into an
attack position following the loss
of one of its gues.

Divers returned to the area for
two weeks this summer as part
of an on-going effort to find sore
evidence of this send other avents
during the battle.

"This has been a positive, upbest experience for us all," said
Arthur Culus, director of the
lake Chamelais Martines Ma.

Most are bested in very love and are remaining on the botton.

For now, an the artifacts bound are remaining on the bottom. Most are borned in the mud and are protected from decay by the cold excircument. "This year marks the 275th

anniversary of the battle, as we thought it was important to re-consect the public with the sig-nificance of this heattle," Only said. "That's why we felt it was mooth of the control of the control

or Dress also discovered these personal artifacts — including a knile and amenantion poach, near the conton. Those tense were located several feet agast in straight line, suggesting only may have come from a liso it was placed in the lake while the New York moved its position.

The region has placed a lot of significance on the Buitle of Val-ceur of late, including a recent celebration of the event and a planned memorial on the 275th anniversary date. But the un-derwater research will only en-hance the recognition of the

"We don't get have any specifics, but we will be opening a display on this time period, said John Tomphine III, director for the Clinton County Mistorical Association. "We will be giving detailed information on the battle and background on the dive activity."

sectivity?
Representatives from Fort Trenderege, which played on important role in artivities on the lake during the war, were also involved in the dire.

This site has a big tis-in with Trenderege, where the flast was outfilted, said Chris For, caracter at Fort Tronderege, "It's been a great opportunity for us to help study such as important part of this region's history. This history of this first towards rank when the content of the region's history. This history of this first towards from Whitehall (where most were built) to Valent dad everywhere in between.

resen."
Scollen will present informa-tion on the dive during a pre-sentation Thursday evening as part of the Battle of Platta-turph collebration being held this wavkend.

leff Mayers can be reached by e-mail



PRESS REPUBLICAN 12 MARCH 2002

Rare pieces of history
Battle of Valcour relics to be displayed locally

By JEFF MEYERS, Staff Writer

PLATTSBURGH — Several artifacts removed from the waters under the Battle of Valcour site will soon be coming home for display.

Over the past few years, divers have been surveying the murky lake bottom off Valcour Island, where more than 225 years ago American and British ships confronted each other in one of the most significant naval battles of the Revolutionary War.

Historians hope the archaeological work will help them gain a better understanding of what happened on Oct. 11, 1776, when Benedict Arnold's American fleet took on a much larger and more powerful British flotilla.

The Americans could not withstand the British power and had to flee Valcour Bay under cover of night following the day-long battle.

Historians believe the time and energy spent at Valcour cost the British in the long run, as they had to retreat to Canada as winter approached.

Divers, using records from the battle, located the line of defense the American ships set up between Valcour and the New York shoreline.

During an extensive search of the battle line, they discovered several artifacts, including an American cannons that had exploded some time during the confrontation.

Those remnants were raised last summer and have been taken to the Lake Champlain Maritime Museum in Basin Harbor, Vt., where they are now undergoing an extensive preservation process.

"Valcour Bay has a wonderfully preserved submerged battlefield," said Arthur Cohn, executive director of the museum. "Preserving artifacts from the site will provide a wonderful opportunity to display an exhibit on what was a most significant event in the birth of our nation."

One artifact is a bayonet and a wooden cartridge box that still carries the initials of its owner, as well as the leather strap he used to carry it.

The artifacts are nearly through an extensive process to make sure they can go on display without it damaging them.



"Coming out of their submerged environment, these objects are in good condition," Cohn said. "They've been under water for 225 years. If they're not put through a conservation process to stabilize the material, they couldn't be put into an air environment without corroding."

The huge anchor from the British flagship Confiance, which was removed from Plattsburgh Bay several years ago, underwent a similar conservation process and is now on display at City Hall in Plattsburgh. Cohn visited the display recently and said the anchor is holding up very well on display.

The artifacts from Valcour will be put in display later this summer at the Maritime Museum.

But Cohn is already working with Clinton County Museum curator John Tomkins III on opening a display in Plattsburgh in time for the annual recognition of the battle in October

"We've said all along that these artifacts are owned by the public and should be put on display for the community," Cohn said. "This is a wonderful thing for the Plattsburgh community. It's a legacy we all share and can only be a positive thing for the community."

Cohn has been working with Tomkins on where and how the Valcour display will fit into the museum's repertoire of exhibits.

Meanwhile, divers will return to Valcour Bay this summer to continue their vast survey of the lake bottom. What they find this year will add to the growing legacy of the role Lake Champlain played in creating the United States.

PRESS REPUBLICAN 11 OCTOBER 2002

Battle of Valcour on display
Traveling exhibit unveiled in Clinton County Museum today

By JEFF MEYERS, Staff Writer

PLATTSBURGH — A traveling historical display depicting the Battle of Valcour has arrived in Plattsburgh and will open to the public today at noon.

Historians from Vermont and New York joined local divers in setting up the display at the Clinton County Historical Association Museum on Court Street in Plattsburgh.

The exhibit, featuring artifacts from the battle site at Valcour Bay, was designed earlier this year and first opened at the Lake Champlain Maritime Museum in Basin Harbor, Vt.

"When we designed this exhibit, we knew it was eventually coming here," said Arthur Cohn, executive director of the museum, as he and other officials and volunteers placed artifacts and historical markers on display.

"We designed panel sizes and heights so they would appropriately fit in this room. We knew even before some of these artifacts were recovered that we would be developing a traveling exhibit."

The centerpiece of the exhibit is an American cannon that exploded during the Oct. 11, 1776, battle and plunged to the lake bottom, where it remained for more than 220 years. The cannon was discovered and raised from the lake a few years ago. After undergoing extensive restoration, it became the symbol of the significance of the Battle of Valcour.

"The Battle of Valcour, which actually took place over a three-day period, was one of the most significant engagements in the Revolutionary War," Cohn said.

"The connection between this event and the American victory at Saratoga in 1777 can't be lost."

The American fleet at Valcour, commanded by Benedict Arnold, confronted a much larger British fleet in the bay between the southern tip of Valcour and the New York mainland.

Although taking heavy losses during the battle, Arnold's ships withstood the assault on the 11th and slipped away from the British under the cover of darkness that night.

The British pursued the Americans the next day and eventually caught up with them at Arnold's Bay in Vermont on the 13th, where the Americans were finally defeated.



But that delay forced the British to retreat back to Canada before winter, and the Americans had enough time to regroup at Saratoga for the important victory in '77.

"This exhibit allows for reflection," Cohn said. "It's called 'Rediscovering a Moment in Time,' because it captures a singular event during the battle."

The exhibit shows the connection between the cannon and the death of a sailor aboard the gunboat New York, giving visitors a strong sense of what happened during that battle 226 years ago.

The exhibit also features information on the current archaeological activity being conducted at Valcour. Historians and volunteer divers have spent the last three years mapping the lake bottom below the site of the American and British lines of boats.

The Clinton County Historical Association had to do some revamping of museum exhibits to create the new display.

"It's exciting to have this new exhibit, not only for its national historical significance but also for the links between the cannon, document records and the headstone of a participant of the battle," said John Tomkins III, director for the museum.

"The exhibit has taken up a tremendous amount of space, but we've also had to consider the space that needs to remain open and unused for visitors to the exhibit."

Some of the exhibits displaced by the Valcour material have been moved to other parts of the museum, and some have been placed in storage.

The exhibit will be in Plattsburgh for one year before moving on, possibly to the U.S. Navy museum in Washington, D.C.

PRESS REPUBLICAN 7 JULY 2002

Valcour battle revealed in new 2-state exhibit

By JEFF MEYERS, Staff Writer

BASIN HARBOR, Vt. — American history was made during a decisive battle at Valcour Island more than 225 years ago.

An important moment in local history was etched into the record books Monday morning when an exhibit honoring that Revolutionary War encounter opened at the Lake Champlain Maritime Museum in Basin Harbor. Vt.

The display, a compilation of artifacts and information collected from a unique underwater archaeological survey at Valcour, emphasizes a growing effort between New York and Vermont to recognize the connection between both states.

"We come together on a day of celebration, of reflection and of thanks," said Arthur Cohn, executive director for the Maritime Museum. "We celebrate the achievements of a combined effort between New York and Vermont to work together in cooperation."

For years, the two states sharing Lake Champlain were often divided when it came to lake-related issues. But the efforts at Valcour have gone a long way in cementing a working relationship between the states.

Divers from both states have been spending the past two summers surveying the bottom of the lake — under where American Commander Benedict Arnold challenged a much larger invading British fleet at Valcour.

The Americans eventually lost that Oct. 11, 1776, battle, but the time Arnold gained for the new nation enabled the Americans to rebound victoriously in 1777.

"This exhibit has exceeded our expectations," Cohn said. "The story was there. We had to tell it, and we had to tell it right."

The centerpiece of the exhibit is undoubtedly the broken pieces of a large American cannon found a few years ago in the murky lake bottom by New York diver Ed Scollon.

The discovery coincided with newly found records that showed an American sailor had died during the Battle of Valcour when a cannon on his boat exploded.

Connecting those records with the location of Scollon's find helped identify the American line of boats as Arnold battled the British fleet. Much of the research has centered on that line, and the newly unveiled display chronicles the discoveries.



"We Vermonters and the residents of New York have a duty, an obligation to preserve the heritage of Lake Champlain," said Vermont Sen. Patrick Leahy, who was on hand for Monday's ceremony.

"It's our responsibility to hold these artifacts in trust for the rest of the nation. This project (at Valcour) epitomizes what a valuable trust that is."

The display also features several cannonballs and other artifacts from the site and includes background information on the lake-bottom survey, including a look at the divers involved.

"By putting what we find on the bottom on display, now everyone can appreciate it," said Matthew Booth of Plattsburgh, one of the New York divers at the site. "There is no other way for most people to see what we are finding down there.

"This is quite a dynamic exhibit. The way it's laid out gives the non-diver an appreciation of what it's like down there."

In October, researchers will move the display from Basin Harbor to the Clinton County Historical Association Museum on Court Street, Plattsburgh, where it will be available for further review by local residents.

"It's exciting to be both a part of the project and to see the results on display for the public," said John Tomkins III, curator for the Clinton County museum.

"I'm glad the Clinton County Historical Association is a partner in the project and has been given the opportunity to re-utilize the exhibit and share it with the North Country."

Meanwhile, divers will return to the water in August to continue their underwater survey, including expanding searches along the British line of ships.

Cohn said they hope to uncover even more of the story surrounding that significant chapter in the formation of the new nation.

APPENDIX 5: LCMMNEWS ARTICLES

LCMMNEWS SPRING/SUMMER 2000

The Battle of Valcour Island

Research uncovers new information about participants

Lether men who fought with Benedict Arnold at the Battle of Valcour Island on October 11-13, 1776. His list of participants in the 1776 campaign in the Champlain Valley currently contains over 400 names. One of these American heroes on Lake Champlain was Sergeant Jonas Holden, who was born in 1751 in Groton, Mass., and was a staunch patriot from the earliest days of the American Bevolution. In 1775, he was a minuteman in Westford, Mass., and participated in the battles at Concord and Bunker Hill.

In early 1776 Jonas volunteered to join the Northern Army. Along with his brother Sartell and his fellow townsman Lieutenant Thomas Rogers, he was assigned to the gunboat New York, one of eight gunboats in the fleet and a sister ship to both Philadelphia and the intact gunboat located in Lake Champlain in 1997. During the battle on October 11, one of New York's cannon burst, killing Thomas Rogers (leaving his pregnant wife a widow) and wounding Jonas in the right arm and side. After the American squadron's daring escape that night from the British, Jonas was wounded again during the ensuing two-day running battle. New York lost all of its officers except Captain John Read, but it was the only one of the eight gunboats that survived the retreat back to Fort Ticonderoga.

Jonas continued to fight for the American cause until the British surrender at Yorktown on 19 October 1781. He died at the age of 83 in Wallingford, Vt., exactly sixty years to the day after his first service at the Battle of Concord, and was buried in the Doty Cemetery in South Wallingford. He and his wife Sarah were the parents of twelve children and have over 200 surviving descendants.

Jonas's shipmate Thomas Rogers, a casualty of the Battle of Valcour, is buried in the Fairview Censetery in Westford, Mass. His monument reads:

MEMENTO MORI

This monument is Erected to the memory of Lieu': Thoma' Rogers by M": Molly his Sorowfull widow the was Killed by the Splitting of a Cannon on the Lake Champlain on the II": day of Oct 1776 in the Continenta' Army in the Serves of his Country and in the caus [sic] of Liberty Aged 26 years and 9 months.



The grave monument of Lieutenart Thomas Rogers, killed on board the gunboat New York during the Battle of Valcour, stands in Westford, Mass.

LCMMNEWS SPRING 2001

Valcour Island Survey

In July 2000, LCMM conducted, in association with a team of local New York. State divers, an archaeological survey of the submerged Valcour Island Battle site. Our team, together with about a dozen other divers led by New York State Police diver Ed Scollon, worked under a permit issued by the New York State Museum, with support from the Department of Defense Legacy Program and the Navy Historical Center.

The survey focused on the area of the bay where the American lines were located. The artifact scatter from the battle is buried under a layer of fine silt, with artifacts typically one to two feet below the surface. The survey uncovered numerous artifacts related to the conflict, the most significant of which were three large cannon fragments. The cannon is believed to have exploded and shattered during the engagement. Research has determined that a cannon explosion on the gunboat New York killed its lieutenant, Thomas Rogers, and the cannon in question may be the one associated with this fatal event. (see LCMMneus, Spring/Summer 2000).

Our efforts to protect this important Revolutionary War battle site will continue in 2001. With the support of the Department of Defense Legacy Program, LCMM will taise several of the artifacts located during the previous surveys. Look for several large cannon fragments to arrive at the Conservation Laboratory in mid-summer.



The Valcour Island crew "rehearses" techniques on land before performing the survey operations in the cold, dark lake waters.

LCMMNEWS FALL/WINTER 2001

Cannon Raising Sheds New Light on the Battle of Valcour Island

n June 30, 2001, a throng of supporters and well-wishers looked on as LCMM raised an important relic from the Revolutionary War site of the crucial Battle of Valcour Island. The raising was all the more special because it took place in the year of the battle's 225th anniversary.

THE HISTORY OF THE BATTLE

On October 11, 1776, General Benedict Arnold commanded an American fleet of fifteen fighting vessels and engaged the British Navy near Valcour Island, New York. After an intense five-hour battle, with heavy casualties on both sides, darkness finally



LCMM director Art Cohn speaks about the significance of the day's events.



A portion of the Valcour cannon is raised from the lake bottom, where it has lain for 225 years.

ended the conflict.

With perhaps sixty men killed and wounded on the American side and three-quarters of their ammunition gone, Arnold and his officers executed a daring nighttime escape and passed a British blockade. Two days later, on October 13, the British fleet caught up with Arnold and a second running battle was joined. Arnold, outgunned and surrounded in what is known today as Arnold's Bay, intentionally destroyed five of his own vessels and escaped back to Fort Ticonderoga on foot. Only four of his original fifteen vessels survived the three-day affair. At its conclusion, control of the strategically important Lake Champlain invasion corridor had shifted to the British.

Sir Guy Carleton, Governor General of Canada, content with achieving control of the lake, broke off the attack and returned to Canada for the winter. During the spring of 1777, the British moved their army and navy south, past the hastily abandoned American Fort Ticonderoga and Mount Independence, and launched an invasion of the Hudson Valley. Here, at Saratoga, Gen-

Please turn to page 3



As Senator Patrick, Leahy looks on, Senator Hillary Rodham Clinton addresses the crowd at the cannon raising.

Cannon Raising, continued from page 1

eral John Burgoyne and his army were defeated on the field of battle by a strong. American force. Burgoyne was forced to surrender his army and the tide of the American Revolution changed.

Writing more than a century later, naval historian Alfred Thayer Mahan said, "The little Navy on Lake Champlain was wiped out, but never had any force, large or small, lived to better purpose or died more gloriously."

LCMM PICKS UP THE STORY

LCMM has been engaged in research on the Battle of Valcour Island for more than two decades. In 1991, it launched a full-sized replica of the gunboat Philadelphia. In 1997, LCMM located the last unaccounted-for vessel from Benedict Arnold's Valcour Island fleet.

We quickly launched a new research effort to identify the gunboat. In addition to learning that the gunboat is Spitfire, we also uncovered some new information about the battle. Historian George Quintal, while compiling information about the men who

fought at Valcour Island, found a pension record for one of the American participants. Sergeant Jonas Holden (see

LCMMneus, Spring/Summer 2000).

In early 1776, Holden volunteered to join the Northern Army and was sent to Lake Champlain. Along with his brother, Sartell, and fellow townsman Lieutenant Thomas Rogers, he was assigned to the gunboat New York, one of the eight gunboats in the American fleet. Through the pension record, we learned that during the October 11 battle, one of New York's cannon burst while attempting to be fired, injuring Sergeant Holden in the right arm

and side. Holden recovered from these wounds and continued to fight for the American cause until the British surrender at Yorktown on October 19, 1781.

Jonas Holden's pension record also reveals that when the cannon burst, it killed Lieutenant Rogers. Although Arnold reported that "the New York lost all her Officers except her Captain," New York was the only gunboat to survive the battle.

VBRP STARTS DIVING

Paralleling this new research was the 1999 discovery of a cannon muzzle near Valcour Island by New York State Police diver Edwin Scollon. We determined that the cannon fragment was from a six-pound gun, quite probably the same cannon that burst aboard New York. Scollon's discovery and our desire to expand understanding of this battle spawned the Valcour Bay Research Project or VBRP (see LCMMraus Spring 2001).

In 1999 and 2000 the VBRP, with the support of the New York State Museum.

the Department of Defense Legacy Program, and the Navy Historical Center, conducted an archaeological survey

of the submerged battlefield.

LCMM will explain the tremendously success-

ful Valcour Bay Research Project, an archaeo

logical survey to map the battlefield site, in

the Spring 2002 issue of LCMMnews. You can

get an update now at www.historiclakes.org.

During this survey, the VBRP located two additional cannon fragments, a wood and leather cartridge box, and many pieces of ordnance. Team members left the newly found artifacts on the bottom of Valcour Bay while we obtained funding for their conservation and the necessary permits to raise them.

JUNE 30: A BANNER DAY

On June 30, 2001, the LCMM, with the | The cannon raising was possible only

Plantagraph by Jorn Farler

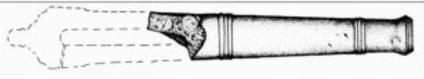
LCMM archaeologist Pierre LaRocque prepares to dive in Valcour Bay.

extraordinary support of numerous partners, successfully raised this newly found collection of artifacts. The raising brought Senators Patrick Leahy and Hillary Clinton together to celebrate the extraordinary historical legacy contained under Lake Champlain.

The recovered artifacts were immediately put under the care of LCMM conservators and stabilized for their journey to the Conservation Lab at Basin Harbor, Vermont. The conservation process is expected to take approximately one year to complete. Once the artifact conservation is finished, LCMM will place the material on public exhibit in LCMM's "Key to Liberty" exhibit. In October 2002, the artifacts will cross the lake for exhibition at the Clinton County Historical Museum in Plattsburgh, New York.4

with the tremendous support of the Lake Champlain Transportation Company, Barrett's Tree Service, the U.S. Coast Guard/Burlington Station, and Breakwaters.

Thank you!



Scale drawing of the cannon muzzle recovered from Valcour Bay (drawn by Gordon Cawood, inked by Adam Loven).



LCMMNEWS SPRING/SUMMER 2002

LCMMnews ±

SPRING/SUMMER 2002

LCMM Preserves History



Conservation Lab director Chris Sabick and educational specialist/ blacksmith Dale Henry inspect a Revolutionary War cannon fragment raised from the Valcour Battlefield site. LCMM's Valcour Bay Research Project is starting to bear fruit in a hig way, and museum visitors can see recently conserved artifacts from the submerged battlefield in a new exhibit at the museum in Basin Harbor beginning in June. Story, page 2.

... And Brings It to Life!

LCMM found this hidden gem, the 'Captain White Place,' beneath the facade of the Chickenbone Café at 43 King Street in Burlington. LCMM is renovating it to help bring a chapter in Burlington's maritime history back to life, and to provide a year-round education center for its working shipyard just one block away. Read more about this new LCMM site on page 3.



Maritime research institute

Valcour Survey Pieces History Together

The summer of 2002 saw the completion of the third field season of the Valcour Bay Research Project (VBRP), an underwater archaeological investigation of the submerged Revolutionary War battlefield at Valcour Bay, in Lake Champlain. Today, the waters around Valcour Island are frequented by recreational boaters who are drawn to the sparsely developed area for its Adirondack and Green Mountain vistas, as well as for the sheltered waters created by the inlets around the Island. The present tranquility of Valcour Bay belies the violent naval battle that took place there in 1776.

In October 1776. Benedict Amold and his small flotilla fought a pitched battle against a superior British fleet. The debris from this historic activity is scattered across the lake bed, and the relics have been sought after by many people with a desire to reconnect to this important battle. The collecting has, however, spread many antifacts all around the region and country. Lacking conservation treatment, they slowly decay despite the best intentions of the collector. It's an unfortunate outcome for everyone involved.

In 1999, LCMM was presented with an



LCMM archaeologist Adam Kane steadies Art Cohn prior to a dire in Valcour Bay.

opportunity to channel this collecting activity into a systematic survey of the battlefield. This came about through the discovery of a broken cannon in Valcour Bay by Ed Scollon (see LCMMners Fall/Winter 2002). Our association with Ed and his dedicated team of divers lead to the Valcour Bay Research Project. In 1999 and 2000 we had great success with the survey, mapping large portions of the bay.

In August 2001 we faunched the most ambitious field project to date. With the help of twenty-five volunteer divers, we meticulously surveyed 30,000 square feet of the lake bottom. The first week turned upone exciting artifact: a sword, complete with its wood and leather scabbard. Although this was a tremendous find, all of the team members had hoped to find additional pieces of the cannon. Week two did not disappoint; the team succeeded in locating three more pieces! They were found nearly 200 feet from the point where the original cannon fragment was found. We estimate that these three new fragments, combined with the three previously located, account for about 80 percent of the gun.

EARLY RESEARCH RESULTS

We are now convinced that the six cannon fragments discovered in Valcour Bay were from the Gunboat New York. This archival research, combined with the archaeological data, has allowed us to make some conclusions about the events of October 11, 1776.

The distribution of the camnon pieces and other artifacts suggests that the camnon fragments on the upper face of the gun were blown into the air, but others on the underside were sent into the bottom of the gunboat. The largest piece of the cannon, the muzzle, likely plunged directly into the water after the explosion. We see this pattern on the lake bed with the muzzle by itself at the center of the explosion and the fragments of the upper face of the gun almost 200 feet northwest of the muzzle. The pieces on the underside, which remained in the bull after the

Exhibit of Valcour Bay Artifacts Opens in June at Basin Harbor

Last June, with three hundred people looking on, LCMM and the crew from the Valcour Bay Research Project recovered a burst cannon that hadn't seen the light of day since October 11, 1776.

Once the cannon fragments and other artifacts were recovered and the speeches delivered, the collection of material was delivered to the LCMM Conservation Laboratory for stabilization. Having largely accomplished that goal, it is our great pleasure to report that LCMM plans to exhibit these items. with the opening slated to take place in June in the Nautical Archaeology Center's West Gallery. The exhibition will remain at LCMM until mid-October. The exhibit will then be transported to the Clinton County Historical Association in Plattsburgh, New York, so it can be shared with Champlain Valley residents there. The CCHA has been an important partner in the VBRP, and we are looking forward to the fall opening. (See page 13.)

explosion, were found southeast of the muzzle. These artifacts are part of a "dump zone" resulting from the gunboat's crew throwing the pieces overboard as the vessel was adrift after the explosion.

More Work YET TO DO

The VBRP has thus far mapped only a very small portion of the Valcour battlefield. Future years of research will undoubtedly provide us with a greater understanding of this important naval engagement.

The Valcour Bay Research Project is made possible with funding from the American Bantlefield Protection Program of the National Park Service and the Department of Defense Legacy Program. We will return to the waters of Valcour Bay in 2002 to continue this important project. Jo

2. LCMMneus

www.lemm.org



maritime research institute

Conservation Laboratory Humming

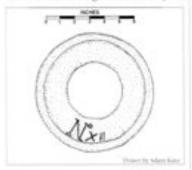
The winter of 2001–2002 has seen the continuation of a number of projects guns were cast in Sweden in the seventhat were begun during the previous season. keeping lab technician Robert Wikaynski and lab director Chris Sabick quite busy.

VALCOUR BAY RESEARCH PROJECT

Treatment of the artifacts recovered from the Valcour Island Battlefield site during the summer of 2001 is nearing completion. This amazing collection consists of a variety of artifact types, including various pieces of ordnance, personal items, military equipment, and, the centerpiece of the collection, a fractured sixpound cannon and portions of its carriage. These items will be the focus of the new display in the Nautical Archaeology Center, which is scheduled to open in June.

A careful cleaning of the cannon muzzle revealed some unexpected features. The cannon has two markings, one on the trunnion and one on the muzzle. The trunnion marking, probably the maker's mark, is eroded, making it difficult to see. In contrast, the marking chiseled into the muzzle-"N" XII"- is crystal clear.

Although this marking is of great interest, it is doubtful it will lead to any conclusions about the cannon's origin. Because the marking was put there after the cannon's manufacture, it is likely an inventory number, It could have been chiseled into the weapon at any point during its life. span. And that may well have been quite a life span. The cannon is very similar to-ones found onboard the gunboat Philadelphia.



Detail of cannon mazzle showing marking.

teenth century. The cannon we are now treating may thus have been an antique even when it was being used in 1776!

FORT TI CONSERVATION PROJECT

More than eighty artifacts from excavations carried out at the Fort Ticonderoga Museum during the summer of 2001 are undergoing treatment in the LCMM Conservation Laboratory. The range of artifacts in this collection is quite wide. A large number of buttons have been stabilized, as have a number of entrenching tools and musHelp fund conservation at Lake Champlain Maritime Museum with a bequest in your will.

Call or e-mail now for your copy of "Sailing into the Future: Planned Giving Ideas to Support LCMM." (802) 475-2022, x105, or aifts@lcmm.org.

LCMM Thanks Its Conservation Interns

The Conservation Laboratory staff has been aided this winter by a wonderful group of interns from colleges throughout Vermont. These students were given the opportunity to learn about archaeology and artifact conservation through hands on work in our conservation laboratory. ECMM hopes that this experience will help them in deciding on career choices and prepare them for work on future archaeological projects.

Three interns from Middlebury College spent four weeks working in the Conservation Laboratory this past January: Amanda Bohnsack, Katie Curley, and Julia Delafield. logged more than a 100 hours of lab time

during Middlebury's I-Term learning the basic tenets of conservation and applying them to artifacts from a variery of projects. During their time at LCMM, the Middlebury interns completed the treatment of more than forty artifacts. Their help this winter was invaluable.

Pierre LaFlamme, a senior at Johnson State College, has also spent a considerable amount of time in the lab over tween working with the gig-building crew and working on antifacts in the Conservation Laboratory. Pierre has focused on working on antifacts from the Lake Champlain Archaeological Association Collection. which consists of items from the Revolutionary War and War of 1812 periods.

The conservation staff at LCMM would like to extend a very heartfelt "thank you" to these volunteers and all the others who have made our work in the lab over the last year much more interesting and a lot more fun. We would also like to take this opportunity to invite others interested in volunteering in the Conservation Laboratory to contact us to make arrangements.

the last few months. Pierre Middlebury College interns Katie Curley, Julia Delafield splits, his time at LCMM be- and Amanda Bohnsack cleaning brass artifacts.

4 LCMMnows

www.kemm.org



LCMMNEWS FALL/WINTER 2002-2003

VBRP: Rediscovering a Moment in Time

n October 11, 1776, an American Clinton County Historical Asfleet under the command of Benedict. Arnold fought the British near Valcour Island. New York. The intensive fighting left heavy casualties on both sides and two American vessels lost. In 1999, the significant underwater discovery of an exploded cannon led to the initiation of the Valcour Ray Research. Project (VBRP), a systematic examination of turned to Valcour Bay to comthe lake bottom below the location of the - plete a fourth season of field. Battle of Valcour Island.

The project is a partnership between an extraordinary group of New York State divers and the Lake Champlain Maritime Museum. Our goal is to systematically survey the submerged, scattered Valcour Battle site and, through the distribution of artifacts from the battle and ongoing historical research, add to our knowledge of this important naval engagement.

This year has been very good for the VBRP. After a year of conservation, the anifacts raised in 2001 (see the Fall 2001 LCMMNnes] were incorporated in a major new exhibition entitled 'Rediscovering a Moment in Time." The exhibit was opened by Senator and Atrs. Patrick Leafty on July 1, just in time to provide reflection on historical events as well as the events of the past year. The exhibition, which traveled to the

sociation in Plattsburgh on October 11, explains the history of the battle, and how and why we are executing the underwater research project.

In between exhibit openings, our crew of divers resurvey. We worked on both ends of the American line and also began investigation of the site where the first American flagship. Royal Savage, ranaground and was burned. The

results of our two-week survey and the ongoing work of the New York volunteers are impressive. We will complete the publication detailing the first four years of the survey this winter. We are also planning to return to Valcour Bay in 2003.

A special thanks to new team member Captain Dick Heilman, who provided a great diving platform appropriately named Gwar Republic. Much appreciation to the New York State Office of General Services and surveyor Richard Bennett for their assistance during the project. We want to also extend a warm thanks to the Dr. McDowell



Senator Patrick Lealty helps open the Valcour Bay Research Project exhibit on July 1, 2002. Art Cobn and his son Nathan look on.

Family and to Chris Booth and family for providing us with great support and hospitality. We are particularly grateful to the Naval Historical Center and the Department of Defense Legacy Program for providing funding for this year's project.

2002 Volunteer Dive Team

Todd Bissonette, Matt Booth Greg Durocher, Jerry Forkey Chris Fox, Roger Harwood Richard Heilman, Phillip Lamarche Bill Leege, Dennis O'Neil Edwin Scollon, Tony Tyrell

Canal Boat Research: We Need Your Help!

As the sailing canal boat Leis McChoe is being constructed on the Burlington Waterfront, LCMM archaeologist Scott A. McLaughlin is uncovering the history of the people who lived and worked on Lake Champlain's canal boats.



For the past two years, Scott has been researching the household strategies, social networks, and culture of Lake Champlain's canalers for a Ph.D. dissertation in anthropology from Binghamton University. Scott has focuted thousands of docu-

> ments relating to the construction and operation of the lake's canal boats, from which he will reconstruct the infamily hands. canaler's largely forgotten way of life.

boats called Lake Champlain home from 1819 to 1940. The community of mariners that op-

erated these boats likely numbered greater than 10,000. Scott is exploring every facet of the canaler's life. While custom records, newspaper notices, and canal records make it relatively easy to trace the movement, growth, and decline of the canaler's way of life, the day-to-day experiences, aspirations, and family life has proven more difficult to recreate. Diaries, letters, and ship's logs are rare; of those that exist, probably most remain

Scott has created an extensive database containing details about the lake's canal Nearly 4,000 canal boat shipwrights, owners, and captains that is on the museum's Web site. Please take a look at the list of canalers. If you have any information about any of them, please contact the museum.

www.lemm.org

Full/Winter 2002-03-5



APPENDIX 6: 1999-2002 SURVEY SUMMARY

	1999 SURVEY	SUMMA	ARY - PERMIT #AR9904
DATE	DIVERS/PERSONNEL	#DIVES	SURVEY OBJECTIVE
7-Aug	ED SCOLLON	1	PLACED ARCHAEOLOGICAL PLACARD
	TONY TYRELL	1	PLACED ARCHAEOLOGICAL PLACARD
	ED SCOLLON	5	SITE PREPARATION, SITE ORIENTATION
	STEVE NYE	2	Underwater Photos
	ART COHN	1	ARTIFACT DOC., SITE ASSESSMENT
	JONATHON EDDY	1	ARTIFACT DOC., SITE ASSESSMENT
25-AUG	ED SCOLLON	3	ARTIFACT DOC., SITE ORIENTATION
	Tim Aubin	1	ARTIFACT DOCUMENTATION
	Dan Carpenter	2	ARTIFACT DOCUMENTATION
	DAN ROCK	2	ARTIFACT DOCUMENTATION
31-AUG	ED SCOLLON	4	ARTIFACT DOC., GRID FORMATION
2-SEP	ED SCOLLON	4	SET UP OF GRID SE:1/1, ANOMALY INV.
	STEVE NYE	2	Survey Grid SE:1/1, Artifact Doc.
	TONY TYRELL	2	Survey Grid SE:1/1, Artifact Doc.
13-SEP	ED SCOLLON	2	GRID FORMATION
15-SEP	ED SCOLLON	3	SURVEY GRID SW:1/1*, SET UP NW:1/1
	TONY TYRELL	1	Survey Grid SW:1/1
16-SEP	ED SCOLLON	3	SURVEY GRID NW:1/1, ANOMALY INVEST.
18-Sep	ED SCOLLON	1	ANOMALY INVESTIGATION GRID NW:1/1
19-SEP	ED SCOLLON	2	Anomaly investigation Grid NW:1/1
	JERRY FORKEY	2	SITE ORIENTATION, ANOMALY INVEST.
25-SEP	ED SCOLLON	4	SURVEY GRID NW:1/1
	TERRY AUBIN	1	SITE ORIENTATION
	JERRY FORKEY	3	SURVEY GRID NW: 1 / 1
26-Sep	ED SCOLLON	4	SURVEY GRID NW: 1 / 1, ANOMALY INVEST.
27-SEP	ED SCOLLON	3	SURVEY GRID NW:1/1*, NE:1/1
	TONY TYRELL	2	SURVEY GRID NW:1/1, NE:1/1
28-Sep	ED SCOLLON	3	SURVEY GRID NE: 1/1*, SET UP NW:2/1
5-Ост	ED SCOLLON	3	SURVEY GRID NW:2/1, ANOMALY INVEST.
12-OCT	ED SCOLLON	3	ARTIFACT DOC., UNDERWATER VIDEO
	TONY TYRELL	1	ARTIFACT DOCUMENTATION
15-Ост	ED SCOLLON	3	SITE PREPARATION
19-Ост	ED SCOLLON	1	SITE PREPARATION
21-Ост	ED SCOLLON	2	SURVEY GRID NW:2 / 1*, VIDEO
25-Ост	ED SCOLLON	3	SURVEY GRID NE:2/1, ANOMALY INVEST.
	ED SCOLLON	2	SURVEY GRID NE:2/1*, ANOMALY INVEST.
23-Nov	ED SCOLLON	1	Underwater Video of Survey Ops.
14-DEC	ED SCOLLON	1	SITE INSPECTION
23	TOTAL SURVEY DAYS	85	TOTAL DIVES FOR 1999



DATE	DIVERS/PERSONNEL	#DIVES	SURVEY OBJECTIVE
21-Mar	ED SCOLLON	2	SURVEY OF GRID SE: 1/1
24-Mar	ED SCOLLON	2	SURVEY OF GRID SE:1/1*, SE:1/2
19-Apr	ED SCOLLON	2	SURVEY OF GRID SE:1/2
20-Apr	ED SCOLLON	2	SURVEY OF GRID SE:1/2
25-Apr	ED SCOLLON	3	SURVEY OF GRID SE:1/2
26-Apr	ED SCOLLON	1	Anomaly Investigation Grid SE:1/2
27-Apr	ED SCOLLON	3	SURVEY OF GRID SE:1/2*, NE:1/2
29-Apr	ED SCOLLON	2	ARTIFACT DOCUMENTATION GRID SE:1/2
З-Мач	ED SCOLLON	2	ARTIFACT DOCUMENTATION GRID SE:1/2
22-May	ED SCOLLON	2	ARTIFACT DOCUMENTATION GRID SE:1/2
26-May	ED SCOLLON	1	SITE ORIENTATION
	TODD BISSONETTE	1	SITE ORIENTATION
	STEVE NYE	0	SITE ORIENTATION
30-May	ED SCOLLON	3	SURVEY OF GRID NE:1/2
2-Jun	ED SCOLLON	2	SURVEY OF GRID NE:1/2
5-Jun	ED SCOLLON	2	SURVEY OF GRID NE:1/2
	МАТТ ВООТН	2	SURVEY OF GRID NE:1/2
16-Jun	ED SCOLLON	3	GRID FIELD EXTENSION
19-Jun	ED SCOLLON	3	GRID FIELD EXTENSION
20-Jun	ED SCOLLON	3	GRID FIELD EXTENSION
26-Jun	ED SCOLLON	2	GRID FIELD EXTENSION
28-Jun	ED SCOLLON	2	GRID FIELD EXTENSION
6-Jul	ED SCOLLON	2	GRID FIELD EXTENSION
7-Jul	ED SCOLLON	3	GRID FIELD EXTENSION
12-JUL	ED SCOLLON	3	GRID FIELD EXTENSION
	МАТТ ВООТН	3	GRID FIELD EXTENSION
15-JUL	ED SCOLLON	3	GRID FIELD EXTENSION
30-Jul	ED SCOLLON	1	SET UP OF GRID NW:2/2
	TONY TYRELL	1	SET UP OF GRID NW:2/2
31-JUL	ED SCOLLON	2	SITE PREPARATION
	МАТТ ВООТН	2	SITE PREPARATION
	Adam Kane	1	SURVEY OF GRID NE:1/2
	ROB WILCZYNSKI	1	SURVEY OF GRID NE:1/2
	PIERRE LAROCQUE	1	Survey of Grid NW:2/2
	BILL ATKINSON	1	Survey of Grid NW:2/2
2-Aug	ED SCOLLON	4	SITE PREPARATION - NE: 1/2
	Dan Carpenter	2	Survey of Grid NE:1/2*
	Dan Rock	2	Survey of Grid NE:1/2
	BILL LEEGE	1	SITE PREPARATION
	TONY TYRELL	2	SITE PREPARATION, SURVEY GRID SE:2/2
	ART COHN	1	Survey of Grid SE:2/2
	ROB WILCZYNSKI	2	Survey of Grid NW:2/2
	ADAM KANE	2	SURVEY OF GRID NW:2/2



	PIERRE LAROCQUE	2	SURVEY OF GRID NW:2/2
	BILL ATKINSON	2	SURVEY OF GRID NW:2/2
3-Aug	ED SCOLLON	1	Survey of Grid SE:2/2*
	STEVE NYE	1	Survey of Grid SE:2/2
	ART COHN	2	Survey of Grid SE:2/2
	BILL LEEGE	1	Survey of Grid SE:2/2
	TODD BISSONETTE	1	Survey of Grid SE:2/2
	ADAM KANE	2	Survey of Grid NW:2/2
	ROB WILCZYNSKI	2	Survey of Grid NW:2/2
	Doug Jones	2	Video of Survey Operations
	PIERRE LAROCQUE	1	Survey of Grid NW:2/2*
	BILL ATKINSON	1	Survey of Grid NW:2/2
4-Aug	ED SCOLLON	1	ANOMALY INVESTIGATION GRID SE:2/2
	BILL LEEGE	1	ANOMALY INVESTIGATION GRID SE:2/2
	TODD BISSONETTE	1	Survey of Grid SE:2/1
	ART COHN	2	Survey of Grid SE:2/1
	STEVE NYE	1	Survey of Grid SE:2/1
	МАТТ ВООТН	1	Survey of Grid SE:2/1
	ADAM KANE	2	Survey of Grid NW:1/2*
	ROB WILCZYNSKI	2	ANOMALY INVESTIGATION GRID NW:1/2
	PIERRE LAROCQUE	2	ANOMALY INVESTIGATION GRID NW:2/2
	BILL ATKINSON	2	ANOMALY INVESTIGATION GRID NW:2/2
8-Aug	ED SCOLLON	3	Survey of Grid SE:2/1
	МАТТ ВООТН	2	SURVEY OF GRID SE:2/1
	JERRY FORKEY	2	SURVEY OF GRID SE:2/1
9-Aug	ED SCOLLON	1	ARTIFACT DOCUMENTATION GRID SE:2/2
	TONY TYRELL	1	ARTIFACT DOCUMENTATION GRID SE:2/2
10-Aug	ED SCOLLON	4	SURVEY OF GRID SE:2.1*
	МАТТ ВООТН	3	SURVEY OF GRID SE:2/1
	Jerry Forkey	2	SURVEY OF GRID SE:2/1
16-AUG	ED SCOLLON	2	SURVEY OF GRID SE:3/1
	Jerry Forkey	2	SURVEY OF GRID SE:3/1
17-Aug	ED SCOLLON	2	SURVEY OF GRID SE:3/1
	МАТТ ВООТН	2	SURVEY OF GRID SE:3/1
	JERRY FORKEY	2	SURVEY OF GRID SE:3/1
	TONY TYRELL	1	SURVEY OF GRID SE:3/1
18-Aug	ED SCOLLON	2	Survey of Grid SE:3/2
	JERRY FORKEY	2	Survey of Grid SE:3/2
	МАТТ ВООТН	2	SURVEY OF GRID SE:3/1*
	TONY TYRELL	1	Survey of Grid SE:3/1
24-AUG	ED SCOLLON	2	Survey of Grid SE:3/2*
25-Aug	ED SCOLLON	4	SURVEY OF GRID SE:3/3*
	Jerry Forkey	2	SURVEY OF GRID SE:3/3
	МАТТ ВООТН	1	SURVEY OF GRID SE:3/3
	TONY TYRELL	1	SURVEY OF GRID SE:3/3
31-AUG	ED SCOLLON	2	Survey of Grid SE:2/3
	JERRY FORKEY	2	Survey of Grid SE:2/3
	МАТТ ВООТН	2	SURVEY OF GRID SE:2/3



1-SEP	ED SCOLLON	2	SURVEY OF GRID SW:2/1
	JERRY FORKEY	2	SURVEY OF GRID SW:2/1
5-SEP	ED SCOLLON	2	SURVEY OF GRID SW:2/1*
	TONY TYRELL	1	Survey of Grid SW:2/1
	GREG BRUNET	1	Survey of Grid SW:2/1
7-SEP	ED SCOLLON	1	SURVEY OF GRID SW:2/2
	МАТТ ВООТН	1	SURVEY OF GRID SW:2/2
14-SEP	ED SCOLLON	2	SURVEY OF GRID SW:2/2
15-SEP	ED SCOLLON	4	SURVEY OF GRID SW:2/2*, SW:1/2
	TONY TYRELL	1	SURVEY OF GRID SW:2/2
18-Sep	ED SCOLLON	2	SURVEY OF GRID SW:1/2*
22-SEP	ED SCOLLON	3	SURVEY OF GRID SW:3/1
25-Sep	ED SCOLLON	2	SURVEY OF GRID SW:3/1*, SW:3/2
27-SEP	ED SCOLLON	2	SURVEY OF GRID SW:3/2
	TONY TYRELL	1	SURVEY OF GRID SW:3/2
28-SEP	ED SCOLLON	3	SURVEY OF GRID SW:3/2*, SW:4/2
29-SEP	ED SCOLLON	3	SURVEY OF GRID SW:4/2*, SW:4/1
9-Ост	ED SCOLLON	3	SURVEY OF GRID SW:4/1*
11-Oct	ED SCOLLON	3	SURVEY OF GRID SE:4/1
13-Ост	ED SCOLLON	3	SURVEY OF GRID SE:4/1*
14-Ост	ED SCOLLON	3	SURVEY OF GRID SE:4/2
3-Nov	ED SCOLLON	3	SURVEY OF GRID SE:4/2*, SE:4/3
16-Nov	ED SCOLLON	1	SURVEY OF GRID SE:2/3*
54	TOTAL SURVEY DAYS	219	Total Dives for 2000
77	Survey Days to Date	304	TOTAL DIVES TO DATE



<u> 2001</u>	SURVEY SUMM	ARY - P	ERMIT #AR9904
DATE	DIVERS/PERSONNEL	#DIVES	SURVEY OBJECTIVE
	ED SCOLLON	1	VISUAL CHECK OF SITE
	ED SCOLLON	3	SURVEY GRID SE:4/3
15-Jun	ED SCOLLON	1	RECOVERY PREPARATIONS
	Dan Carpenter	1	RECOVERY PREPARATIONS
	PHIL LAMARCHE	1	RECOVERY PREPARATIONS
16-Jun	ED SCOLLON	5	RECOVERY PREPARATIONS
	Roger Harwood	2	RECOVERY PREPARATIONS
	DENNIS O'NEIL	2	RECOVERY PREPARATIONS
	GREG DUROCHER	1	RECOVERY PREPARATIONS
	Jim Millard	0	RECOVERY PREPARATIONS
17-Jun	ED SCOLLON	1	SITE INSPECTION
18-Jun	ED SCOLLON	4	RECOVERY PREPARATIONS
	Roger Harwood	2	RECOVERY PREPARATIONS
	DENNIS O'NEIL	2	RECOVERY PREPARATIONS
	GREG DUROCHER	2	RECOVERY PREPARATIONS
20-Jun	ED SCOLLON	3	RECOVERY PREPARATIONS
	GREG DUROCHER	3	RECOVERY PREPARATIONS
	DENNIS O'NEIL	2	RECOVERY PREPARATIONS
	Roger Harwood	0	RECOVERY PREPARATIONS
	Jim Millard	0	RECOVERY PREPARATIONS
23-Jun	ED SCOLLON	3	RECOVERY PREPARATIONS
	PHIL LAMARCHE	2	RECOVERY PREPARATIONS
	Roger Harwood	1	RECOVERY PREPARATIONS
	GREG DUROCHER	1	RECOVERY PREPARATIONS
	DENNIS O'NEIL	0	RECOVERY PREPARATIONS
25-Jun	ED SCOLLON	3	RECOVERY PREPARATIONS
	Roger Harwood	1	RECOVERY PREPARATIONS
26-Jun	ED SCOLLON	0	RECOVERY PREPARATIONS
	ART COHN	0	RECOVERY PREPARATIONS
	PIERRE LAROCQUE	0	RECOVERY PREPARATIONS
	ADAM KANE	0	RECOVERY PREPARATIONS
	Roger Harwood	0	RECOVERY PREPARATIONS
	Dan Carpenter	0	RECOVERY PREPARATIONS
	Dan Rock	0	RECOVERY PREPARATIONS
	TONY TYRELL	0	RECOVERY PREPARATIONS
	МАТТ ВООТН	0	RECOVERY PREPARATIONS
	JERRY FORKEY	0	RECOVERY PREPARATIONS
	BILL LEEGE	0	RECOVERY PREPARATIONS
	DENNIS O'NEIL	0	RECOVERY PREPARATIONS
	GREG DUROCHER	0	RECOVERY PREPARATIONS
	PHIL LAMARCHE	0	RECOVERY PREPARATIONS
28-Jun	Dan Carpenter	1	SITE VIDEO
	Dan Rock	1	SITE VIDEO



29-Jun	ED SCOLLON	1	ARTIFACT RECOVERY
	ART COHN	3	ARTIFACT RECOVERY
	PIERRE LAROCQUE	3	ARTIFACT RECOVERY
	TODD BISSONETTE	1	ARTIFACT RECOVERY
	STEVE NYE	2	RECOVERY VIDEO
	PHIL LAMARCHE	0	SURFACE SUPPORT
	Roger Harwood	0	SURFACE SUPPORT
	Dan Rock	0	SURFACE SUPPORT
	Dan Carpenter	0	SURFACE SUPPORT
	Матт Воотн	0	SURFACE SUPPORT
	BILL ATKINSON	0	SURFACE SUPPORT
	ADAM KANE	0	SURFACE SUPPORT
30-Jun	ALL MEMBERS	0	ARTIFACT REMOVAL
	ED SCOLLON	1	EQUIPMENT RECOVERY
	ED SCOLLON	2	SURVEY GRID SE:4/3*
	Матт Воотн	1	SURVEY GRID SE:4/3
	Roger Harwood	1	SURVEY GRID SE:4/3
6-Aug	ED SCOLLON	3	SITE PREPARATION
	Матт Воотн	2	SET UP OF GRID SE:1/3
	JERRY FORKEY	1	SET UP OF GRID SE:1/3
20-Aug	ED SCOLLON	3	SET UP OF GRID SE:1/2, SE:2/2
	ART COHN	0	SURVEY COORDINATION
	PIERRE LAROCQUE	1	SITE PREPARATION
	BILL ATKINSON	0	SURFACE SUPPORT
	ADAM KANE	1	SURVEY GRID SE:2/2
	ERICK TICHONUK	1	SURVEY GRID SE:1/2
	JOHN BUTLER	1	SURVEY GRID SE:1/2
	Том Кееге	0	SURFACE SUPPORT
	МАТТ ВООТН	2	SET UP OF GRID SE:1/2, SE:2/2
	BILL LEEGE	0	SURVEY ORIENTATION
	JERRY FORKEY	0	SURVEY ORIENTATION
	TODD BISSONETTE	1	SURVEY GRID SE:1/2
	TONY TYRELL	0	SURVEY ORIENTATION
	Dan Rock	0	SURVEY ORIENTATION
	STEVE NYE	1	SURVEY GRID SE:2/2
	Doug Jones	1	UNDERWATER VIDEO OF SURVEY OPS
	PHIL LAMARCHE	1	SURVEY GRID SE:1/2
	Roger Harwood	0	SURVEY ORIENTATION
	CHRIS FOX	1	SURVEY GRID SE:2/2
	JOHN TOMKINS	1	SURVEY GRID SE:2/2
21 - AUG	PIERRE LAROCQUE	2	SURVEY GRID SE:1/2*
	BILL ATKINSON	2	SURVEY GRID SE:1/2
	ART COHN	2	SURVEY GRID SE:2/2, SE:1/3
	BILL LEEGE	1	SURVEY GRID SE:2/2
	ERICK TICHONUK	2	SURVEY GRID SE:2/2*, SE:1/3*, NE:1/3
	Том Кееге	2	SURVEY GRID SE:2/2, SE:1/3, NE:1/3
	МАТТ ВООТН	2	SURVEY GRID SE: 1/3, SITE PREP.
	ED SCOLLON	4	ANOMALY INVESTIGATION, SITE PREP.



	JOHN TOMKINS	1	SURVEY GRID NE:2/2
	STEVE NYE	2	SURVEY GRID SE:1/3, NE:2/2
	TONY TYRELL	2	SURVEY GRID SE:1/3, NE:1/3
	JOHN BUTLER	2	SURVEY GRID SE:1/3, NE:1/3
22-Aug	Матт Воотн	2	SURVEY GRID NE: 1/3*, NE: 2/3*
	BILL LEEGE	2	SURVEY GRID NE: 1/3, NE: 2/3
	ADAM KANE	2	SURVEY GRID NE:2/2
	CHRIS FOX	2	SURVEY GRID NE:2/2
	STEVE NYE	2	SURVEY GRID NE:2/2*
	Dan Rock	2	SURVEY GRID NE:2/2
	ED SCOLLON	2	SET UP GRID NE:2/3, ANOMALY INVEST.
	ERICK TICHONUK	1	SURVEY GRID NE:2/3
	Том Кееге	1	SURVEY GRID NE:2/3
	PIERRE LAROCQUE	2	SURVEY GRID NE:2/3, SW:2/3
	BILL ATKINSON	2	SURVEY GRID NE:2/3, SW:2/3
	ART COHN	2	SET UP GRID SW:2/3, SURVEY SW:1/3
	TONY TYRELL	2	SET UP GRID SW:2/3, SURVEY SW:1/3
23-Aug	ADAM KANE	1	ARTIFACT DOCUMENTATION GRID SE:2/2
	Том Кееге	1	ARTIFACT DOCUMENTATION GRID SE:1/2
	ADAM KANE	1	SURVEY GRID SW:1/3*
	Том Кееге	1	SURVEY GRID SW:1/3
	PIERRE LAROCQUE	2	SURVEY GRID SW:2/3*, NW:2/3
	BILL ATKINSON	2	SURVEY GRID SW:2/3, NW:2/3
	ED SCOLLON	2	SURVEY GRID SW:2/3, ANOMALY INVEST.
	TODD BISSONETTE	2	SURVEY GRID SW:2/3, ANOMALY INVEST.
	JOHN TOMKINS	2	SURVEY GRID SW: 1/3, NW: 2/3
	ART COHN	1	SURVEY GRID SW: 1/3
	STEVE NYE	1	SURVEY GRID SW:1/3
	DAN ROCK	1	SURVEY GRID SW:1/3
	МАТТ ВООТН	2	SURVEY GRID NW:2/3
	BILL LEEGE	1	SURVEY GRID NW:2/3
25-Aug	ED SCOLLON	3	SITE PREPARATION, ANOMALY INVEST.
27-Aug	ART COHN	2	SITE PREPARATION, SURVEY GRID NW: 1/3
	JOHN TOMKINS	2	SURVEY GRID NW:2/3*, NW:1/3
	PHIL LAMARCHE	2	SURVEY GRID NW:2/3, NW:1/3
	PIERRE LAROCQUE	2	SURVEY GRID NW:2/3, NW:1/3
	BILL LEEGE	1	SURVEY GRID NW:2/3
	Dan Carpenter	2	SURVEY GRID SW:2/4
	STEVE NYE	2	SURVEY GRID SW:2/4
	ERICK TICHONUK	1	SURVEY GRID SW:2/4
	Матт Воотн	1	SURVEY GRID SW:2/4
28-Aug	PIERRE LAROCQUE	1	SURVEY GRID NW:1/3
	BILL ATKINSON	1	SURVEY GRID NW:1/3
	CHRIS SABICK	1	SURVEY GRID NW:1/3
	ERICK TICHONUK	1	SURVEY GRID NW:1/3
	TONY TYRELL	1	SURVEY GRID SW:2/4
	Матт Воотн	1	SURVEY GRID SW:2/4
	Dan Carpenter	1	SURVEY GRID SW:2/4



	JOHN TOMKINS	1	SURVEY GRID SW:2/4
29-Aug	МАТТ ВООТН	2	SURVEY GRID NW:1/3*
	BILL LEEGE	2	SURVEY GRID NW:1/3,
	STEVE NYE	2	SURVEY GRID SW:2/4*, NW:1/4
	Dan Rock	2	SURVEY GRID SW:2/4, NW:1/4
	PHIL LAMARCHE	2	Anomaly Investigation
	CHRIS FOX	2	ARTIFACT DOCUMENTATION GRID NW:2/3
	CHRIS SABICK	2	ARTIFACT DOCUMENTATION GRID NW:2/3
	ED SCOLLON	3	ANOMALY INVESTIGATION
30-Aug	МАТТ ВООТН	1	SURVEY GRID NW:1/4
	BILL LEEGE	1	SURVEY GRID NW:1/4
	JOHN TOMKINS	1	SURVEY GRID NW:1/4
	PHIL LAMARCHE	1	SURVEY GRID NW: 1/4
	CHRIS FOX	1	ARTIFACT DOCUMENTATION GRID NW:2/3
	ED SCOLLON	1	UNDERWATER VIDEO, ANOMALY INVEST.
	ADAM KANE	1	ANOMALY INVESTIGATION
	ERICK TICHONUK	1	ANOMALY INVESTIGATION
	PIERRE LAROCQUE	1	DGPS Survey of Site Coordinates
	RICHARD BENNETT	0	DGPS Survey of Site Coordinates
	ART COHN	1	EQUIPMENT RECOVERY
	CHRIS SABICK	1	EQUIPMENT RECOVERY
17-SEP	ED SCOLLON	3	ANOMALY INVESTIGATION
18-SEP	ED SCOLLON	1	ARTIFACT DOCUMENTATION GRID NW:1/4
15-Ост	ED SCOLLON	2	Underwater Video, Equipment Recov.
	PHIL LAMARCHE	2	ARTIFACT DOCUMENTATION GRID SW:2/2
28	TOTAL SURVEY DAYS	215	TOTAL DIVES FOR 2001
105	SURVEY DAYS TO DATE	519	TOTAL DIVES TO DATE

D	Durena (Denace : : : : : : : : : : : : : : : : : : :	#0	Curry Fra Con the Control of the Con
DATE	DIVERS/PERSONNEL	#DIVES	SURVEY OBJECTIVE
	ED SCOLLON	1	SET UP OF GRID SE:2/2 FOR RESURVEY
	ED SCOLLON	2	SURVEY OF GRID SE:2/2
	ED SCOLLON	2	SURVEY OF GRID SE:2/2, ANOMALY INVEST.
	ED SCOLLON	3	SURVEY GRID SE:2/2, ANOMALY INVEST
	ED SCOLLON	3	SURVEY OF GRID SE:2/2, ANOMALY INVEST.
	ED SCOLLON	2	SURVEY OF GRID SE:2/2*, ARTIFACT DOCUM
	ED SCOLLON	3	SURVEY OF GRID SE: 1/2, ANOMALY INVEST.
	ED SCOLLON	2	SURVEY OF GRID SE: 1/2
	ED SCOLLON	1	GRID FIELD EXTENSION
	ED SCOLLON	2	GRID FIELD EXTENSION
	ED SCOLLON	3	GRID FIELD EXTENSION
	ED SCOLLON	3	GRID FIELD EXTENSION
	ED SCOLLON	4	SITE PREPARATION
19-AUG	ED SCOLLON	2	SITE PREPARATION
	TODD BISSONETTE	1	SITE PREPARATION
	PIERRE LAROCQUE	2	SITE PREPARATION
20-AUG	Матт Воотн	2	SURVEY GRID NW:2/8
	CHRIS FOX	2	SURVEY GRID NW:2/8
	ERICK TICHONUK	2	SURVEY GRID NW: 2/4
	SARAH LYMAN	2	SURVEY GRID NW:2/4
	ART COHN	1	SURVEY GRID NW:2/4
	BILL LEEGE	1	SURVEY GRID NW:2/4
	ADAM KANE	1	SURVEY GRID NW:2/8
	ROB WILCZYNSKI	2	SURVEY GRID NW:2/8
	PIERRE LAROCQUE	2	SURVEY GRID NW:2/8
_	TONY TYRELL	2	SURVEY GRID NW:2/8
21-AUG	ED SCOLLON	2	ANOMALY INVEST. SURVEY OF GRID NW:2/4
	CHRIS FOX	2	ANOMALY INVEST. GRIDS NW:2/4 NW:2/8
	TODD BISSONETTE	2	Anomaly invest. Grids NW:2/4 NW:2/8
22-Aug	TODD BISSONETTE	1	SURVEY GRID NW:2/8
	PIERRE LAROCQUE	1	SURVEY GRID NW:2/8
	ERICK TICHONUK	1	SURVEY GRID NW:2/8
	SARAH LYMAN	1	Survey Grid NW:2/8
	ADAM KANE	1	SURVEY GRID NW:2/8*
	ROB WILCZYNSKI	1	SURVEY GRID NW:2/8
23-AUG	BILL LEEGE	2	SURVEY GRID NW:1/4*, NW:1/5
	ART COHN	2	SURVEY GRID NW:1/4, NW:1/5
	SARAH LYMAN	2	Survey Grid NW:1/8
	PIERRE LAROCQUE	2	SURVEY GRID NW:1/8
	PHIL LAMARCHE	2	SURVEY GRID NW:1/5, ANOMALY INVEST.
	ED SCOLLON	2	SURVEY GRID NW:1/5, ANOMALY INVEST.
	ROB WILCZYNSKI	2	Survey Grid NW:1/5, NW:1/8
	ADAM KANE	2	Survey Grid NW:1/5, NW:1/8



24-Aug	Ed Scollon	3	SURVEY GRID NW:1/8*, ANOMALY INVEST.
26-Aug	ADAM KANE	2	Survey Grid NW:1/7
	ROB WILCZYNSKI	2	SURVEY GRID NW: 1/7
	BILL LEEGE	2	SURVEY GRID NW: 1/5*, NW:2/5
	ART COHN	2	SURVEY GRID NW: 1/5, NW:2/5
	Sarah Brigadier	2	SURVEY GRID NW: 1/7*
	PIERRE LAROCQUE	2	Survey Grid NW:1/7
	ED SCOLLON	2	SITE PREPARATION, ANOMALY INVEST.
27-Aug	МАТТ ВООТН	2	SURVEY GRID NW:2/5*
	PIERRE LAROCQUE	2	SURVEY GRID NW:2/5
	ADAM KANE	2	SURVEY GRID NW:2/7
	ROB WILCZYNSKI	2	Survey Grid NW:2/7
	Sarah Brigadier	2	SURVEY GRID NW:2/5, SW:1/5
	ERICK TICHONUK	2	SURVEY GRID NW:2/5, SW:1/5
	ED SCOLLON	2	ANOMALY INVESTIGATION
28-Aug	ED SCOLLON	2	OGS DGPS Survey, British L. Survey
	ART COHN	2	BRITISH LINE SURVEY @ SAVAGE ROCK
	TONY TYRELL	2	BRITISH LINE SURVEY @ SAVAGE ROCK
	ADAM KANE	2	BRITISH LINE SURVEY @ SAVAGE ROCK
	МАТТ ВООТН	2	BRITISH LINE SURVEY @ SAVAGE ROCK
	CHRIS FOX	2	BRITISH LINE SURVEY @ SAVAGE ROCK
	ROB WILCZYNSKI	2	BRITISH LINE SURVEY @ SAVAGE ROCK
	Sarah Brigadier	2	BRITISH LINE SURVEY @ SAVAGE ROCK
	ERICK TICHONUK	2	BRITISH LINE SURVEY @ SAVAGE ROCK
	PIERRE LAROCQUE	1	BRITISH LINE SURVEY @ SAVAGE ROCK
29-Aug	ADAM KANE	2	SURVEY NW:2/7, ANOMALY INVEST.
	Sarah Brigadier	2	SURVEY NW:2/7, ANOMALY INVEST.
	МАТТ ВООТН	1	SURVEY GRID SW: 1/5
	ERICK TICHONUK	2	SURVEY GRID SW: 1/5
	ROB WILCZYNSKI	2	SURVEY GRID SW: 1/5, NW:2/7*
	CHRIS FOX	2	SURVEY GRID SW: 1/5, NW:2/7
	ART COHN	1	SURVEY GRID SW: 1/5
	ED SCOLLON	2	OGS DGPS Survey, Am. West/British
30-Aug	ROB WILCZYNSKI	1	SURVEY GRID SW: 1/5*
	CHRIS FOX	1	SURVEY GRID SW: 1/5
	ERICK TICHONUK	2	EQUIPMENT RECOVERY @ SAVAGE ROCK
	ED SCOLLON	3	SURVEY GRID NW:2/6, ANOMALY INVEST.
3-Sep	ED SCOLLON	3	SURVEY GRID NW:2/6*, ANOMALY INVEST.
	ED SCOLLON	3	SURVEY GRID NW:1/6, ANOMALY INVEST.
	ED SCOLLON	2	SURVEY GRID NW:1/6, ANOMALY INVEST.
	ED SCOLLON	2	SURVEY GRID NW:1/6*, ANOMALY INVEST.
28	TOTAL SURVEY DAYS	162	TOTAL DIVES FOR 2002
133	SURVEY DAYS TO DATE	681	TOTAL DIVES TO DATE



APPENDIX 7: ARCHAEOLOGICAL PERMITS

Page 1 Edwin Scolien - Permit AR9904 "Prof Lend" <plord@MAIL NYSED GOV> From NYSPTRB.TRBGENRL PO(EScolor) NYSPGATE.GWIA(1cm+@ Ta: Date: Mon, Sep 13, 1999 12:48 PM Subject: Permit AR9904 The application for this permit, to survey the Valoour Island area as indicated, has been approved by the State Education Department and the Office of General Services, which constitutes approved of the permit for one year of this date Pháp Lred, Jř. Acting Chief, Historical Survey New York State Museum Albany, NY 12230 plord@mail.rysed.gov Webeite, http://www.nyuminyood.gov Page 1 Edwin Scallon - Header Received: from MAIL NYSED GOV ([149.10.176.86]) by treopers state my us, Mon. 13 Sep 1999 12:52:30 -0400 Received: from DOMAIN1-Message, Server by MAII, NYSED GOV with Novell, CroupWise, Mun, 13 Sep 1999 12:49:28:-0400 Message Id: <s7dc/2d8-090@MAII. NYSED GUV> X-Matter Novell GroupWise 5.2 Date Mon, 13 Sep 1999 12 48 44 -0400 From "Phil Lord" splord@MAIL NYSED GOV> To loran@sover not, escolon@troopers state ny sa Subject: Permit AR9904 Mine-Version: 1.0 Content-Type: text/plant charact=US ASCII Content-Transfer-Encoding: quirted-printable Cuntent-Disposition: white



Permit for Intrusive Archaeological Research on U.S. Naval Cultural Resources

PERMITTEE NAME-Autour B. Colm.

ADDRESS- 4172 Busin Hurbor Rd., Vergennes, VT 09491

PHONE: 802:475-2022 FAX: 802:475-2953 E-MAII. ADDRESS- lemmification net

AFFILIATION-Dissense, Lake Champlain Maritime Museum

PROJECT TITLE- Valcous Bug Research Project

PROJECT'S NHC ASSIGNED NUMBER- LCMM-2001-001

SCOPE OF NON-INTRUSIVE WORK ALLOWED- Recovery of specific scatter artifacts, rediment removal via manual means, large boles to be writted. All objects to be under the case of manuar's conservation.

LOCATION, INCLUDING LATITUDE AND LONGITUDE AND OR UTM DATA-Information protected by Note:


NAME OF THE SHIP WRECK OR BUREAU NUMBER OF THE AIRCRAFT WRECK-Isolated scatter field of objects believed to be from the Revolutionary War battlefield site, Valcour Island.

NAME OF PRINCIPAL INVESTIGATOR IF DIFFERENT THAN APPLICANT-

NAME, ADDRESS, AFFELIATION AND BELIATIONSHIP OF COLLEAGUES TO BE COVERED BY PERMIT- Adam I. Kane, Numberl Archaeologist, Cleistopher R. Sabiek, Director of Conservation Lake Champlain Maritime Wisseum

Signature of themsiles our his person of the person of the

APPENDIX 8: VALCOUR BAY RESEARCH PROJECT: REDISCOVERING A MOMENT IN TIME



A Moment in Time

uring the Battle of Valcour Island, a tragic explosion took place aboard the gunboat *New York*. A combination of recent archaeological and historical research has revealed this forgotten story.

Benedict Arnold, writing from Schuyler Island during the retreat on October 12th, had reported that "the New York lost all her officers except her Captain." Ironically, of the eight gunboats in Arnold's fleet, the New York was the only one that survived the three-day engagement in 1776. New York met her fate a year later when she was intentionally destroyed by her crew at Skenesborough (now Whitehall) to prevent her from falling into British hands during General John Burgoyne's invasion of Lake Champlain in July, 1777.

While researching the Battle of Valcour Island, historian George Quintal located a pension record for Jonas Holden, a sergeant aboard New York during the Battle of Valcour Island. In order to request government support, a Revolutionary War veteran had to describe his military service and explain his needs. From Sergeant Holden's pension record we learn that his right



Accessed fragments of the burst cannon from the guseboot New York

arm and side were injured during the battle, when one of the New York's cannon burst while firing, and that the New York's Lieutenant, Thomas Rogers, was killed in the same explosion.

After the war, Sergeant Holden moved to Wallingford, Vermont where he lived to the age of 83. He and his wife Sarah were the parents of 12 children. Lieutenant Thomas Rogers left a wife, Molly, who was pregnant at the time of her husband's death. Sometime after her husband's loss, she erected a stone memorial in his memory at the Fairview cemetery in Westford, Massachusetts. The marker is reproduced below.

Valcour Bay Research Project



In 1999, New York Scare Police diver Ed Scollon made an extracedinary discovery: a custon from the Buelle of Vidcour Mand. This discovery stiggered the beginning of the Vidcour Bay Research Project.

When the gam of the harde fell silent, an array of debris remained on the lake bottom, marking the trajectories of shore fixed, artifacts has or sweps

overboard, and inflators of planks and rigging sharcood by can-

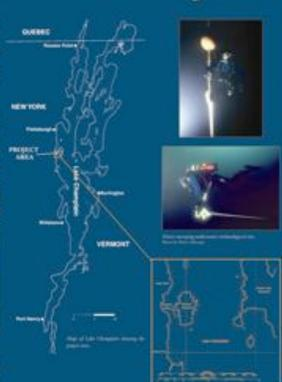
non fire, For more than a century, the submerged bathlefield at Valouer Bay new momentum attempts to liciate and moreor archaeological materials.

Pohape the box remembred event occurred in 1935 when Colonel Lorento Hugherd located and reserved the gurbout Philadejiria, which, according to Commidon Arrold "and one boar after the suggestion was over." After spending 25 years exhibited on Lake Champlain, in 1961 the Philadejiria was proved to the Seathannian



Samuel Street, or other Designation of the last of the

Institution in Washington DE. for permanent exhibit in the National Massaur of American History. The Barde of Volcour Island site was awarded National Historic Landmark status that same proc.





Status Statistics and und 10

Only in recent times has society began to recognize the value of "underwater culrand heritage" and discuss how it should be managed, preserved and duard. On Lake Champhin this harled to a comprohensive program of survey, decommutation, exhibition, education and public access, with widespend participation.

The Volcour Bay Research Project (VBRP) in a compensive office between a dedicated trains of volunteer sport divers and the Markinse Rosearch Institute of the Lake Champkin Mattime Mousen.



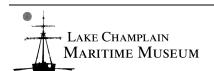
White my makes in terms have placed



The District Control of the Assessment Control Control

The goal of this phase of the VDRP is the perservation and aparematic mapping of the submarged battlefield. Teams of directs equipped with metal detectors are surveying the site and documenting the artifacts they became.

The VBRP has received support, encouragement and permits from New York State officials, the Neval Historical Center, the Department of Defense Laguey Resource Fund, the Assortion Bartlefeld Protection Program of the National Park Service and the Lake Characteris Basin Program.



Surveying Valcour Bay



many near marking or littlest than 150 and your public play that our state from our in the second

he study of underwater battlefields is a new area of research in the field of archaeology. The Valcour Bay Research Project is the first time that the scattering of artifacts that remain underwater at the site of a naval engagement (known as "underwater battlefield scatter") has been systematically examined. A new survey method was developed by the research team specifically for this project.




though no to physicism in Tilener No.

The Valcour Bantlefield project area lies beneath 40–50 feet of cold fresh water. The bottom of Valcour Bay is a featureless plane of soft beownish-gray silt. These sediments have preserved the artifacts well, but

can also cause poor visibility. The silt is so loosely deposited that even minor disturbances cause it to rise into the water col-

umns where it remains suspended. Within minutes of beginning work, the movement of divers and survey equipment can reduce visibility to just a few inches.

The divers needed a survey method that could effectively guide their efforts to locate and accurately map artifacts and cultural remains. PVC (polyvinyl chloride) posts were





(Name and sold discuss

and south ends of the grid.

Additional PVC posts were
then placed at 3-foot intervals along these measuring
tapes. When these posts were
installed, the tape would
then be removed and used

to create the "transect" lines that guide the diver across the grid. Team members used metal detectors to locate buried metallic objects by slowly owneping the detector along the designand survey lines. When an artifact was detected, its location was recorded and plotted on the site map.



Mondon of the Sident Big Street Plant also note in

Although the approach was simple and straightforward, implementing it underwater was challenging. Dive plans were commonly rehearsed on land, because communication underwater is limited to hand signals and notes written on clipbounds.

bers were required to fill out a record to keep accurate track

of the survey's progress. At the end of the 2001 field season, researchers had conducted over 500 dives on the site, and surveyed a total of 90,000 square feet of bottomlands.



The 1980 also was propose to move profit to free Saliner Re-



Alice Disc add, Stanf profiles in the transet grid

Artifact Recovery





marketing of the course fragment

The recovered artifacts were immediately put under the care of LCMM conservators, and stabilized for their journey to the museum's Conservation Lab at Basin Harbor, Vermont.

This initiative is the most recent development in over two decades of ongoing LCMM fieldwork and research related to the Revolutionary War era. Previous important milestones include the

100

n June 30, 2001, an extraordinary group of partners, supporters and well-wishers including Patrick Leaby, U.S. Senator from Vermont, and Hillary Rodham Clinton, U.S. Senator from New York, joined Lake Champlain Maritime Museum aboard the Lake Champlain Transportation Company ferry Adirondrok for the raising of a group of important relics from the submerged Valcour Island Battlefield. This event, which took place in the year of the 225th anniversary of the historic battle, was designed to preserve key artifacts from the submerged burdefield, and make them available for research and for public appreciation.



Auf to right, Ed Briller, der Coles, 19. Brissen Miller Bedfort Clause, CN Brissen Named Austy, Planskagel Mass Claus Brissen All Name Annual Bestiel



Andrew of Miletin again 1770 person (Pedel Spine II



Allows not receive along the latter by a streament by

construction and launching of the replica 1776 gambout Philadelphia II in 1989–91; locating the last mining versel from Benedict Arnold's Valcour Island fleet in 1997; and in 1998, production of the exhibition and video Key to Liberty: the Resultationary War in the Champlain Valley.





Conservation of Artifacts from Valcour Bay



At the party of th

The conservation of artifacts from an underwater site, such as the Valcour bland hardefield, is a long, complex parcers, Artifacts that have been busind in the thick site at the bostom of Lake Champlain exist in an extensely stable environment. When objects are removed from this continuous and exposed to the site story can begin to devokance with smaring speed. Artifacts that had transited virtually unchanged on the lake bostom for more than two bundred years can around be to door in a matter of days at words. Therefore it is an excession's expossibility to example any terms accounted are properly preserved for farast study and incorporation.



The same of the sa

The majority of artifacts from the Volcone Bay Research Project are composed of iron. They range in size from 2 or, canister also to the 700 B, martile poetion of the case now. Dopping this wide range

of sizes, all the inon artificats underwent the name general treatment. Committee was returned using a procon called "electrolysis," which falses test off iron by causing bubbles to firm on the surface of the iron. After removing the run, the artificat were sized with water

and coated with turnic acid that forms a black personne layer on the metal's surface. Finally, to coase that are new one would form, the artifacts were submarged in molton was that molates them from the oxygen and humidity in the servicement.





No. of class was being all all the same

Artifacts made of for including) wood, are particularly fragile when tensored from the lake. If simply allowed to day out they shrink and collapse, becoming extremely fragile and of firth value for farme study. In count that this docust happen, the artifacts from Videour Bay were impregnated with pipe evoin to



Mr Milliant place a made on

support their warrelogged word cells and persons their celllapse. This was accomplished by delephaning the word or composite artifacts in isopeopyl alcohol. Once all the water in the artifacts that here explained with alcohol, church of pionnois were dissolved into the disolod in the tank. The rosin sceped slowly into the wood cells and when the alcohol was allowed to empress the rosin-hardened, strengthening the cells and halping these to assain their proper shape.



term and the set the last the plat comp


The leadure flap of the carridge has was conserved using a new technique developed or Tenas ARM. University. The leadure was extensively deleptored using boths of accross and othered. The leadure was then transferred to a comminer of efficient oil and placed in a vacuum chamber. The vacuum helped the ullicone oil and placed in a vacuum chamber. The vacuum helped the ullicone oil to completely processes the artifact. Once fully accusted the leature was exposed.

to another chemical that caused the tilicone molecules to bond trigether, supporting and energiboring the cells of the artifact. This iteatment produces leafner that looks extremely material and is wronnearly earlie.

Conservation requires to count the long-term stability of artificats is an important part of the Valence Bay Research Project. To learn more about the conservation process, please feel for to visit or conservation for Conservation Maintenance.



The second secon



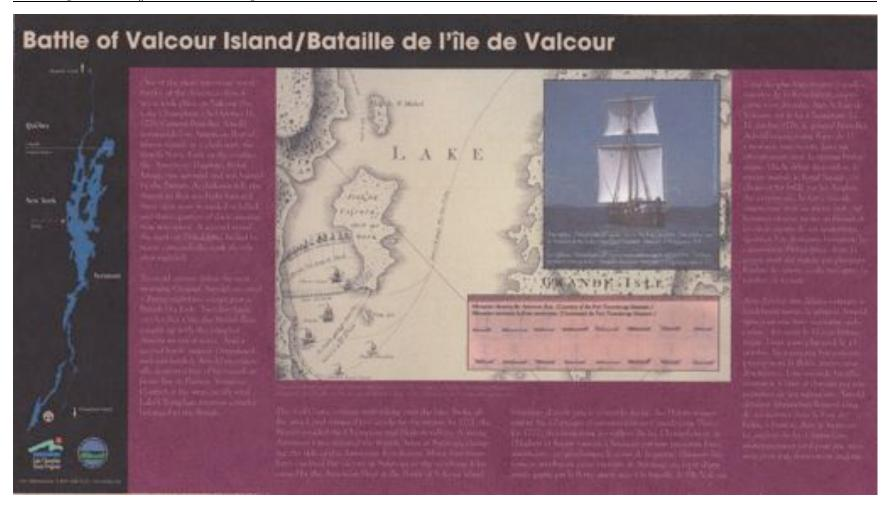


The Future: Where do we go from here? he Valence Bay Research Project is shodding new light on a The submerged Stattle of Valence Island archaeological site is conedirect in American history. Mapping the substanged naised within a large area of lake bottom. It will take a my remains of the barde has generated new information and years to fully explore the area whose over 225 years upo Rebel and od a focused recramination of the historical smoot. British forces constructed one number. The masserial that full to the lake bottom sharing that October 11th battle commons as with the The systematic mapping of a submerged, scattered buttlefield people, during and anaryment, who participated in an event that has never been done before, but it is now possible thanks to technolholped define the new nation. ngy and the dedication of the voluntur disc team. In the process. Each count's results, when a find provide a section of will have a correlative office. The Values of the Section of Property points parts look forward to aborting that reserging many with the public. the VERP is providing regional sport disces with a rewarding absonative to private soliciting. This will have, we expect, a positive impact in preserving the integrity of these undermater sites. would like to thank the following institutions for their support and encouragement. nerican Bathefield Protection Program of National Park Service, Washington, D.C. Russell Bellios, Fooding Hills, MA Breakwaire Cafe and Gell. Burlington, VT Department of Defense Legacy Resource Management Program, Washington, D.C. Champlain Dive Centre, Plattsburgh, NY New York Stone Department of Environmental Conservation Rod and Dodie Giler, Port Jackson, NY New York State Office of Parks. Recreation, and Historic Preservation Lake Champlain Basin Program, Grand Isle, VT New York State Museu Lake Champlain Maritime Museum, Busin Harber, VT New York State Office of General Services: Luke Champlain Transportation Company, Burlington, VT U.S. Senator Pherick J. Leaby, Vermout and staff Dr. and Mrs. David McDowell, Peru, NY U.S. Senator Hillary R. Clinton, New York and staff New York State Senator Rouald B. Stafford Shadows & Light Design, Burlington, VT United States Court Goard Station, Burlington, VT Bursen's Too Service, South Budington, VT Waterfront Diving Center, Burlington, VT




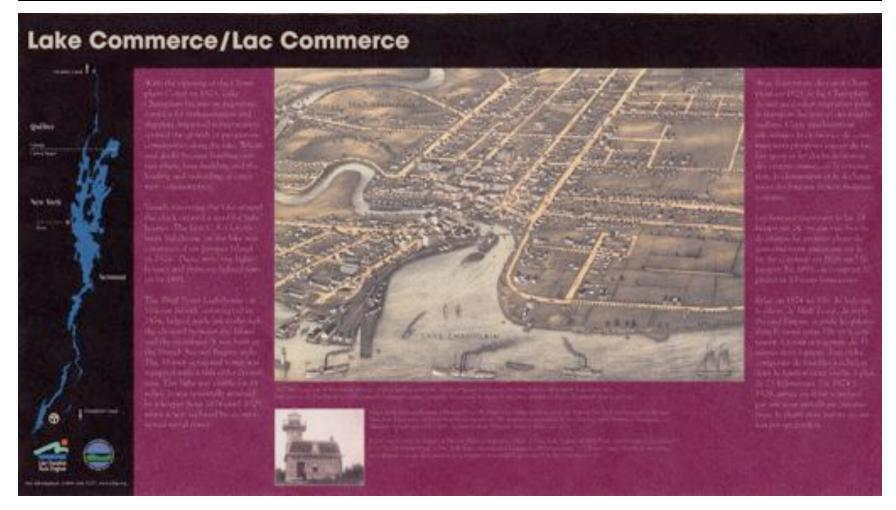
APPENDIX 9: WAYSIDE EXHIBITS AT THE PERU BOAT LAUNCH


















CHAPTER VII:APPENDIX 10: CONSERVATION TECHNIQUES

This appendix describes the general conservation methods that were used to treat the artifacts recovered during the VBRP. Each technique has a corresponding number. Reference to this number can be found in the description of each artifact within the body of this report.

ARTIFACT DOCUMENTATION

The conservation of each artifact began with a detailed recording through written descriptions, drawings, and photography. The artifact must be documented prior to any treatment to record its pre-treatment condition. Photographs and scale drawings also allow researchers to use a collection for comparison and study without actually handling the artifacts.

In addition to recording the artifact itself, it is important to carefully document every step of the conservation process for future reference. This allows conservators and curators in the future to fully assess the condition and history of an artifact and develop additional treatments should they prove necessary.

After conservation the artifact should again be carefully described, drawn and photographed. This final stage of documentation allows conservators to determine any change that occurred during treatment and makes the information available to researchers who do not have direct access to the artifact or collection.

1. IRON ARTIFACTS

After initial cleaning and documentation the artifacts are put through Electrolytic Reduction (ER). ER is an electrochemical reaction maintained by an externally applied electrical current that can be used to conserve metal. An electrolytic cell is made in a vat that contains two electrodes, the anode (+ charge) and cathode (- charge), submerged in an electrolyte solution. A variety of electrolytes can be used, LCMM choose a dilute solution of Sodium Carbonate (soda ash) for the VBRP artifacts. Electricity for the cell is provided by an adjustable direct current (DC) power supply. The artifact to be cleaned is attached to the cathode, and mild steel mesh is attached as the anode. As the electrochemical reaction takes place, positively charged metallic ions are attracted to the artifact and hydrogen is evolved, while oxygen and chloride ions are attracted to the sacrificial anode. The evolution of hydrogen is the primary corrosion removing mechanism in the ER treatment, and hydrogen bubbles form along the surviving iron of an artifact; they help to loosen and flake off corrosion as they escape to the surface.

Once the corrosion has been removed, it is necessary to rinse the remaining electrolyte from the iron. This is accomplished by placing the object in three baths of boiling deionized water for 30-60 minutes each. Rinsing is followed by the application of tannic acid. When tannic acid coats the surface of an iron artifact it reacts with the metal and forms a black, protective coating of ferric tannate. Ferric tannate is a stable corrosion product that helps to create a barrier between the iron artifact and oxygen and humidity that can cause the formation of new corrosion cells.

The final step in the treatment of iron is the application of a non-permeable sealant that acts as an oxygen and moisture barrier. The VBRP artifacts were sealed by submerging them in microcrystalline wax, heated to 300 F, then allowing them to cool, leaving a thin film of wax as a sealant barrier. The use of heated microcrystalline wax also completely dehydrates the iron before sealing it. The high temperature to which the wax is heated causes any remaining moisture to evaporate before the artifact is sealed.

2. LEAD ARTIFACTS

Lead artifacts were treated in a process that closely follows the technique used for iron objects. The three-step process involves corrosion removal, rinsing, and sealing. Lead oxide is the corrosion product generally found on lead artifacts from fresh water environments. Lead oxide is a stable corrosion product that hides surface details and is frequently removed to facilitate the artifact's study. Lead artifacts were put through a short ER session to remove the outer layer of lead oxide. Residual electrolyte was removed in boiling deionized water baths, and the artifacts were dehydrated and sealed from the environment with molten microcrystalline wax.

3. CUPREOUS ARTIFACTS

The conservation of copper and its alloys begins with removing any corrosion that has formed on the surface of the object. This was accomplished by applying a very dilute solution of citric acid in combination with gentle mechanical cleaning. Following the citric acid treatment, the artifacts were placed in a boiling deionized water rinse to insure the removal of all traces of the acid. Placing cupreous materials in boiling water does cause it to tarnish, but this is quickly removed with a fiberglass bristle brush. Once clean of tarnish, the artifact was coated with a sealant called Incralac that contains a dilute solution of benzotriazole (BTA). BTA creates a protective coating on the surface of the metal that retards future corrosion, while the Incralac seals the artifact from the environment.

4. COMPOSITE ARTIFACTS

Composite artifacts are those which are made of more than one type of material. Ideally, the artifact can be disassembled, and the constituent pieces treated separately, however, this is often not possible. The composite artifacts recovered during the VBRP have all been composed of iron and wood. In these cases the artifacts is cleaned of



corrosion mechanically with dental picks and toothbrushes. It is then placed in several baths of isopropyl alcohol and water, each with a higher percentage or alcohol than the previous, until it was in 100% alcohol. The alcohol dehydrates the wood. Once all water has been removed, chunks of pine rosin were dissolved into the bath. The alcohol carries the dissolved rosin into the wood cells, filling the voids with rosin. When the alcohol evaporates, the rosin remains in the wood and the artifact maintains its original shape. In the case of the composite artifacts, the alcohol bath removes the water from the iron portion of the artifact, and the rosin effectively isolates the metal from the moisture and oxygen in the atmosphere. This process produces a strong, stable artifact with a natural appearance.

5. LEATHER

The leather flap of the cartridge box is one of the most unique and potentially informative artifacts recovered form the Valcour Island Battlefield; its proper conservation was vital. This artifact underwent a treatment technique developed by researchers at Texas A&M University's Conservation Research Laboratory (CRL). This process involves impregnating the leather with silicone oil then exposing it to a chemical which causes chemical bonds to form across the long polymer chains of the oil. This cross-linking locks the polymer chains in place and stabilizes the structure of the leather on a cellular level. The silicone oil treatment produces incredible stable, strong artifacts that will remain intact for many years.



APPENDIX 11: JONAS HOLDEN PENSION RECORDS

The following documents were transcribed by Marilyn Day and Daniel P. Lacroix and made available by the Westford Historical Society, Westford, Massachusetts.