


# A STUDY OF UNITED STATES ARMY FAMILY HOUSING STANDARDIZED PLANS (PX-0001-5-0835)

VOLUME 2



Bethanie C. Grashof Center for Architectural Conservation College of Architecture Georgia Institute of Technology Atlanta, Georgia

May 1986



### **DISCLAIMER NOTICE**

THIS DOCUMENT IS BEST QUALITY PRACTICABLE. THE COPY FURNISHED TO DTIC CONTAINED A SIGNIFICANT NUMBER OF PAGES WHICH DO NOT REPRODUCE LEGIBLY.

# A STUDY OF UNITED STATES ARMY FAMILY HOUSING STANDARDIZED PLANS (PX-0001-5-0835)

VOLUME 2

	_
Accession For	
NTIS GRA&I	
DTIC TAB	
Unannounced	
Justification	
	_
Ву	
Distribution/	
Availability Codes	
Avail and/or Special	
A-125	



Bethanie C. Grashof
Center for Architectural Conservation
College of Architecture
Georgia Institute of Technology
Atlanta, Georgia

May 1986

USARMYU SARMYU S



USARMYU SARMYU SARMYU SARMYU SARMY USARMYU SARMYU SARMYU SARMYU SARMY

#### STANDARDIZED PLANS - 1866 TO 1890

\*

This volume contains the standardized plans for family housing that have been identified from the first period of standardization. Plan numbers that begin with OQ-. NCO-, or HSQ- have been assigned by the author. \*Plan Type\*\*lists the type of quarters (officer's quarters- double set, non-commissioned officer's quarters- triple set, etc.) and its size. "Basic Unit" relates the plan number to the Plan Analysis in Volume I. "Known Locations" lists those Army posts where the plan was known or planned to have been built but it is by no means a complete listing of the locations where a particular design was built.

\*\*\*\*\*\*\*\*\*\*\*

PLAN TYPE: Officers' Quarters. double set

2 stories + basement + attic

DATE: 1857

BASIC UNIT: F

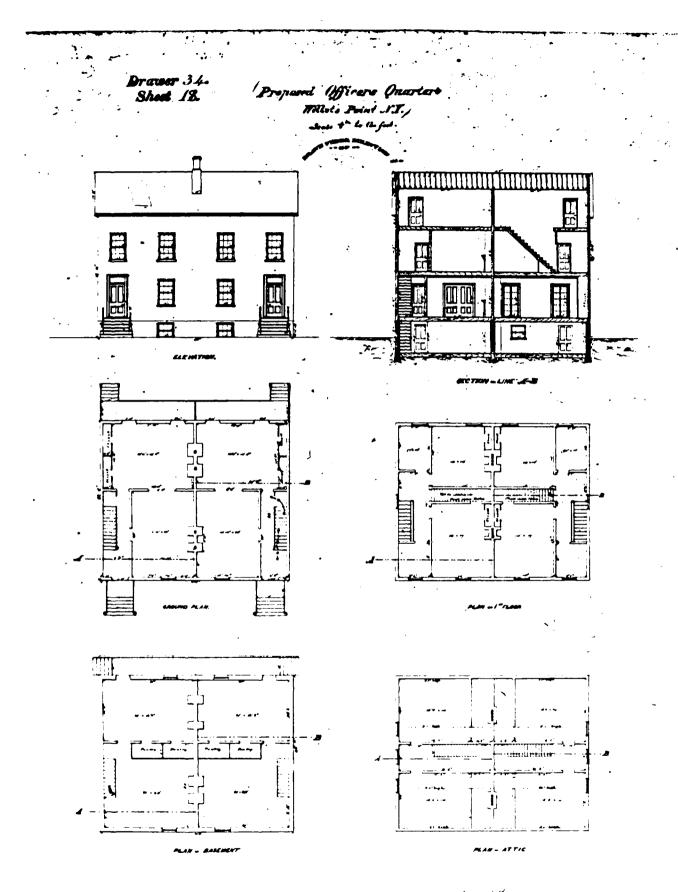
KNOWN LOCATIONS: Willet's Point. New York Harbor

Governors Island, New York Harbor

COMMENTS: This may be the first standardized design. It was first built at Governors Island in 1857 and later, in 1866, at Willet's Point (Ft. Totten). Plans exist at the National Archives of the building at Governors Island and though the drawings do not match this one, they are of the same design. A previous study for Governors Island (Historic Structures Inventory, Governors Island, New York, 1983, Historic American Buildings Survey, unpublished), allowed access to the building there; it matches the plans for the building at Willet's Point. The drawing from Willet's Point is marked with the Engineer

DRAWING SOURCE: NARS- Cartographic & Architectural Branc RG 77 - Fortifications File Drawer 34, Sheet 18

Department stamp.



3.45

PLAN No: 0Q-2

PLAN TYPE: Officer's Quarters- Major, single set

1 story + loft

DATE: 1866

BASIC UNIT: A

KNOWN LOCATIONS: Ft. Porter, New York, 1866

Ft. McHenry, Maryland, 1867

COMMENTS: This plan is part of a series, issued by the Quartermaster General's Office, which included

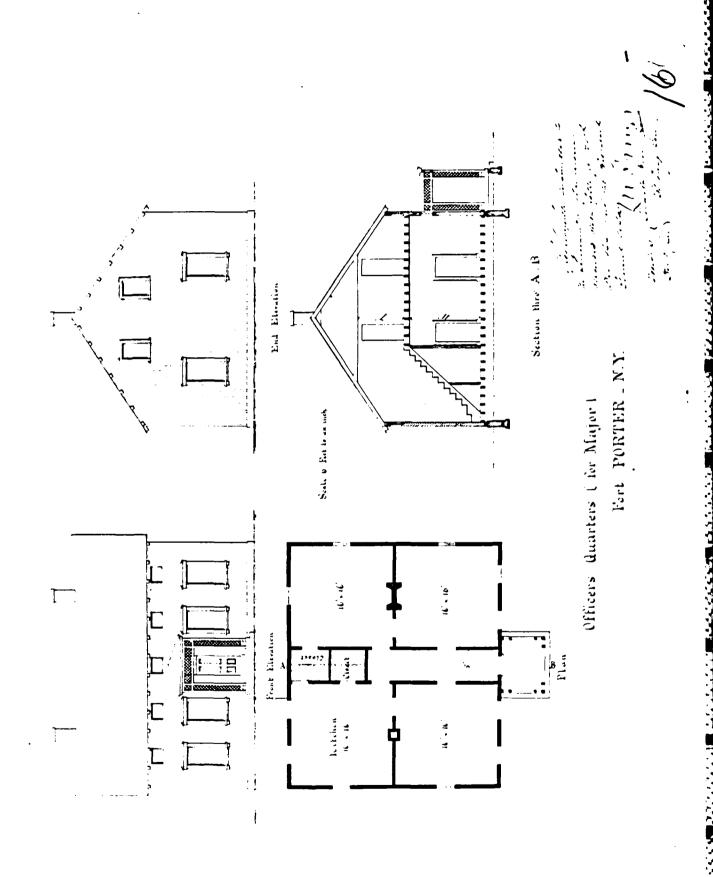
designs for officers quarters and non-commissioned officers quarters, a school house, bakery, jail, workshop, chapel, and barracks. OQ-2, OQ-3, OQ-4, and NCO-1 are part of this series. The earliest date found for this series in 1866. The records from Ft. Schuyler, NY; Ft. Sewall, MA;

Ft. Shipp, MS; Ft. Union, NM; Ft. Wadsworth, Dakota Terr; and Ft. Wayne, MI all contained

drawings from this series though not of the quarters.

DRAWING SOURCE: NARS- Cartographic & Architectural Branch RG 77 - Misc Fortifications File

Ft. Porter, New York, #16



PLAN TYPE: Officers' Quarters - Lieutenants. double set

1 story + loft

DATE: 1866

BASIC UNIT: Loosely based on A

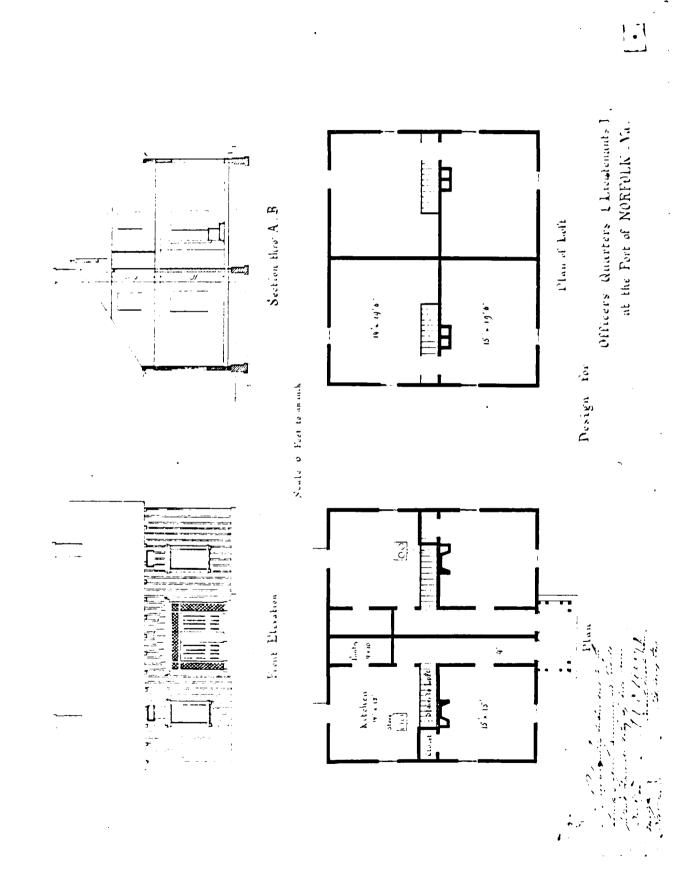
KNOWN LOCATIONS: Ft. Porter. New York, 1866

Ft. Washington. Maryland. n.d.

Norfolk, Virginia, 1866

COMMENTS: This plan is part of a series. issued by the Quartermaster General's Office. which included designs for officers quarters and non-commissioned officers quarters. a school house, bakeryjail. workshop. chapel. and barracks. OQ-2. OQ-3. OQ-4, and NCO-1 are part of this series. The earliest date found for this series in 1866. The records from Ft. Schuyler. NY; Ft. Sewall, MA; Ft. Shipp. MS; Ft. Union. NM; Ft. Wadsworth, Dakota Terr; and Ft. Wayne. MI all contained drawings from this series though not of the quarters.

DRAWING SOURCE: NARS- Cartographic & Architectural Branch RG 92, Map 114, #2



•

•

•

PLAN TYPE: Officers' Quarters, double set

1 story + loft

DATE: 1866

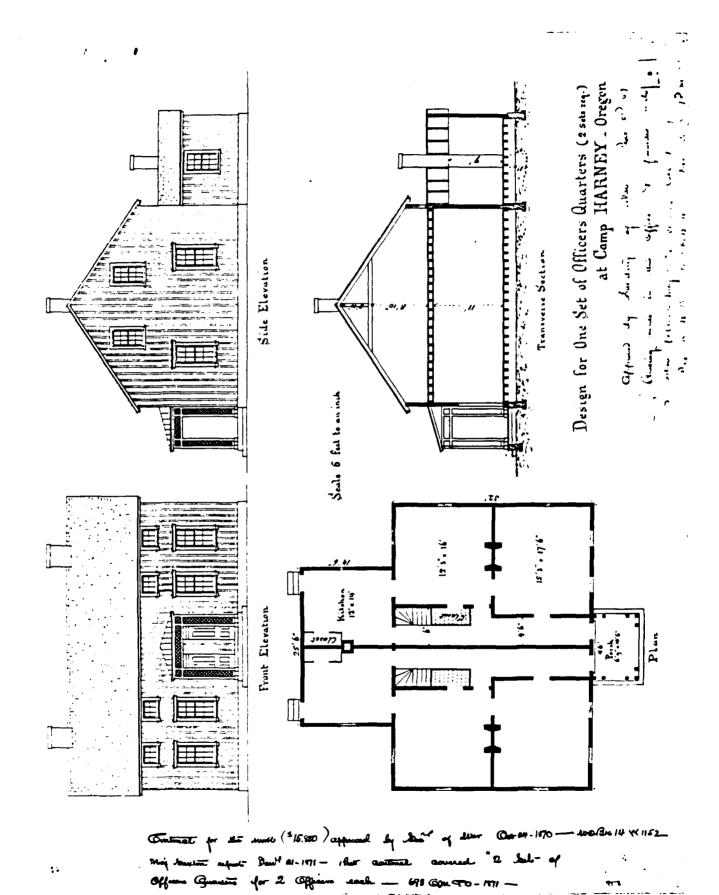
BASIC UNIT: D

KNOWN LOCATIONS: Ft. Porter, New York, 1866

Norfolk, Virginia, 1866 Ft. McHenry, Maryland, 1867 Camp Harney, Oregon, 1869-70

COMMENTS: This plan is part of a series, issued by the Quartermaster General's Office, which included designs for officers quarters and non-commissioned officers quarters, a school house, bakery, jail, workshop, chapel, and barracks. OQ-2, OQ-3, OQ-4, and NCO-1 are part of this series. The earliest date found for this series in 1866. The records from Ft. Schuyler, NY; Ft. Sewall, MA; Ft. Shipp, MS; Ft. Union, NM; Ft. Wadsworth, Dakota Terr; and Ft. Wayne, MI all contained drawings from this series though not of the quarters.

DRAWING SOURCE: NARS- Cartographic & Architectural Branch RG 77 - Misc Fortifications File Camp Harney, Oregon, #3



0Q-6

PLAN TYPE: #5- Quarters for Captain or married Subaltern

3 rooms + garret

#6- Quarters for Major or Lt. Colonel

4 rooms + garret

DATE: Unknown, possibly 1866

BASIC UNIT: A (OQ-6)

KNOWN LOCATIONS: Unknown

COMMENTS: Drawing titled "Designs for Officers Quarters, as a Standard for use in the Great Plains and

Mountains". The date, 1866 is inconclusive. An

1867 magazine article from the Army and Navy

Journal address the condition of barracks and quarters and in several paragraphs references the 1866 Annual Report of the Secretary of War and mentions the Plains and measures that were recently taken to provide suitable housing for the troops on the Plains. This emphasis on the Plains leads the author to conjecture that these

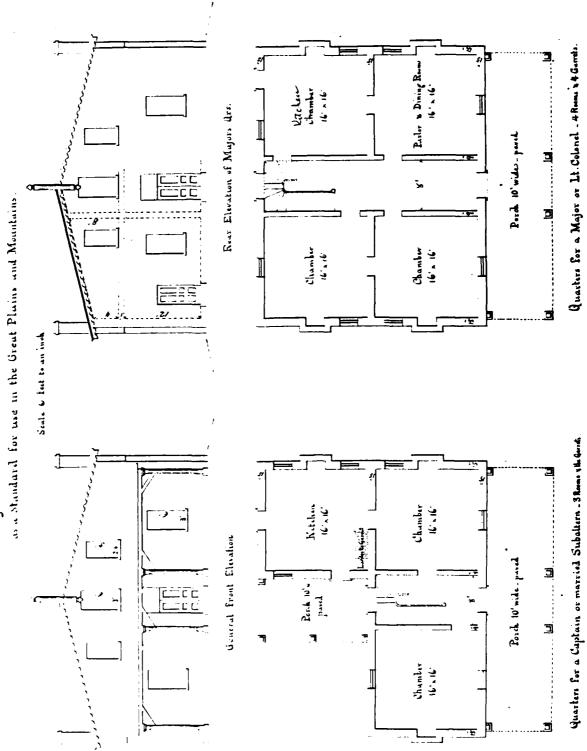
designs plus 00-7 are those measures.

DRAWING SOURCE: NARS- Cartographic & Architectural Branch

RG 92 - Post and Reservation File

Map 135-B, #10

Design for Officers Quarters.



PLAN TYPE: Quarters for a Colonel or Brig. General

5 rooms + garret

DATE: Unknown, possibly 1866

BASIC UNIT: A

KNOWN LOCATIONS: Unknown

COMMENTS: Drawing titled "Designs for Officers Quarters, as a Standard for use in the Great Plains and

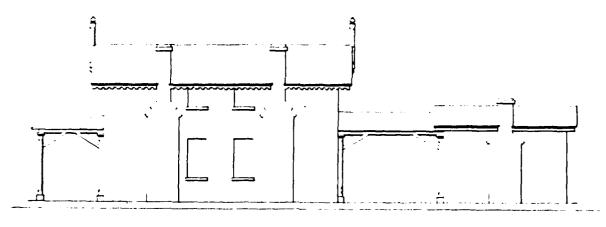
Mountains". The date, 1866 is inconclusive. An 1867 magazine article from the Army and Navy Journal address the condition of barracks and quarters and in several paragraphs references the 1866 Annual Report of the Secretary of War and mentions the Plains and measures that were recently taken to provide suitable housing for the troops on the Plains. This emphasis on the Plains leads the author to conjecture that these designs plus OQ-7 are those measures.

DRAWING SOURCE: NARS- Cartographic & Architectural Branch

RG 92 - Post and Reservation File

Map 135-B. #9

ting and the second sec

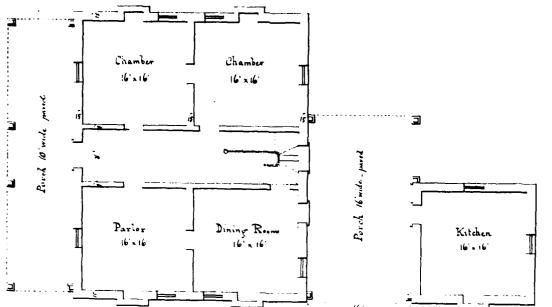


Flank Elevation

#### Design for Officers Quarters.

Scale 6 feet to an inch

as a Standard for use in the great Plains and Mountains.



Quarters for a Colonel or Brig. General \_ 5 Rooms and 4 Garrets.

Designation of the season of the second

PLAN No: OQ-8

0Q-9 0Q-10

PLAN TYPE: #8- Lieutenant's Quarters, single set

#9- Captain's Quarters, single set #10- Major's Quarters, single set

1 story

DATE: 1870

BASIC UNIT: B

KNOWN LOCATIONS: Ft. Bliss, Texas, 1871

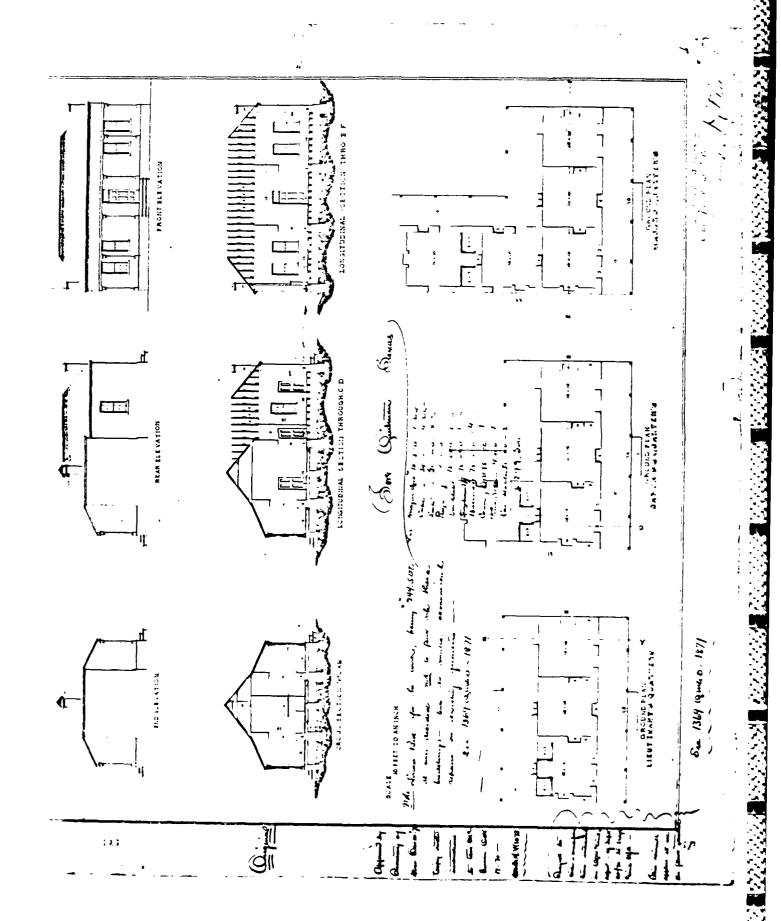
Ft. McIntosh, Texas, n.d. Ft. Quitman, Texas, 1870

COMMENTS:

DRAWING SOURCE: NARS- Cartographic & Architectural Branch

RG 77 - Misc Fortifications File

Fort Quitman, Texas #1



Commanding Officer's Quarters PLAN TYPE:

1 story + attic

DATE: ca. 1869

BASIC UNIT: C

Ft. Wingate, New Mexico, 1869 KNOWN LOCATIONS:

Ft. Bayard, New Mexico, 1870 Ft. Bliss, Texas, 1878

A window was apparently added to the gable ends COMMENTS:

to light the garret or attic space at Ft. Wingate. Ft. Bayard had the same plan but with

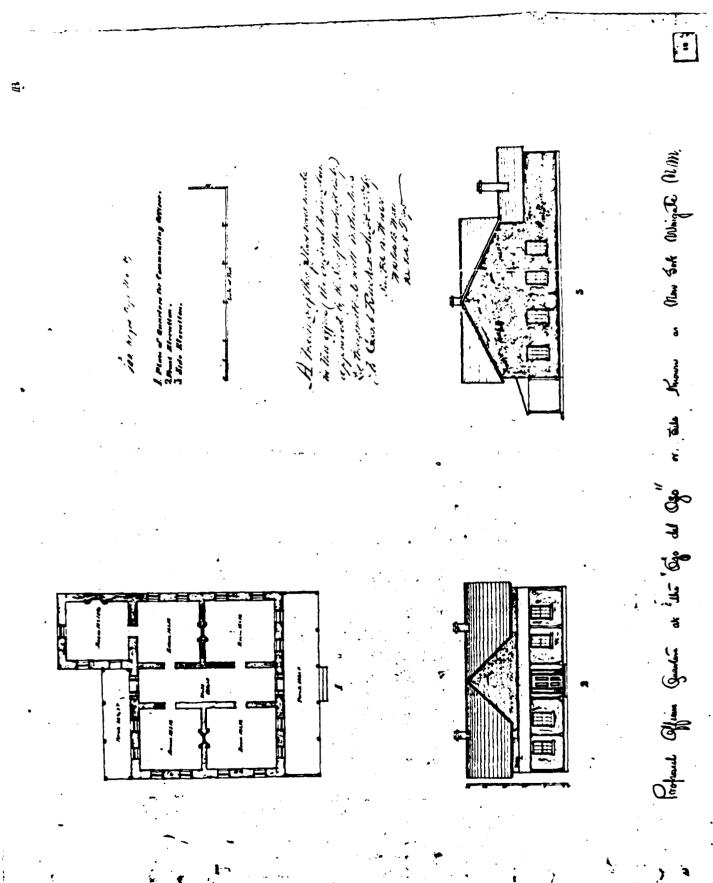
different elevations, see photo with 0Q-22,

OQ-23.

DRAWING SOURCE: NARS- Cartographic & Architectural Branch

RG 77 - Misc Fortifications File

Ft. Wingate, NM, #13



454 € KSSKSKSKA ENDSKSKOM ENSKSKAME AND KALLE KSSKSKAM ENKKKA

PLAN No: 0Q-12

Commanding Officer's Quarters PLAN TYPE:

1 story + attic

DATE: 1872

BASIC UNIT:

Ft. Bidwell, California, 1878 Ft. Cameron, Utah, 1878 KNOWN LOCATIONS:

Ft. Clark, Texas, 1873, variation Governors Island, New York, 1879, used for

Field Officers

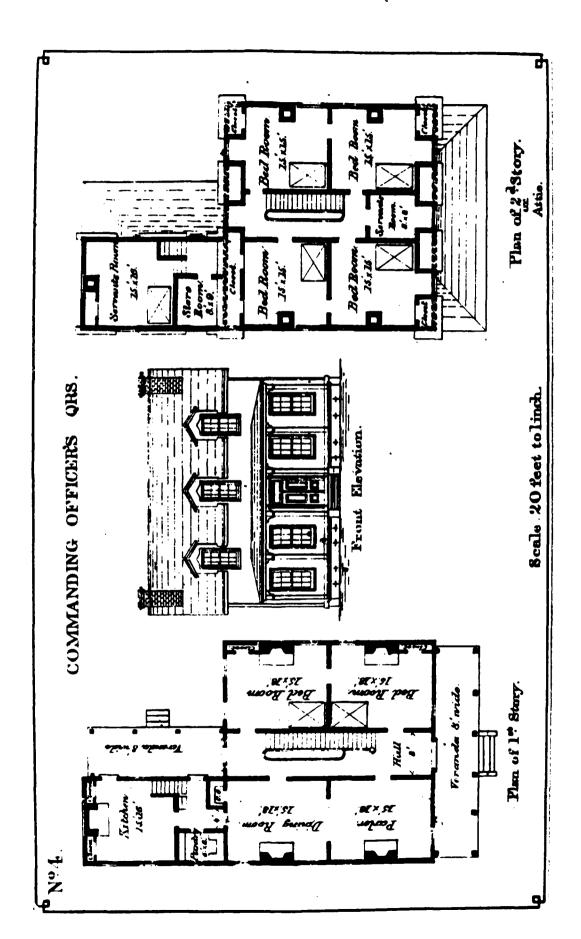
Ft. Douglas, Utah, 1875 Ft. Halleck, Nevada, 1875 Ft. Missoula, Montana, 1878 Ft. Myer, Virginia, 1875 Ft. Niobrara, Nebraska, 1875 Ft. Yellowstone, Wyoming, 1878

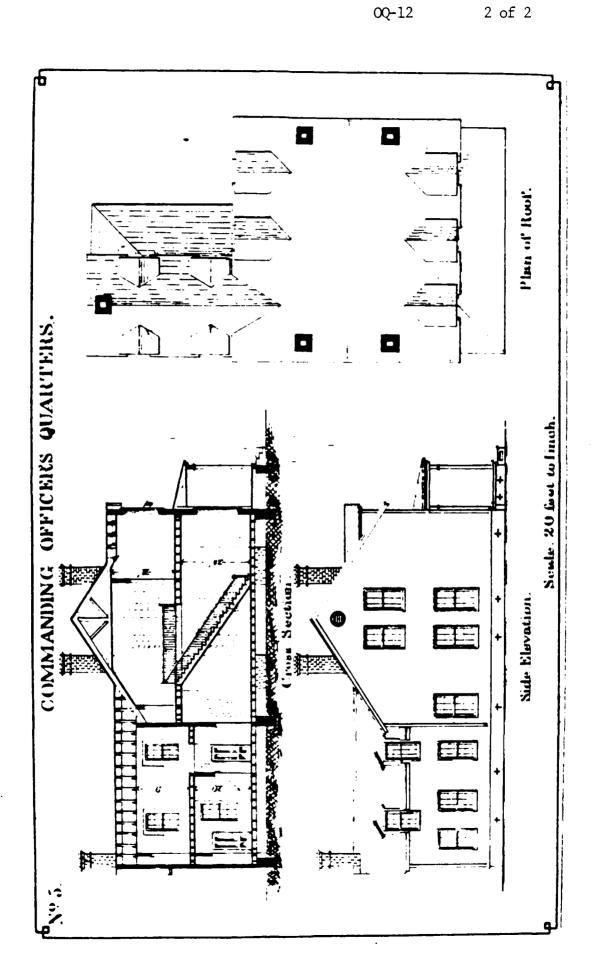
Quartermaster General Montgomery C. Meigs issued COMMENTS: this plan on September 14, 1872, as recommended to the Secretary of War by the Board of Revisions of the Army Regulations.

DRAWING SOURCE: NARS- Military History Branch

RG 92 - Consolidated Correspondence Files,

1794-1915. Ft. Leavenworth, Kansas





•

PLAN No: OQ-13, Official No. D.96

PLAN TYPE: Field Officer's Quarters, Single set

2 stories

DATE: 1872

BASIC UNIT: C

KNOWN LOCATIONS: Ft. Beaver, Utah, 1872 (Division of the Missouri), as a Commanding Officer's

Qtrs.

Ft. Abraham Lincoln, Dakota Terr, 1873 Ft. Yellowstone, n.d., as Commanding

Officer's Qtrs.

Ft. Meade, Dakota Terr, 1878 Bear Butte, Dakota Terr, 1878

Ft. Maginnis, Montana terr, prior to 1881 Ft. Bennet, Dakota Terr, prior to 1881

Ft. Keogh, Montana Terr, 1881

COMMENTS: Issued by the Department of the Dakota.

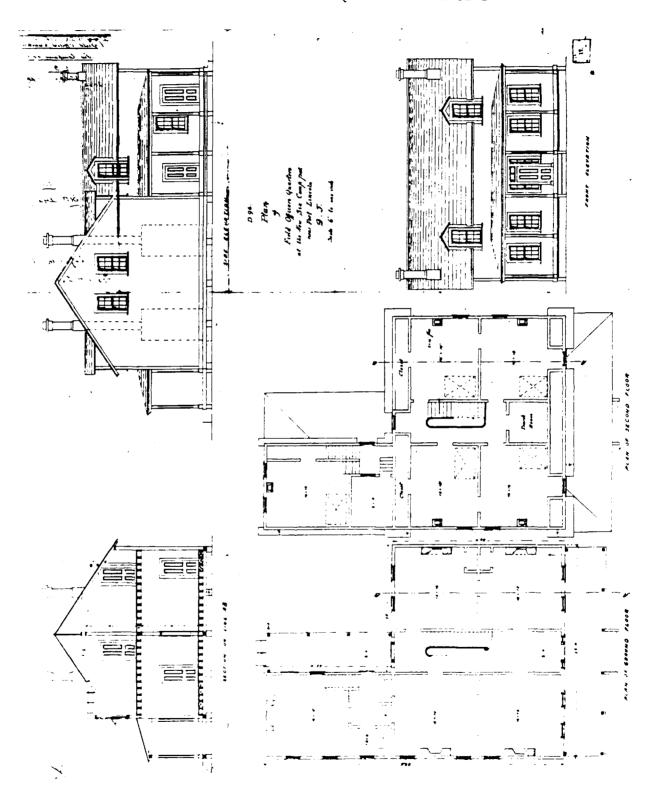
Meigs' plan for Commanding Officer's Quarters but

with a different elevation.

DRAWING SOURCE: NARS- Cartographic & Architectural Branch

RG 77 - Misc Fortifications File

Ft. Abraham Lincoln, DT #17



PLAN TYPE: Field Officer's Quarters, single set

2 stories + cellar

DATE: 1878

BASIC UNIT: C

KNOWN LOCATIONS: Ft. Assinaboine, Montana Terr, 1878

COMMENTS: Issued by the Department of the Dakota.

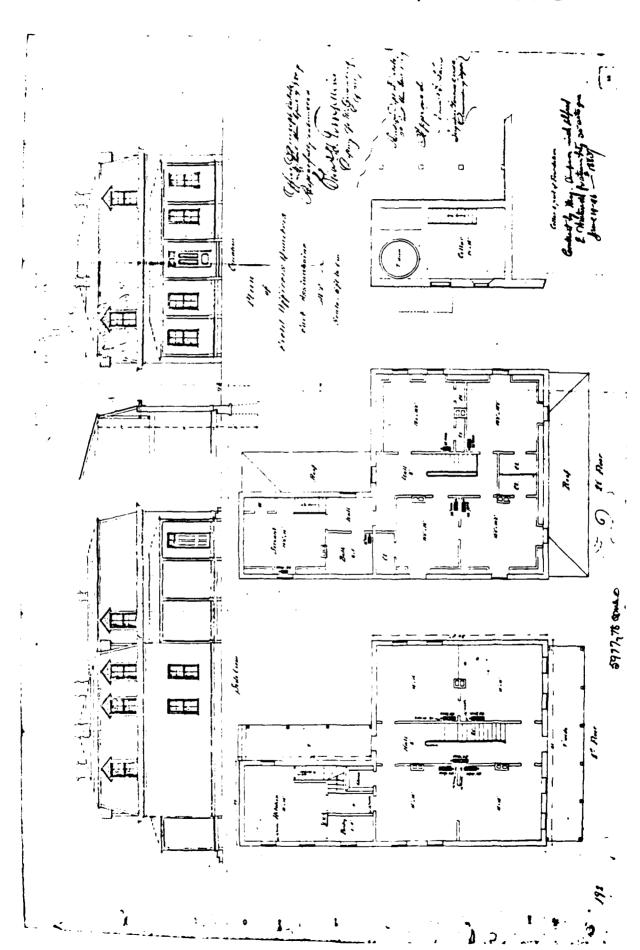
Based on Meigs' plan for Commanding Officers

Quarters.

DRAWING SOURCE: NARS- Cartographic & Architectural Branch

RG 77 - Misc Fortifications File

Ft. Assinaboine, MT, #13



PLAN TYPE: Commanding Officer's Quarters, single set

2 stories + cellar

DATE: 1879

BASIC UNIT: C

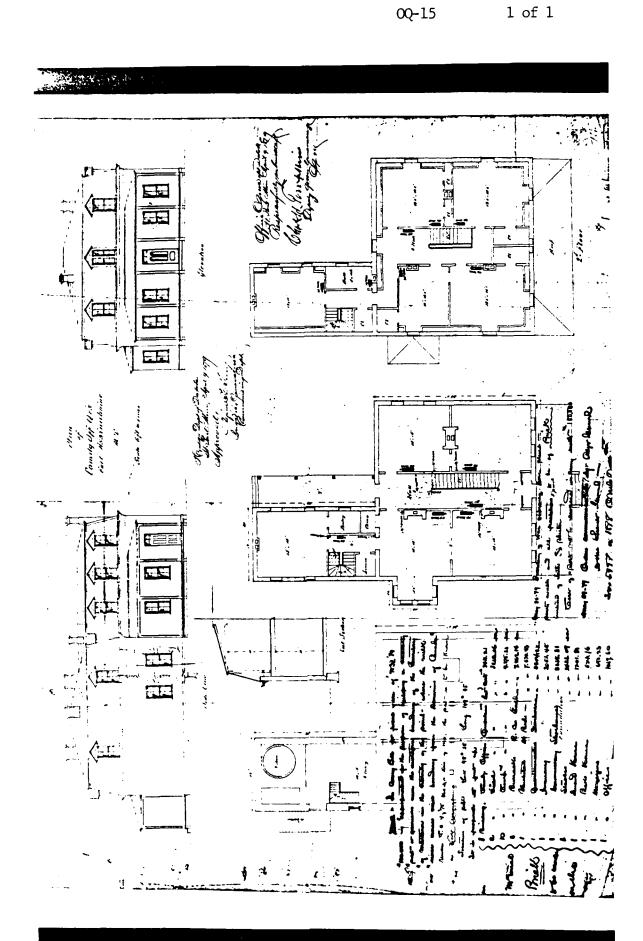
KNOWN LOCATIONS: Ft. Assinaboine, MT, 1879

COMMENTS: Issued by the Department of the Dakota

Based on Meigs' plan for Commanding Officer's

Quarters.

postanar bossvan kresosski



PLAN TYPE: Commanding Officer's Quarters, single set

2 stories

DATE: 1878

BASIC UNIT: C

KNOWN LOCATIONS: Ft. Bennett, Dakota Terr, ca. 1878

Ft. Maginnis, Montana Terr, ca. 1878

Ft. Hale, Dakota Terr, 1879

Bear Butte, Dakota Terr, 1878 Ft. Thornburg, Utah, 1882, with 3 front

dormers

COMMENTS: Issued by the Department of the Dakota

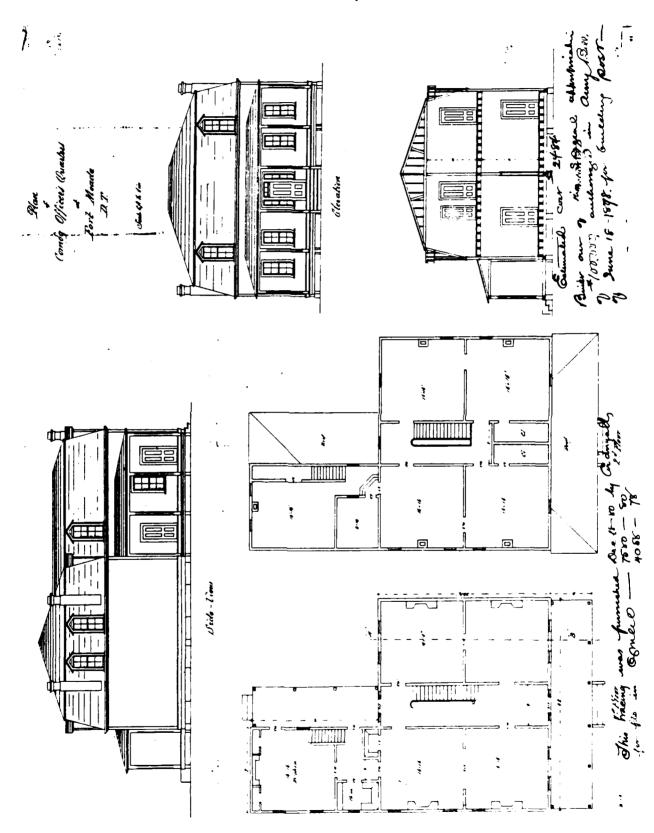
Based on Meigs' plan for Commanding Officer's

Quarters. Variation on OQ-14, OQ-15.

DRAWING SOURCE: NARS- Cartographic & Architectural Branch

RG 77 - Misc Fortifications File

Ft. Meade, DT #21



PLAN TYPE: Field Officer's Quarters, single set

2 stories + cellar

DATE: 1879

BASIC UNIT: C

KNOWN LOCATIONS: Ft. Assinaboine, Montana Terr, 1879

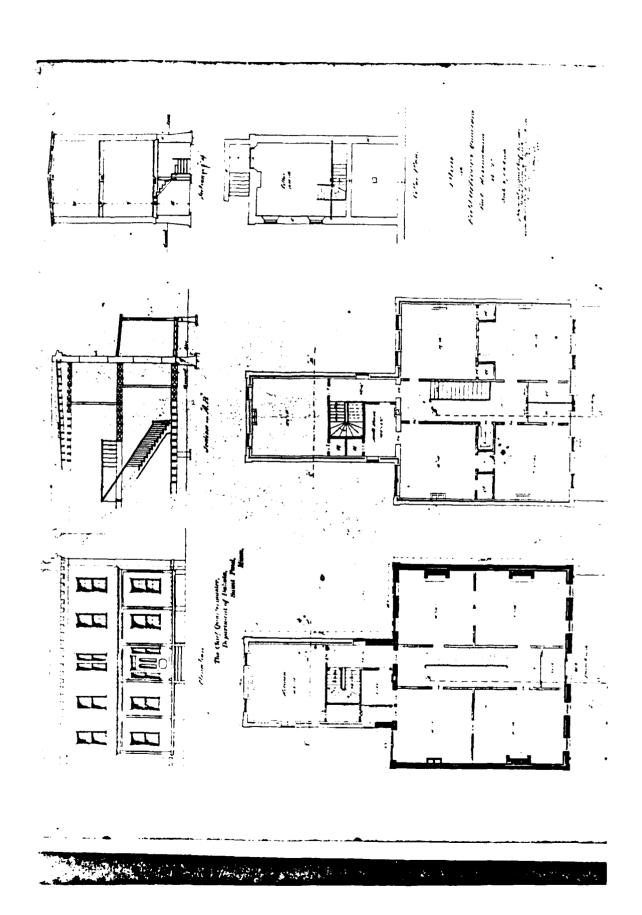
COMMENTS: Issued by the Department of the Dakota.

Based on Meigs' plan for Commanding Officer's Quarters. Plan also used at Ft. Assinaboine for

a 6 family building.

DRAWING SOURCE: NARS- Cartographic & Architectural Branch

RG 393 - Posts, #14



PLAN TYPE: Field Officer's Quarters, single set

2 stories + attic

DATE: 1889

BASIC UNIT: C


KNOWN LOCATIONS: Ft. Niobrara, Nebraska, 1889


COMMENTS: Issued by the Department of the Platte.

DRAWING SOURCE: NARS- Cartographic & Architectural Branch


RG 77 - Misc Fortifications File


Ft. Niobrara, Neb, 4 sheets, #'s 24 (4), 24 (5), 24 (1), 24 (3).





Sakat dassabat assasan karakat beresar tarakan karakat dassasa besasar besasar parazan karakat





PLAN TYPE: Officer's Quarters- Cottage Style, single set

1 story

DATE: 1878

BASIC UNIT: C

KNOWN LOCATIONS: Ft. Bidwell, California

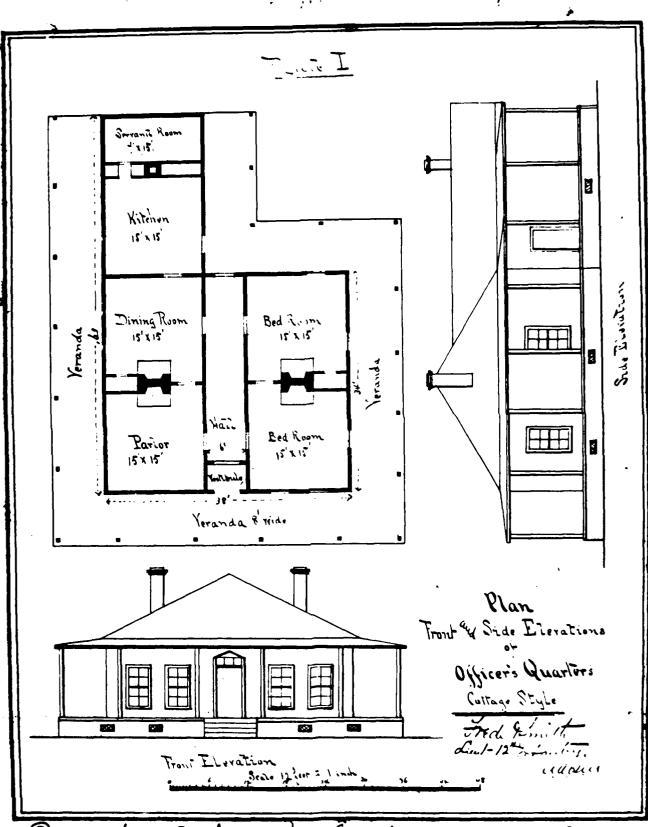
COMMENTS: Issued by the Department of California.

DRAWING SOURCE: NARS- Cartographic & Architectural Branch

RG 77 - Misc Fortifications File

Ft. Bidwell, CA #11

1 of 1



Oue, the four parlo ash by See y trans ane 30-78 2159 4 78

PLAN TYPE: (Field) Officers Quarters, single set

2 stories

DATE: 1878

BASIC UNIT: C

KNOWN LOCATIONS: Governors Island, New York, 1878

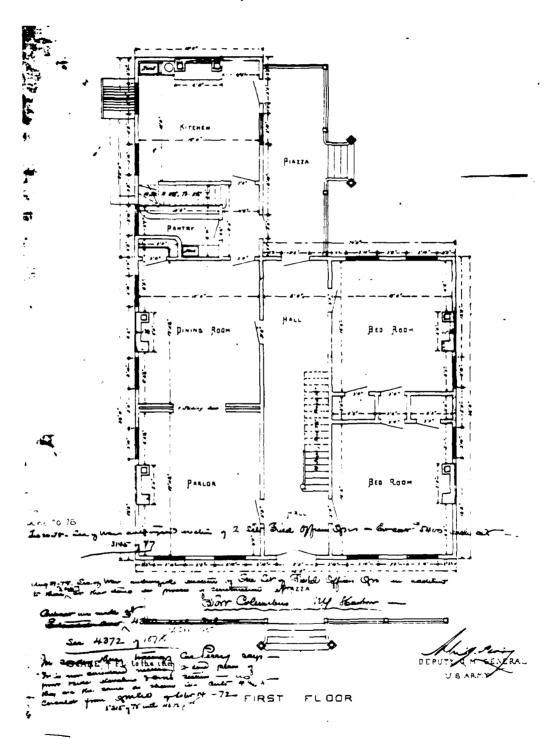
COMMENTS: Issued by the Department of East.

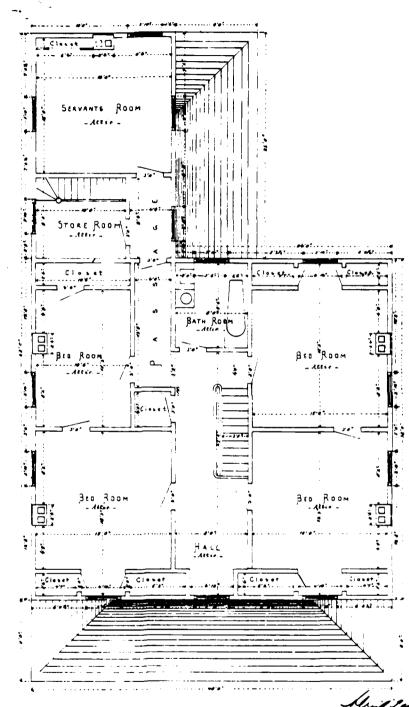
Drawings cite Meigs 1872 plans.

DRAWING SOURCE: NARS- Cartographic & Architectural Branch

RG 77 - Misc Fortifications File

Ft. Columbus, NY





SCALE + Ft to the indy

Tiest floor tracing allasted here to

of First Officer Grant Control Columber 5

Jepuny q m general

J S ARMY

PLAN TYPE: Officer's Quarters, single set

2 stories + attic

DATE: ca. 1884

BASIC UNIT: Variation on Basic Unit C

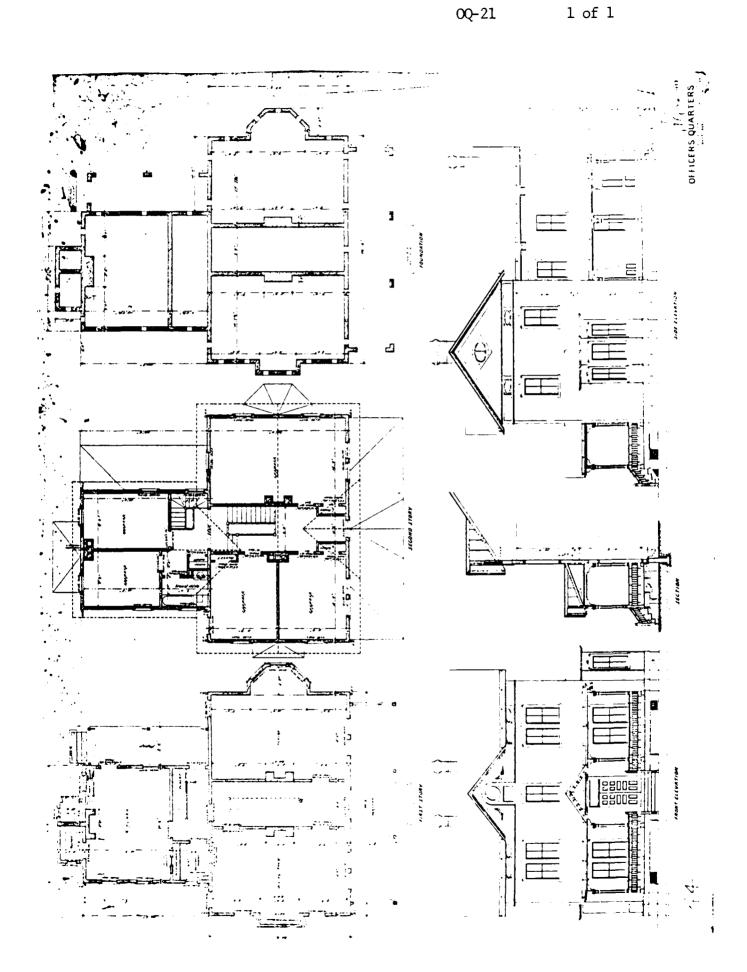
Ft. Monroe, Virginia, 1884 KNOWN LOCATIONS:

Newport, Kentucky, 1888

COMMENTS:

DRAWING SOURCE: NARS- Cartographic & Architectural Branch RG 77 - Misc Fortifications File

Ft. Newport, KY #41



0Q-23

PLAN TYPE: #22- Captains' Quarters, double set

#23- Lieutenants' Quarters, double set

DATE: ca. 1869

BASIC UNIT: D

KNOWN LOCATIONS: Ft. Wingate, New Mexico, 1869

Ft. Boscum, New Mexico, 1870 (Capt. Qtrs)

Ft. Bayard, New Mexico, 1870

Ft. Bliss, Texas, 1878

Ft. Thomas, Arizona Terr, 1880, 0Q-22

without the front gable.

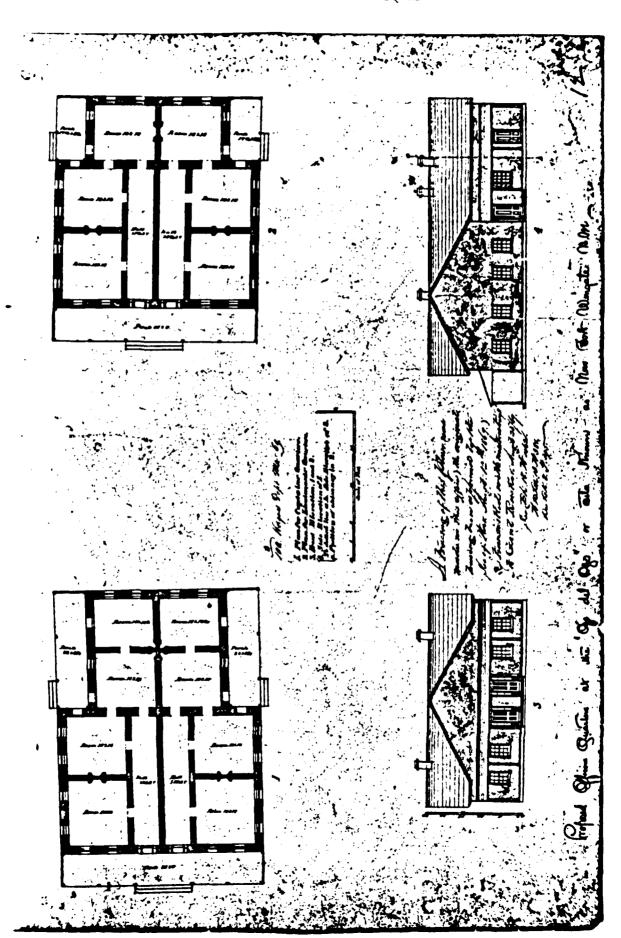
COMMENTS: Issued by the Department of the Missouri.

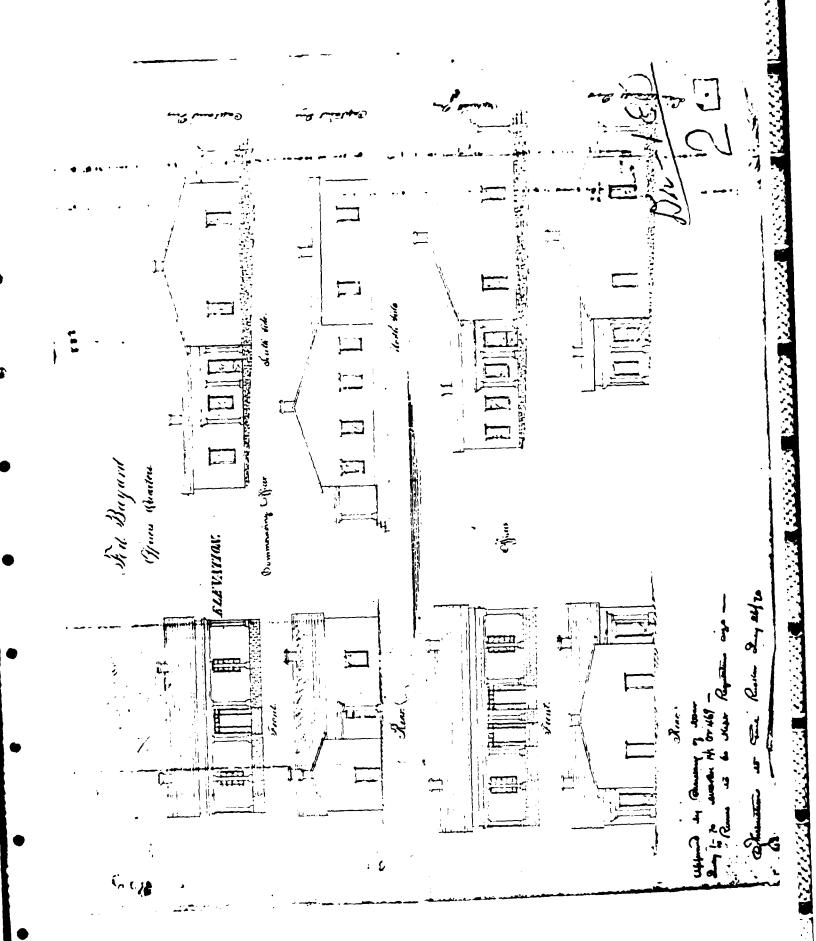
Drawing for Ft. Boscom had note indicating the design was approved with "the addition of a window in the gable to light the garret or attic

story". Ft. Bayard had the same plans but with different elevations shown here on page 2 of 2.

DRAWING SOURCE: NARS- Cartographic & Architectural Branch

RG 77 - Misc Fortifications File Page 1 of 2 - Ft. Wingate, NM #14 Page 2 of 2 - Ft. Bayard, NM #2





PLAN TYPE: Company Officers Quarters, double set

1 story + attic

DATE: 1872

BASIC UNIT: D

KNOWN LOCATIONS: Benicia Arsenal, 1873, variation Ft. Bidwell, California, 1878

Columbus Arsenal, Ohio, n.d.

Ft. Cameron, Utah, 1878
Ft. Clark, Texas, 1873, variation
Ft. Custer, 1891, (Field Officers)

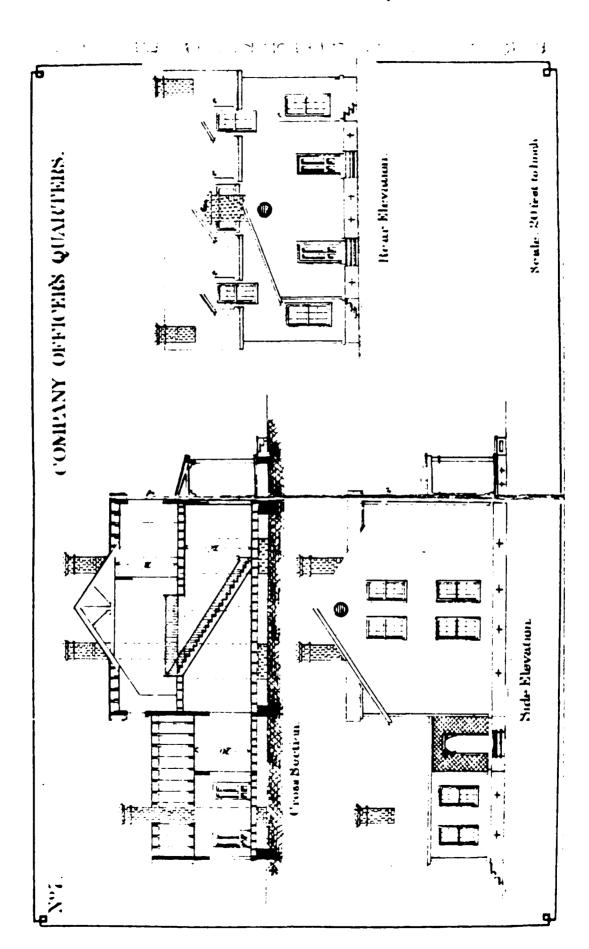
Ft. Douglas, Utah, 1875

Ft. Hartsuff, Nebraska, 1878 Camp McDermit, Nevada, 1875 Ft. Missoula, Montana, 1878 Newport, Kentucky, n.d. Ft. Selden, Utah, 1875

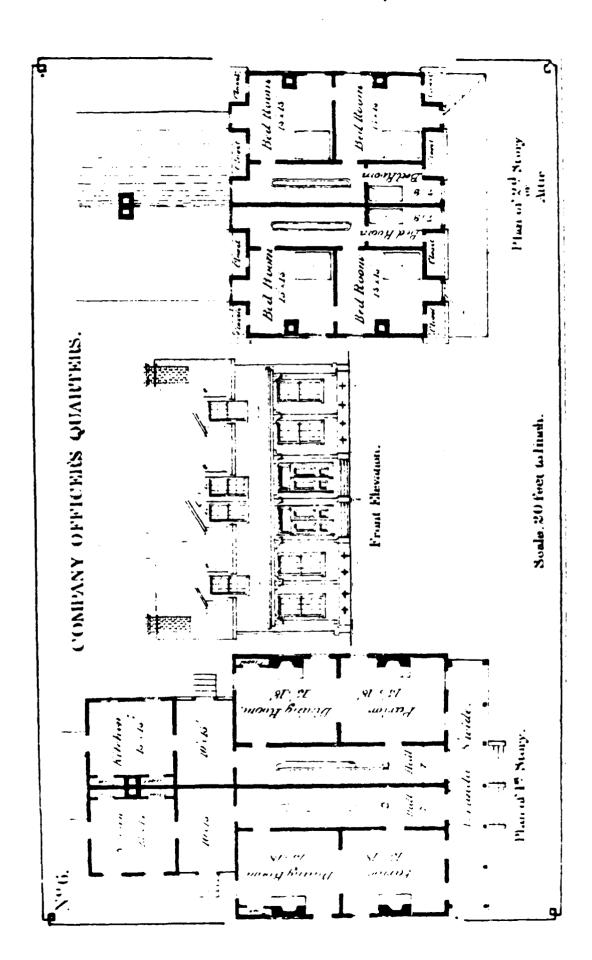
COMMENTS: Quartermaster General Montgomery C. Meigs issued this plan on September 14, 1872, as recommended to the Secretary of War by the Board on Revisions of the Army Regulations.

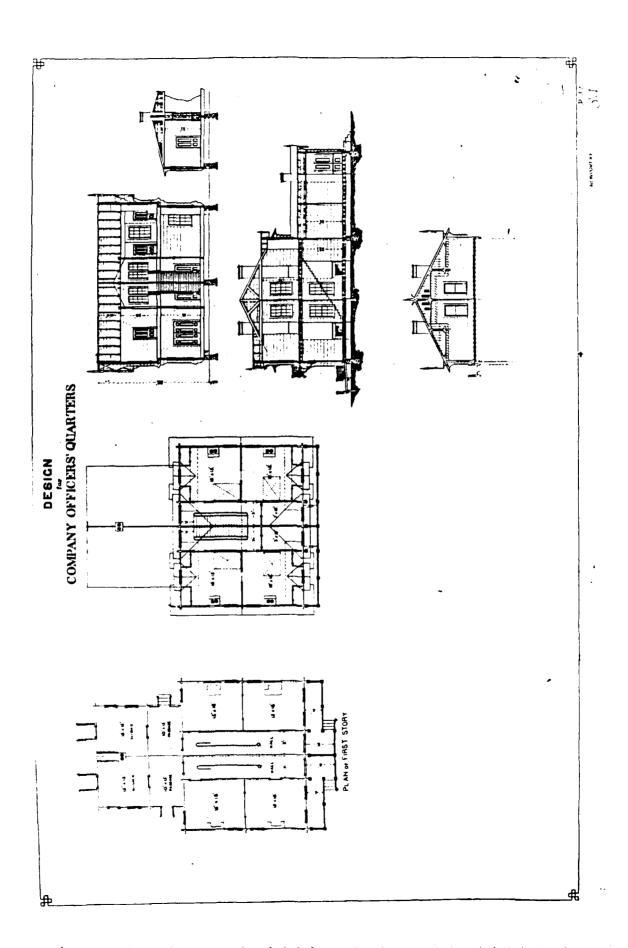
The design for Newport, Kentucky is constructed of thick planks laid on edge and pegged together. This same construction technique was used at Ft. Myer, Virginia for a version of OQ-12, for NCO-2 and NCO-3.

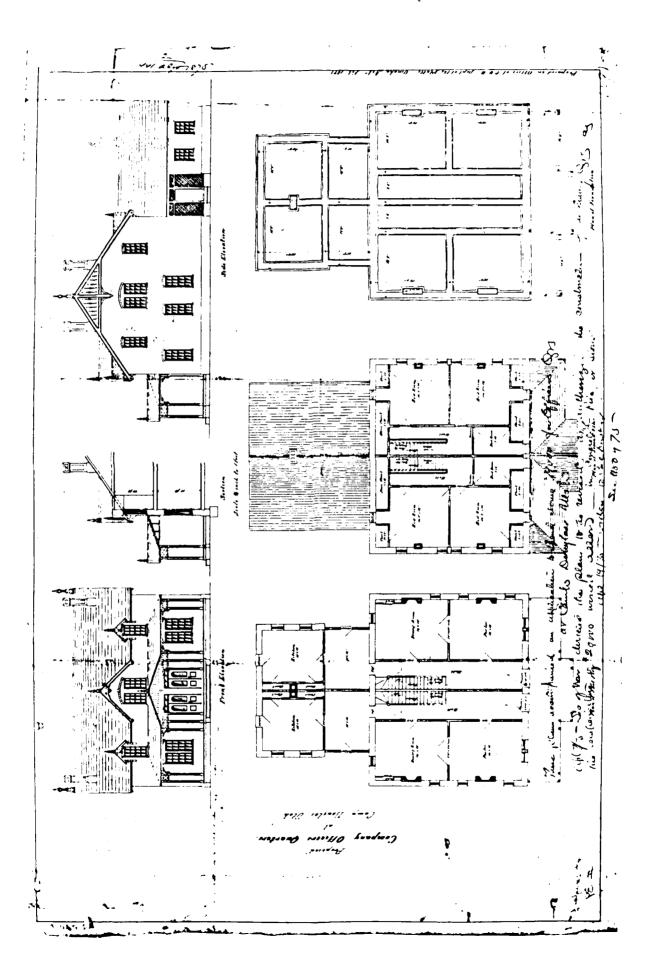
- DRAWING SOURCE: 1,2 of 4 NARS Military History Branch
  RG 92 Consolidated Correspondance File, 1794-1915, Ft.
  Leavenworth, Kansas
  - 3 of 4 NARS- Cartographic & Architectural Branch, RG 77 - Misc Fortifications File, Newport, KY #49
  - 4 of 4 NARS- Cartographic & Architectural Branch, RG 77 - Misc Fortifica tions File, Ft. Douglas, UT #39



0







PLAN No: OQ-25, Official Plan No. D.38

PLAN TYPE: Officers' Quarters, double set

2 story

DATE: 1871

BASIC UNIT: D

KNOWN LOCATIONS: Ft. Stevenson, Dakota Terr, 1871

Ft. Seward, Dakota Terr, 1872

COMMENTS: This plan is almost identical to OQ-26.

Ft. Seward has the 1 1/2 stories instead of the

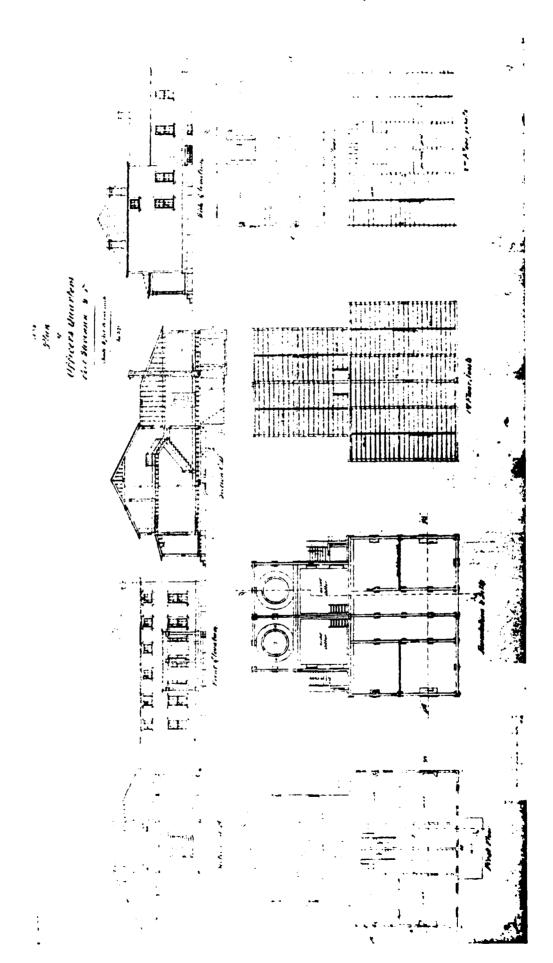
full 2 stories with a large center dormer.

DRAWING SOURCE: 1 of 2 - NARS- Cartographic & Architectural

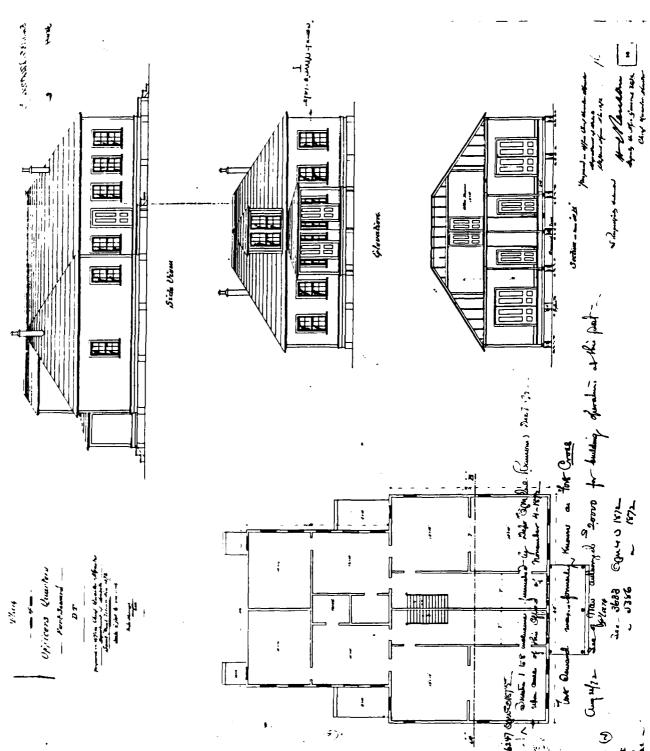
Branch, RG 77 - Misc Fortifica tions File, Ft. Stevenson, DT #9

2 of 2 - NARS- Cartographic & Architectural Branch, RG 77 - Misc Fortifica

Branch, RG 77 - Misc Fortifica tions File, Ft. Seward, DT #16



edel Personal Krasista Istoceca passoco Practica Particata Particata Particata Partica



PLAN No: OQ-26, Official No. D.60

PLAN TYPE: Officers' Quarters, double set

2 stories + cellar

DATE: 1875

BASIC UNIT: D

KNOWN LOCATIONS: Ft. Buford, Dakota Terr, 1875

Ft. Pimbina, Dakota Terr, ca. 1875

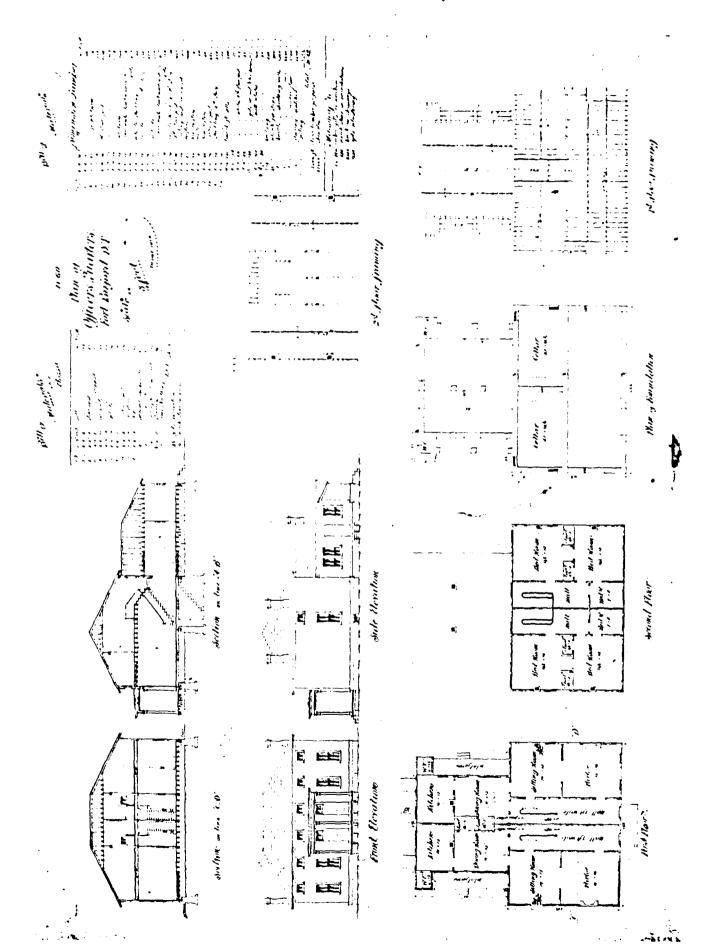
COMMENTS: Issued by the Department of the Dakota.

Based on Meigs plan for Company Officers Qtrs. Ft. Thornburgh, Utah Terr had a similar design with 2 center dormers and a dormer on each end. The rear wing had a gable roof. The rooms were

also larger.

DRAWING SOURCE: NARS- Cartographic & Architectural Branch

RG 393 - Posts, Ft. Pembina, DT #13



•

PLAN No: OQ-27, Official No. D.95

PLAN TYPE: Company Officers' Quarters, double set

1 story + attic

DATE: 1873

BASIC UNIT: D

KNOWN LOCATIONS: Ft. Abraham Lincoln, Dakota Terr, 1873

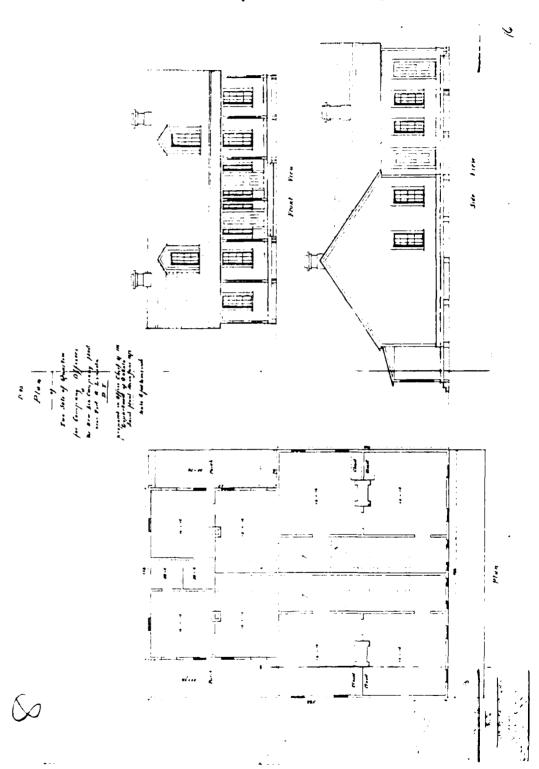
Ft. Yellowstone, Wyoming, 1876 Ft. Keogh, Montana Terr, 1876 Ft. Beaver, Utah, (Division of Missouri)

COMMENTS: Issued by the Department of the Dakota.

DRAWING SOURCE: NARS- Cartographic & Architectural Branch

RG 77 - Misc Fortifications File

Ft. Abraham Lincoln, DT #16



PLAN No: OQ-28, Official No. D.155

PLAN TYPE: Officers' Quarters, double set

2 stories

DATE: 1878

BASIC UNIT: D

KNOWN LOCATIONS: Ft. Meade, Dakota Terr, 1878

Ft. Bear Butte, Dakota Terr, 1878

Ft. Bennett, Dakota Terr Ft. Maginnis, Montana Terr

Ft. Assinaboine, Montana Terr, 1878

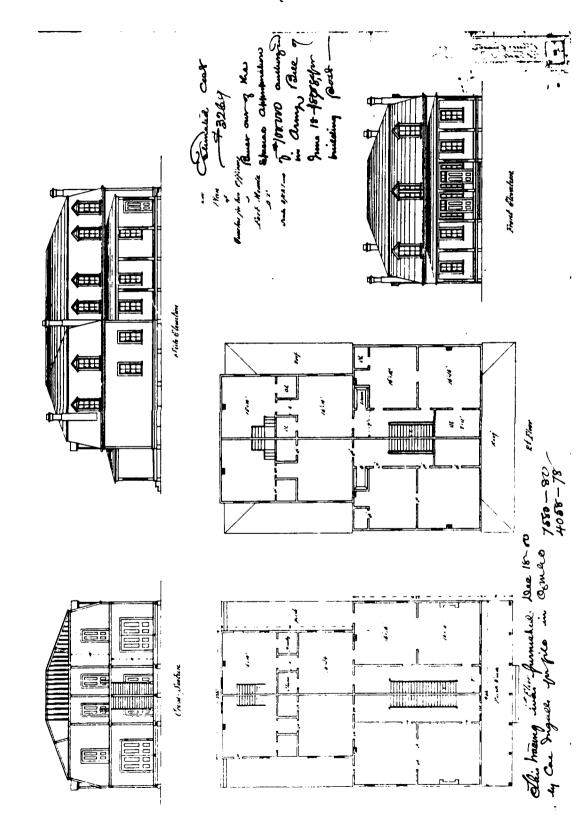
COMMENTS: Issued by the Department of the Dakota.

Based on Meigs' plans for Company Officers Qtrs.

DRAWING SOURCE: NARS- Cartographic & Architectural Branch

RG 77 - Misc Fortifications File

Ft. Meade, DT #23



PLAN TYPE: Company Officers' Quarters, double set

2 stories + cellar

DATE: 1879

BASIC UNIT: D

KNOWN LOCATIONS: Ft. Assinaboine, Montana Terr, 1879

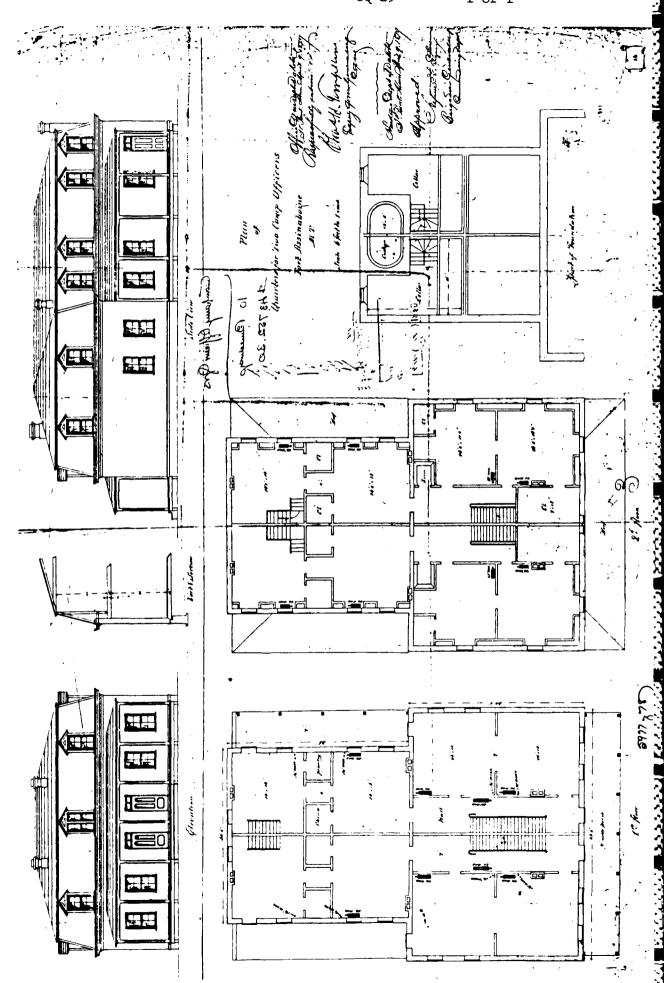
COMMENTS: Issued by the Department of the Dakota.

Variation on Meigs' plan for Company Officers

Qtrs.

DRAWING SOURCE: NARS- Cartographic & Architectural Branch

RG 77 - Misc Fortifications File Ft. Assinaboine, MT #12



PLAN No: OQ-30, Official No. D.3

PLAN TYPE: Officers' Quarters, double set

1 story

DATE: 1873

BASIC UNIT: Loosely related to Basic Unit D

KNOWN LOCATIONS: Ft. Abraham Lincoln, Dakota Terr, 1873

COMMENTS: Issued by the Department of the Dakota.

F. Sturnegk, OMGO, signed as draftsman.

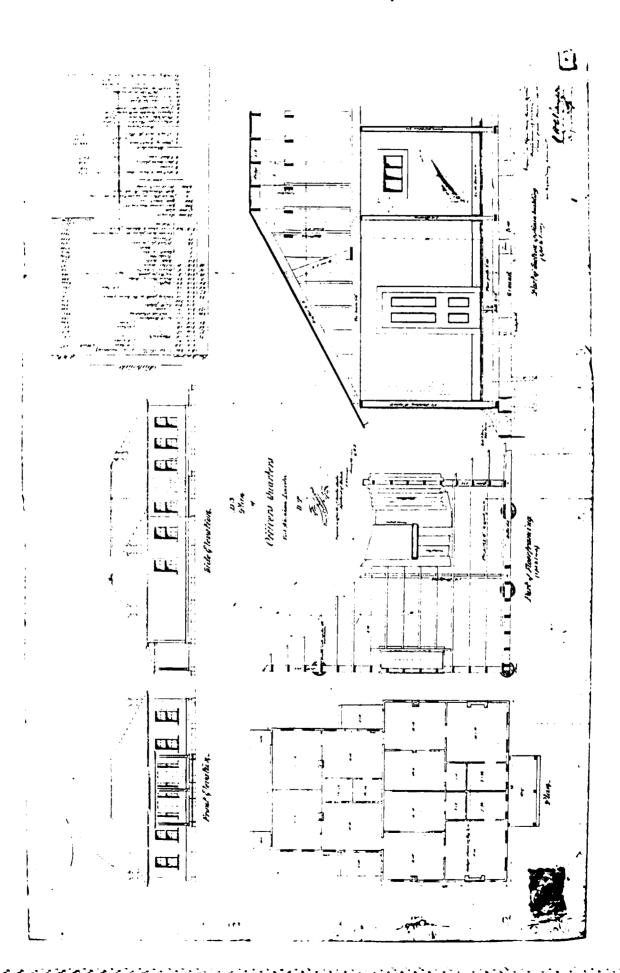
F. Sturnegk, QMGO, signed as draftsman.
Ft. Seward, Dakota Terr had a similar design.
The main block, however, was two stories so the 2 middle front rooms became a stair hall. (See RG 77 - Misc Fortifications File, Ft. Seward, DT

#16.)

DRAWING SOURCE: NARS- Cartographic & Architectural Branch

RG 77 - Misc Fortifications File

Ft. Abraham Lincoln, DT #1



PLAN No: OQ-31, Official Plan No. 8

PLAN TYPE: Company Officers' Quarters, double set

2 stories + cellar

DATE: 1882

BASIC UNIT: D

KNOWN LOCATIONS: Ft. Selden, New Mexico, 1882

Ft. Bliss, Texas, 1883


COMMENTS: Issued by the Department of the Missouri.


DRAWING SOURCE: NARS- Cartographic & Architectural Branch

RG 393 - Posts, Ft. Selden, NM, 2 sheets,

1 of 2- #17 2 of 2- #16

TESCENTIONS OF SECRECAL PERSONS SERVICES TRANSPORTED FOR SECRECAL PROPERTY (SESSIONS).





PLAN TYPE: Officers' Quarters, double set

2 stories

DATE: 1884

BASIC UNIT: D


KNOWN LOCATIONS: Ft. Lewis, Colorado, 1884

COMMENTS: Issued by the Department of Missouri.

DRAWING SOURCE: NARS- Cartographic & Architectural Branch

RG 77 - Misc Fortifications File

Ft. Lewis, CO #17



PLAN TYPE: Officers' Quarters, double set

2 stories + cellar + attic

DATE: 1887

BASIC UNIT: Related to Basic Unit D

Ft. Riley, Kansas, 1887 KNOWN LOCATIONS:

Newport, Kentucky, 1890

COMMENTS: Issued by the Department of Missouri.

Drawings marked designed by George E. Pond.

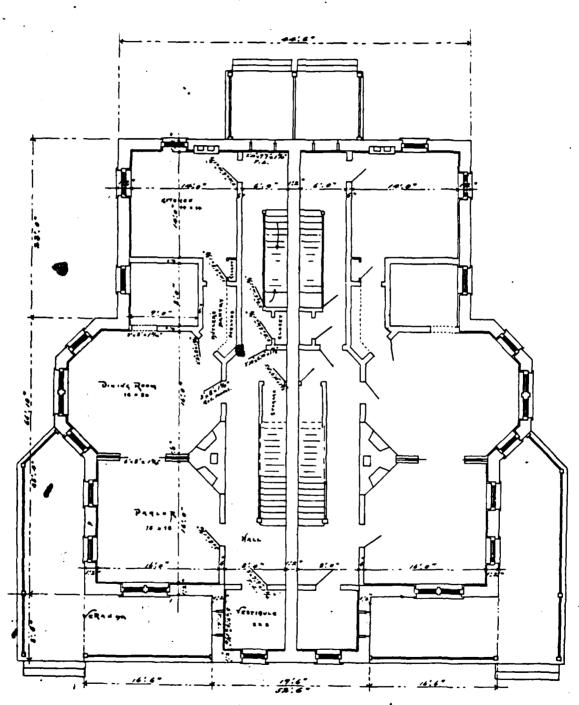
DRAWING SOURCE: NARS- Cartographic & Architectural Branch

RG 77 - Misc Fortifications File

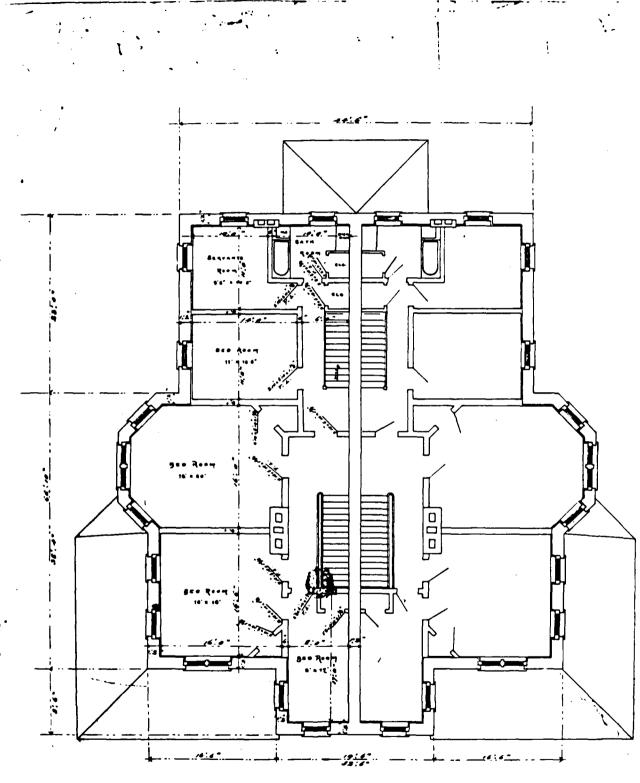
Ft. Riley, Kansas, 4 sheets 1 of 4- #88

2 of 4- #89

3 of 4- #92 4 of 4- #90

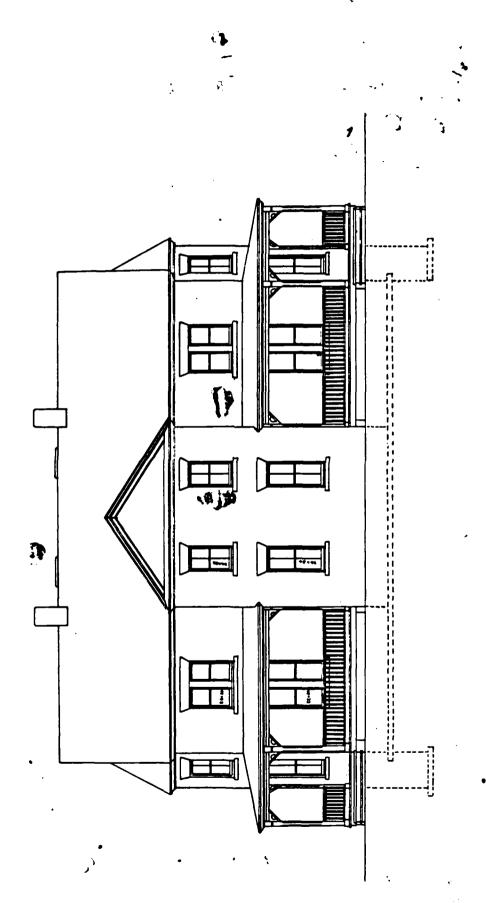


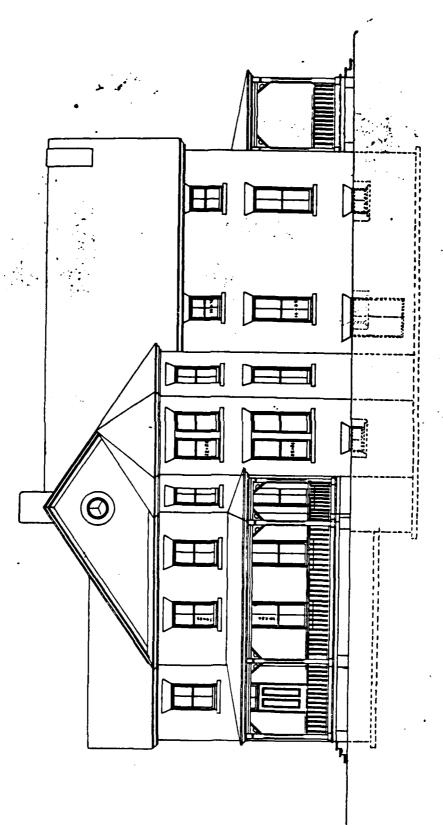
FIRST FLOOR PLAN-



TECONO PLOOR PLAN.

30-16 1 TO 1





SIDE ELEVATION.

PLAN TYPE: Lieutenants' Quarters, double set

2 stories

DATE: ca. 1879

BASIC UNIT: D

KNOWN LOCATIONS: Ft. Omaha, Nebraska, 1882

Ft. Niobrara, Nebraska, 1879

COMMENTS: Issued by the Department of the Platte.

Ft. Niobrara had different elevations, see page 5

of 5.

See also 0Q-37 from the Department of the East. The only difference is the location of the

chimneys and the second floor center rooms.

DRAWING SOURCE: NARS- Cartographic & Architectural Branch

RG 393 - Posts, Ft. Omaha #3 1 of 5- #3 (3)

2 of 5- #3 (4)

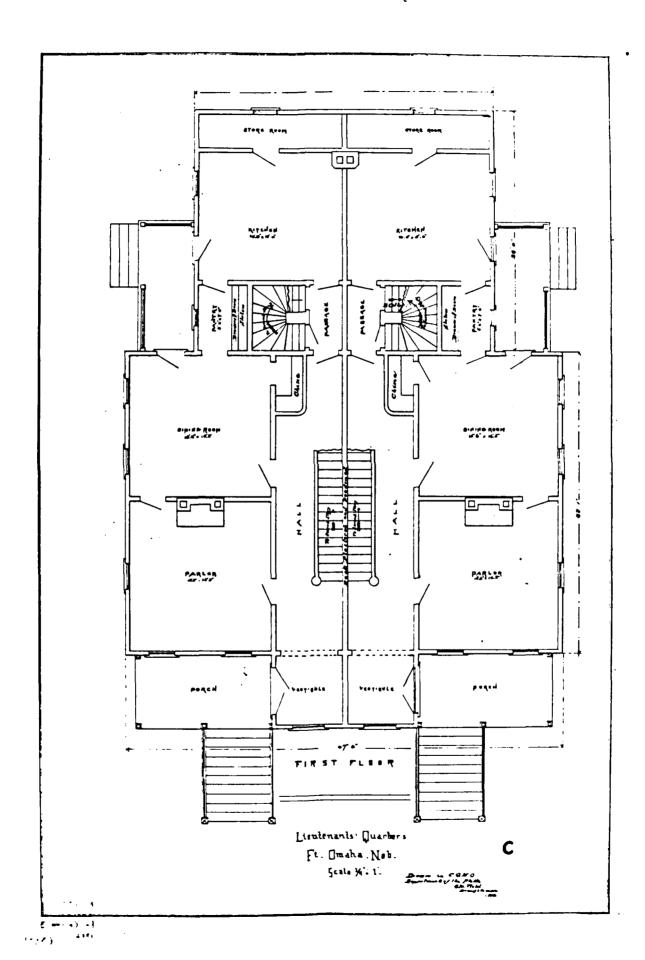
3 of 5-#3(1)

4 of 5 - #3(2)

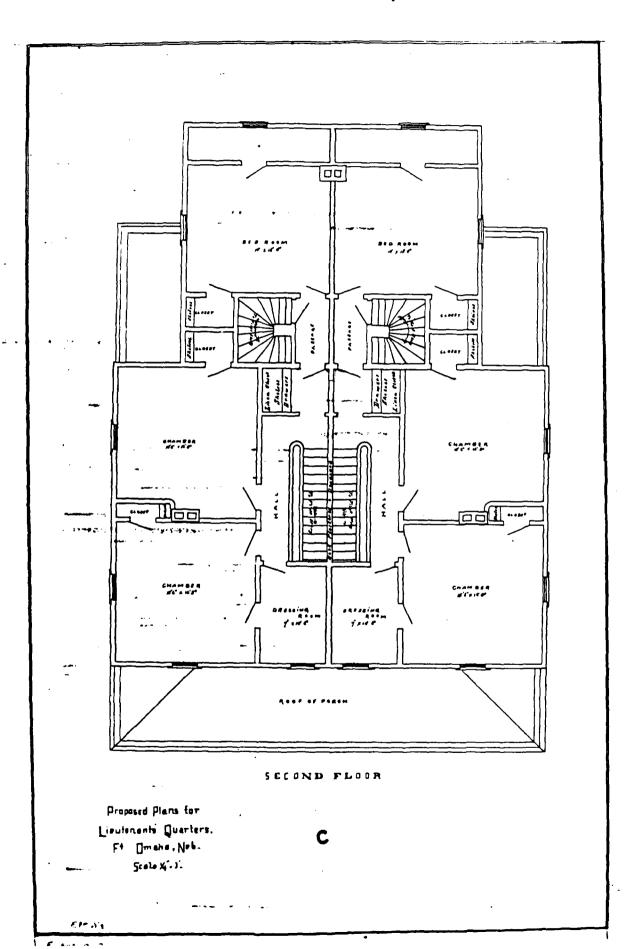
RG 77 - Misc Fortifications File

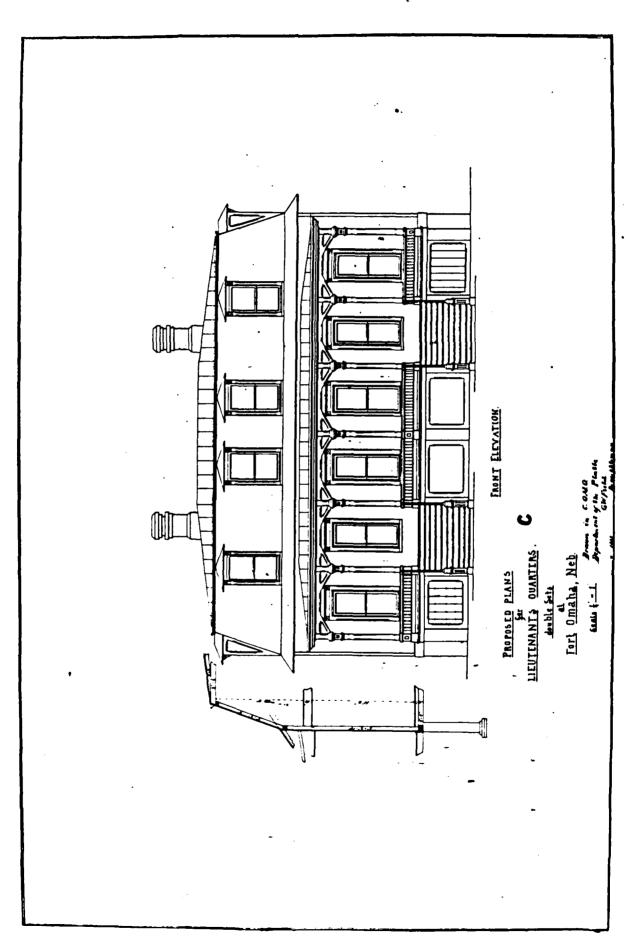
Ft. Niobrara, Neb.

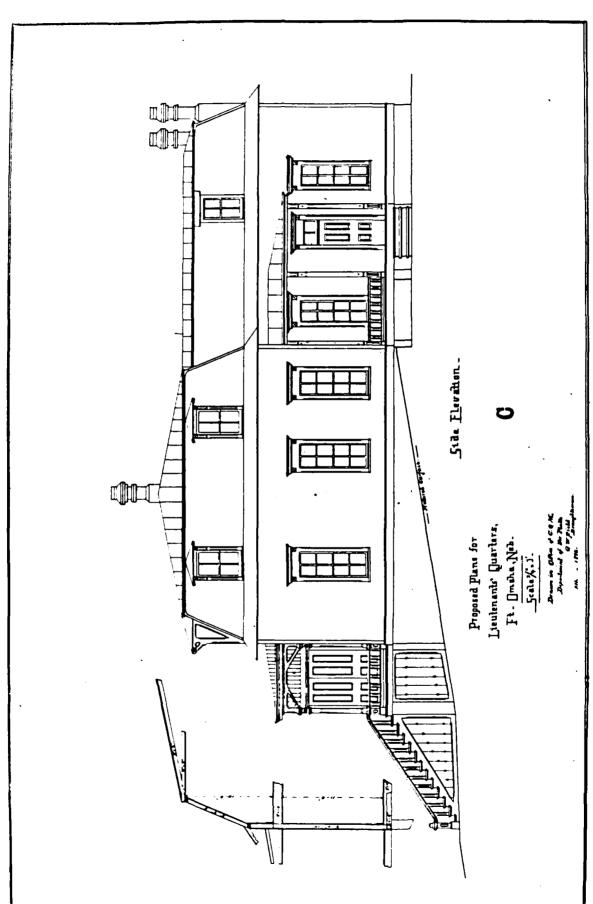
5 of 5- #6



6



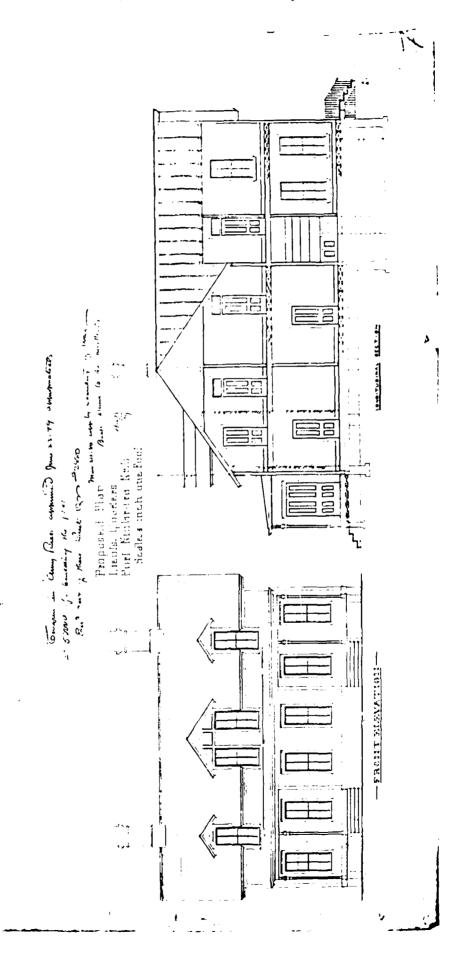




.•

8

ACCUSANCE ACCUSA



PLAN TYPE: Officers' Quarters, double set

1 story

DATE: 1884

BASIC UNIT:

KNOWN LOCATIONS: Ft. Niobrara, Nebraska, 1884

possibly Ft. Robinson, Nebraska

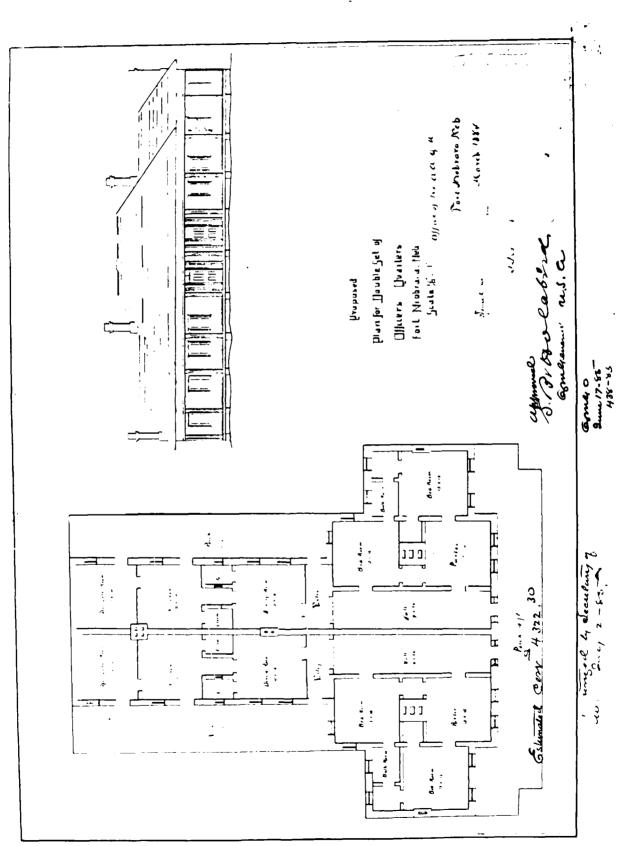
COMMENTS: Issued by the Department of the Platte.

For possible Ft. Robinson quarters see NARS-Still Photos Division, RG 92 - F Series, 54-2.

DRAWING SOURCE: NARS- Cartographic & Architectural Branch

RG 77 - Misc Fortifications File

Ft. Niobrara, Neb. #16



ŧ

.

SOND CONTRACTOR CONTRACTOR SERVICES CONTRACTORS

PLAN TYPE: Officers' Quarters, double set

2 stories + attic

DATE: 1886

BASIC UNIT: D

KNOWN LOCATIONS: Ft. Robinson, Nebraska, 1886

COMMENTS: Issued by the Department of the Platte.

May have been a proposed design only as a note on the drawing says "not built, other plans proposed

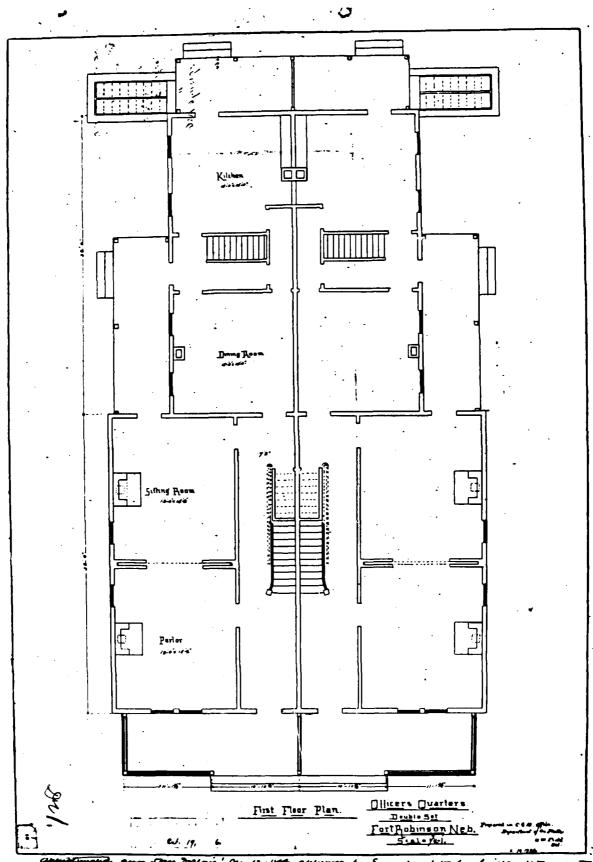
Apl 87".

DRAWING SOURCE: NARS- Cartographic & Architectural Branch

RG 77 - Misc Fortifications File

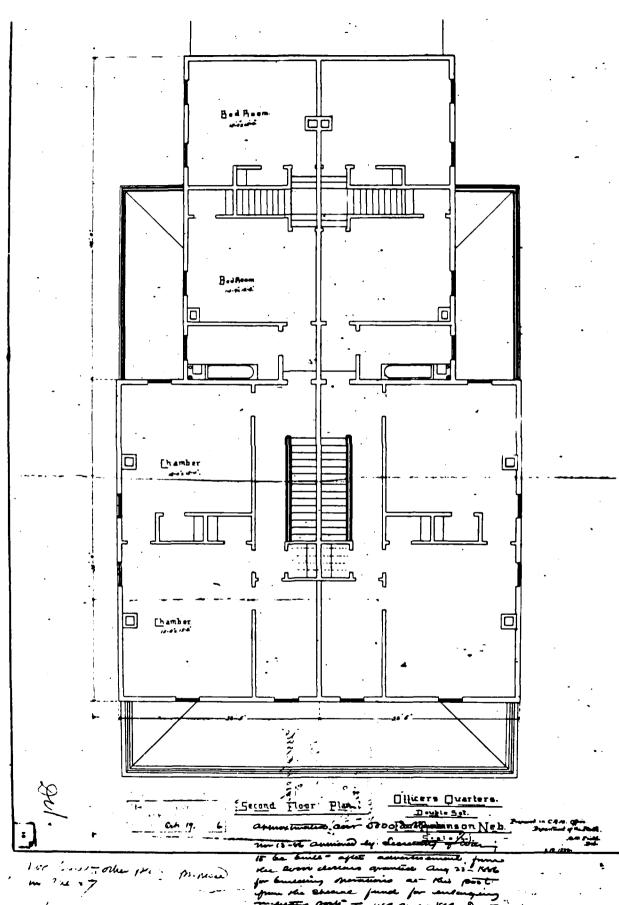
Ft. Robinson, Neb.

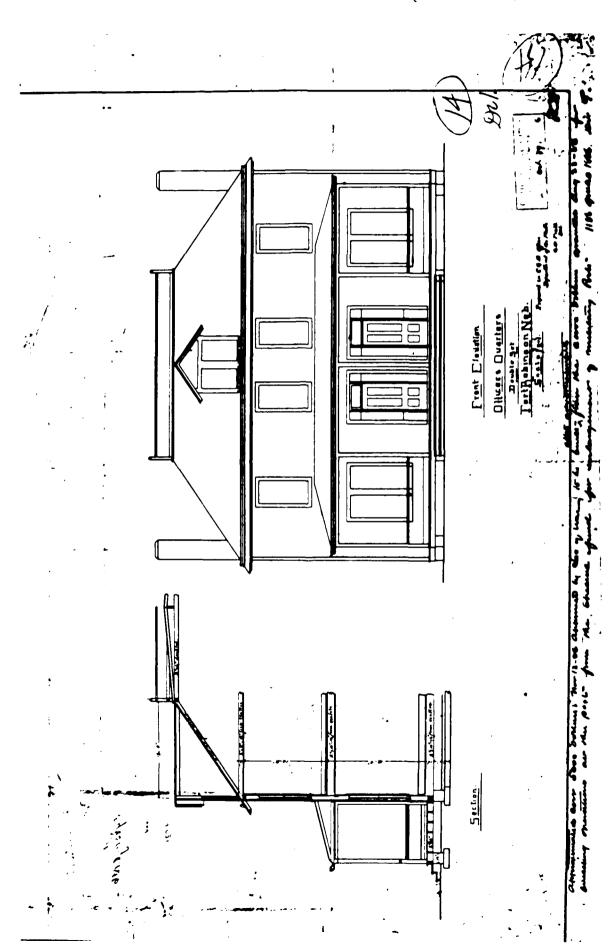
1 of 3- #15 2 of 3- #16 3 of 3- #14



Mentionard corr other Dollars, "Nor 13 -14th allumes by Era y was," It he hund after mention man from the 2000 clother grounds and 22-46 for hundring mentions are the port from the Cheana fund for subsequent mentions parts. 1166 grades 1866 Duran F.

Mr. Luit- Whir I was the





PLAN TYPE: Officers' Quarters. double set

2 stories + attic

DATE: 1889

BASIC UNIT:

KNOWN LOCATIONS: Ft. Niobrara, Nebraska. 1889

Ft. Duchesne, Utah T.

Issued by the Department of the Platte.


DRAWING SOURCE: NARS- Cartographic & Architectural Branch RG 77 - Misc Fortifications File


Ft. Niobrara, Neb.


1 of 4- #23 (4)


2 of 4- #23 (5) 3 of 4- #23 (1)

4 of 4- #23 (2)









PLAN TYPE: Company Officers' Quarters. double set

2 stories + cellar

1885 DATE:

BASIC UNIT:

KNOWN LOCATIONS: Ft. Porter, New York, 1885

Ft. Niagara. New York, 1885 Ft. Schuyler. New York, 1877

Governors Island, New York, 1878, (has a

third or attic floor and no entry

vestibule.

Plan is the same as 0Q-36 with the exception of COMMENTS: the entry vestibule and no third floor.

elevations are slightly different.

Ft. Yellowstone. Wyoming Terr had a plan similar

to the quarters at Ft. Porter

DRAWING SOURCE: NARS- Cartographic & Architectural Branch

RG 77 - Misc Fortifications File

Ft. Porter. NY

1 of 7- #28 2 of 7- #29 3 of 7- #25

4 of 7- #26

Ft. Schuyler. NY

5 of 7- #23. oversize drawer

Ft. Columbus. NY

6 of 7

7 of 7

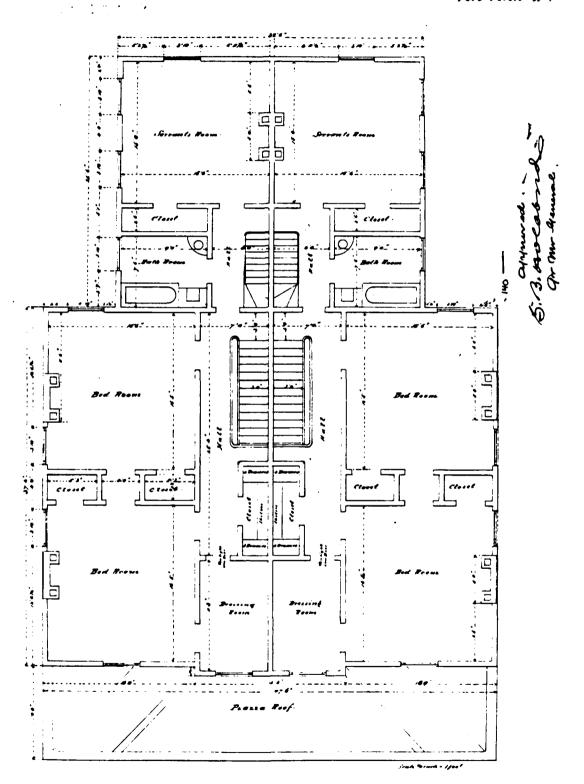
Comp Officers Counters Positions Fort Morter NY

 $\mathbb{R}^{n} = \mathbb{R}^{n} \subseteq \mathbb{R}^{n}$ 

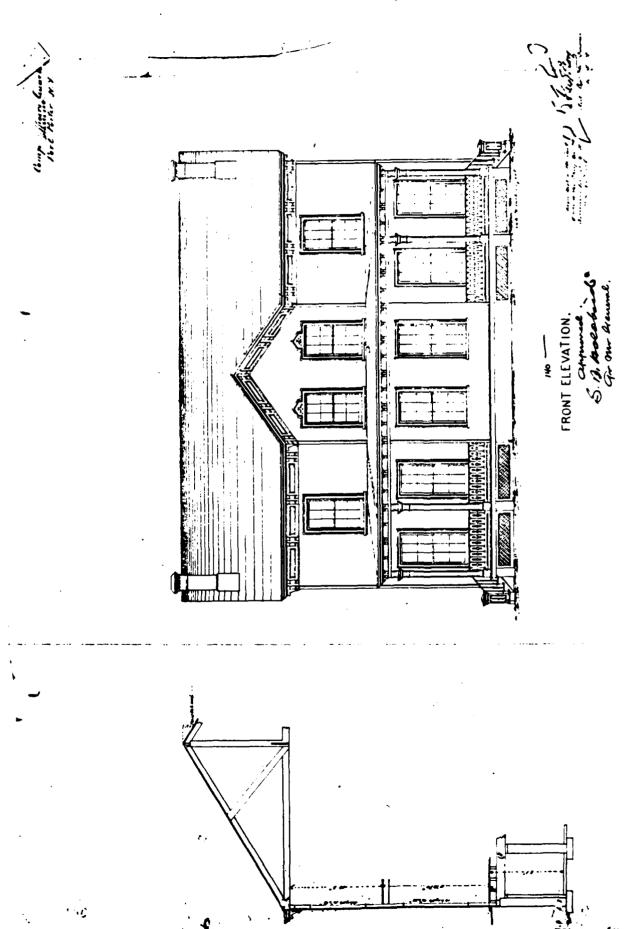
.

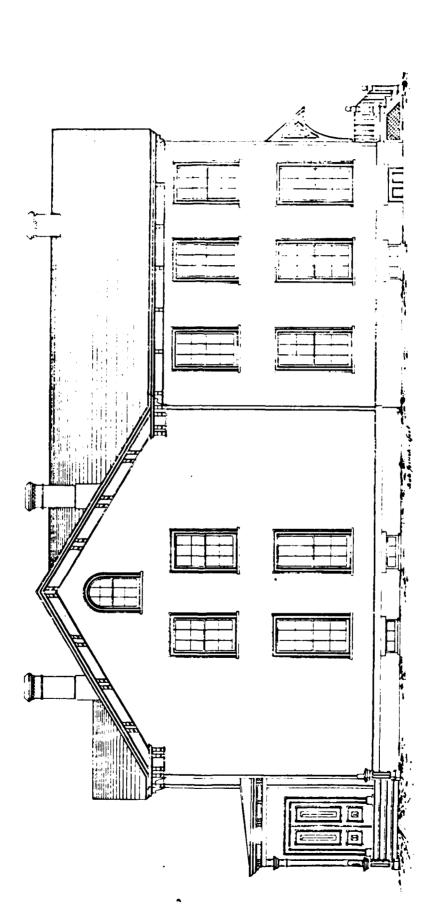
(

Comp. Officers Guarters Dines 100 Fort 1808er N. Y

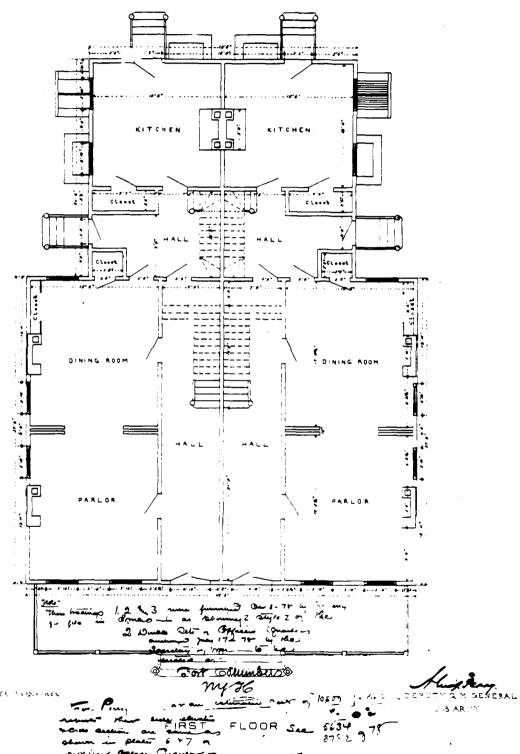


SECOND FLOOR.



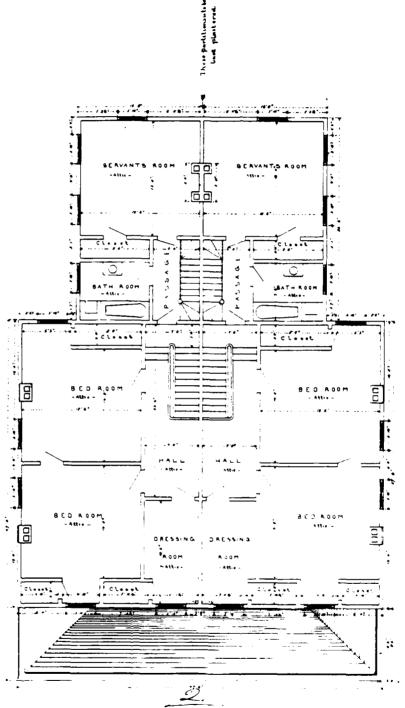


SIDE ELEVATION.



SCALL FEL TO BE HADE

Solve 14- 1872



BEALE A TE SELE ACT

SECOND FLOOR

or per one

ar The Columbia My r

Sec 3792 m 78

Allef Same

PLAN TYPE: Officers' Quarters. double set

2 stories + cellar + attic

DATE: 1889

BASIC UNIT: D

KNOWN LOCATIONS: Ft. Wadsworth. New York, 1889

Governors Island. New York, 1890 Ft. Niagara. New York, n.d.


Ft. Wood, New York, 1886. with 3rd floor


over main block only


Issued by the Department of the East. Variation on OQ-38. COMMENTS:


DRAWING SOURCE: NARS- Cartographic & Architectural Branch


RG 77 - Misc Fortifications File Governors Island. New York, 5 sheets.











PLAN No: OQ-40

PLAN TYPE: Field Officer's Quarters, single set

2 stories

DATE: 1880

BASIC UNIT: E

KNOWN LOCATIONS: Ft. Omaha, Nebraska, 1880, 1882

COMMENTS: Issued by the Department of the Platte.

Two different elevations were developed for this

plan.

DRAWING SOURCE: NARS- Cartographic & Architectural Branch

RG 393 - Posts, Ft. Omaha, Neb

1 of 5- #1 (3)

2 of 5- #1 (4)

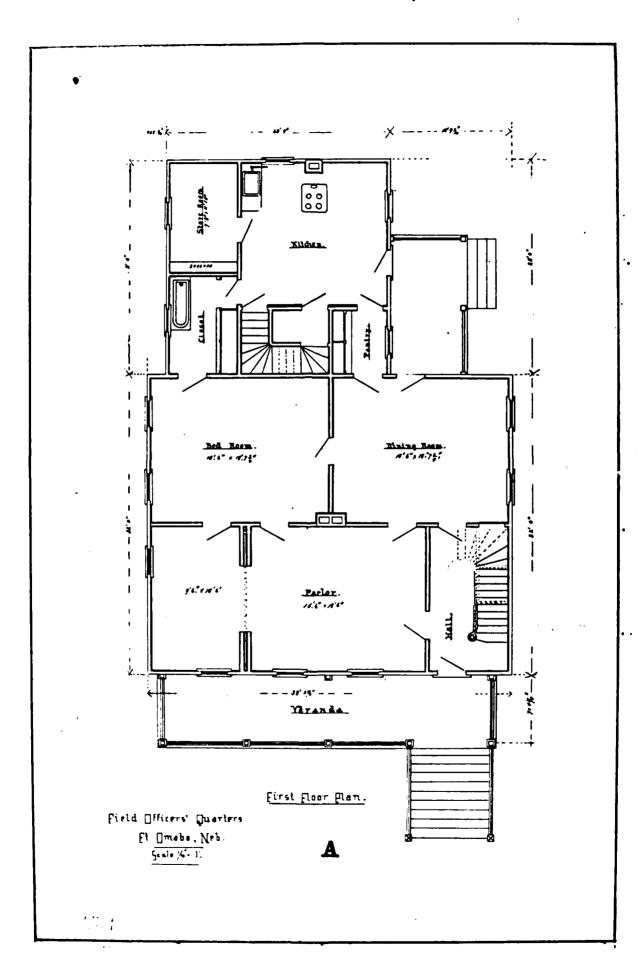
3 of 5- #1 (1)

4 of 5- #1 (2)

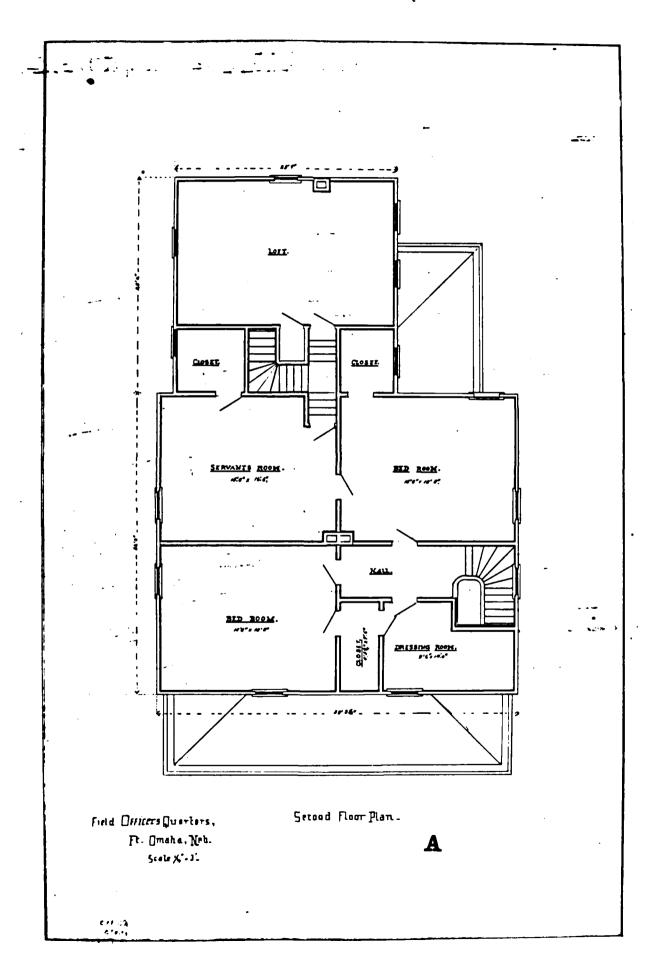
RG 77 - Misc Fortifications File

Ft. Omaha, Neb

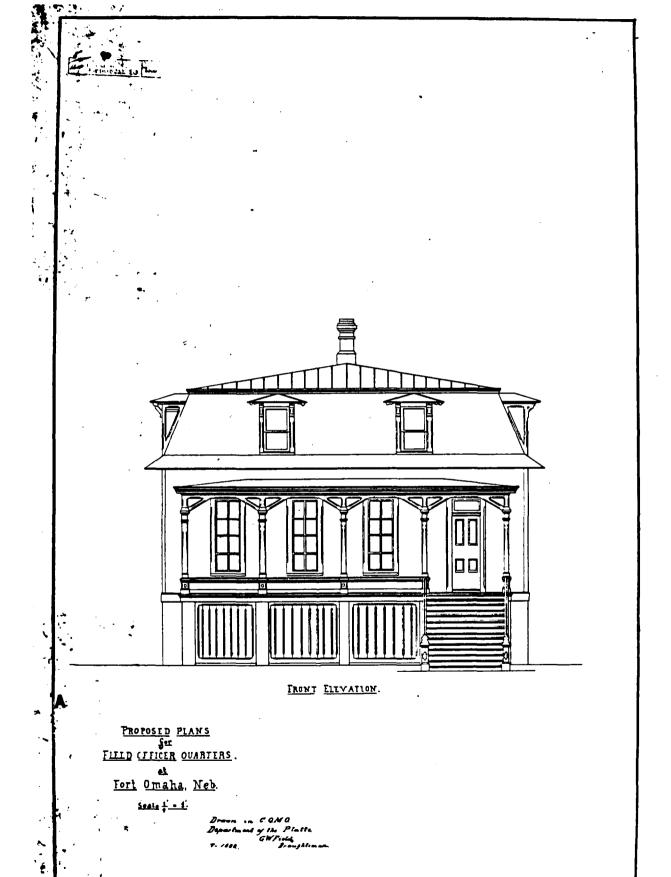
5 of 5- #42

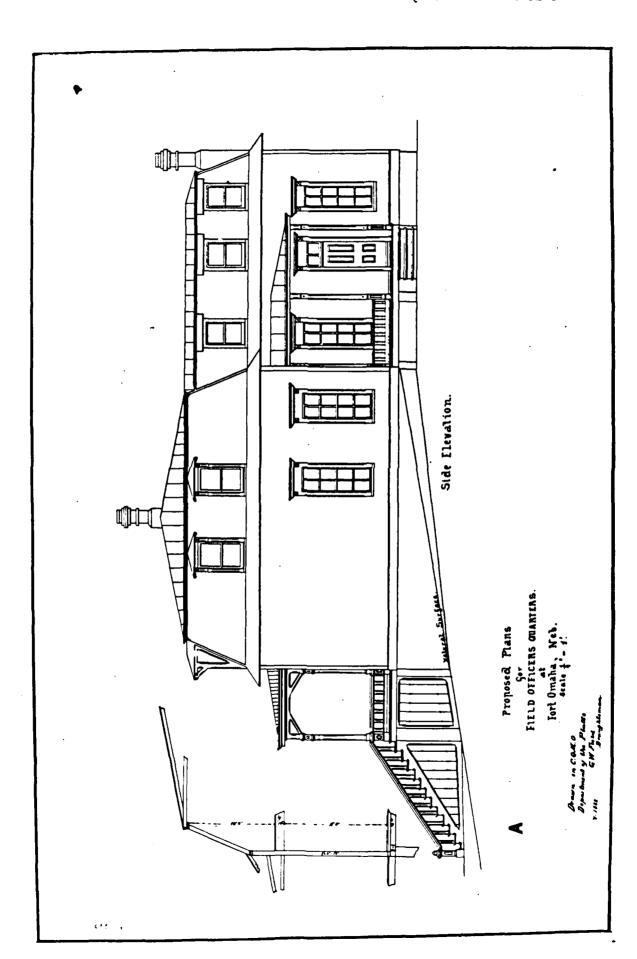


6

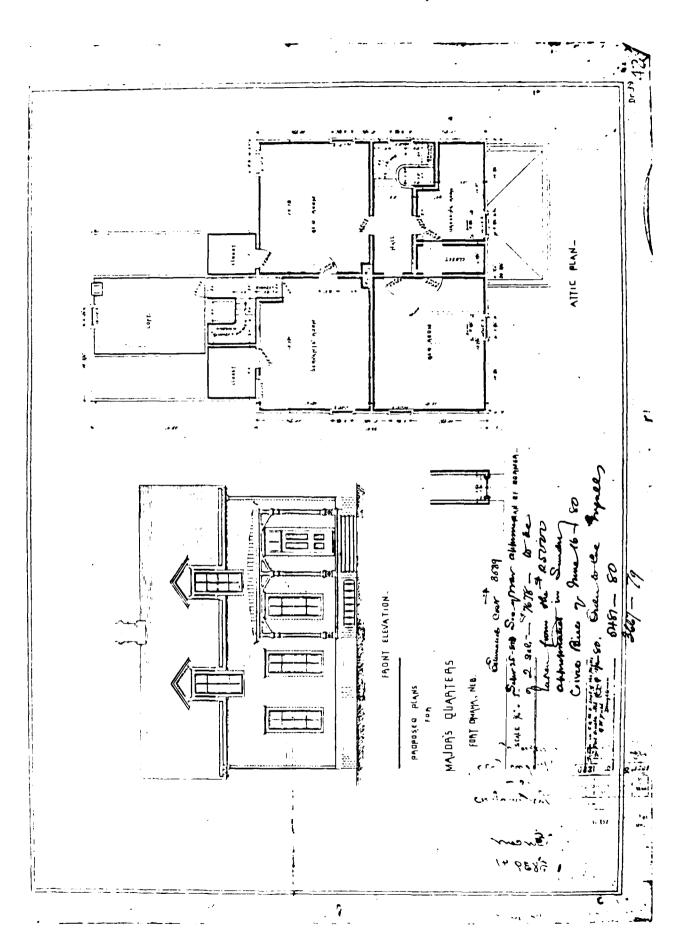


T





•



C

i

•

PLAN No: 0Q-41

PLAN TYPE: Captain's Quarters. single set

2 stories + cellar

DATE: ca. 1882

BASIC UNIT: E

Ft. Omaha, Nebraska. 1882 KNOWN LOCATIONS:

Ft. D.A. Russell, Wyoming Terr

Ft. Niobrara, Nebraska

COMMENTS: Issued by the Department of the Platte.

Ft. Russell has a simpler front porch.

The Department of the Platte prepared an almost identical plan for Commanding Officers Quarters. This drawing, included here. is dated 1875. A similar plan was developed in 1864 as Surgeons Quarters at McClellan Hospital. Philadelphia Arsenal. John McArthur Jr. of Philadelphia was the architect. It was not, however, for family housing. 6 of 6 is this design.

DRAWING SOURCE: NARS- Cartographic & Architectural Branch

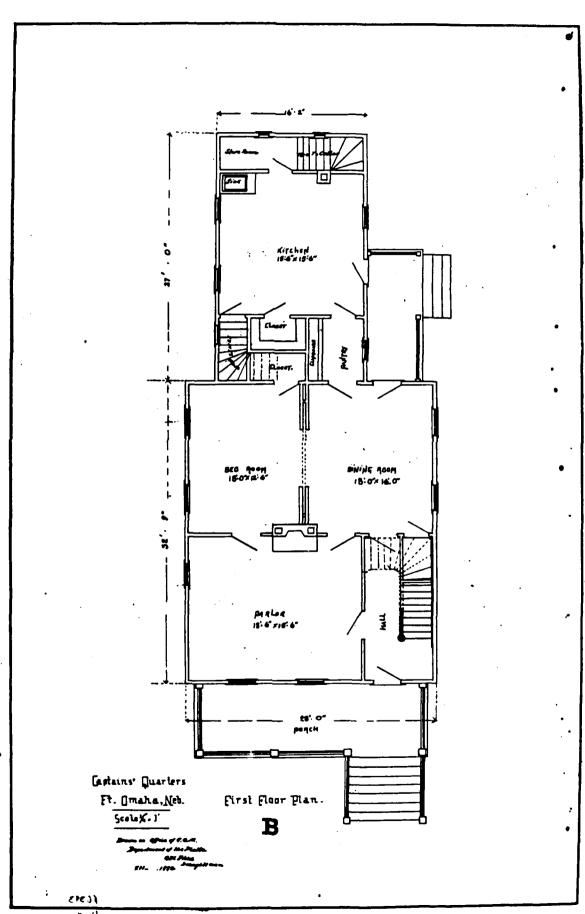
RG 393 - Posts. Ft. Omaha #2

1 of 6- #2 (3) 2 of 6- #2 (4) 3 of 6- #2 (1)

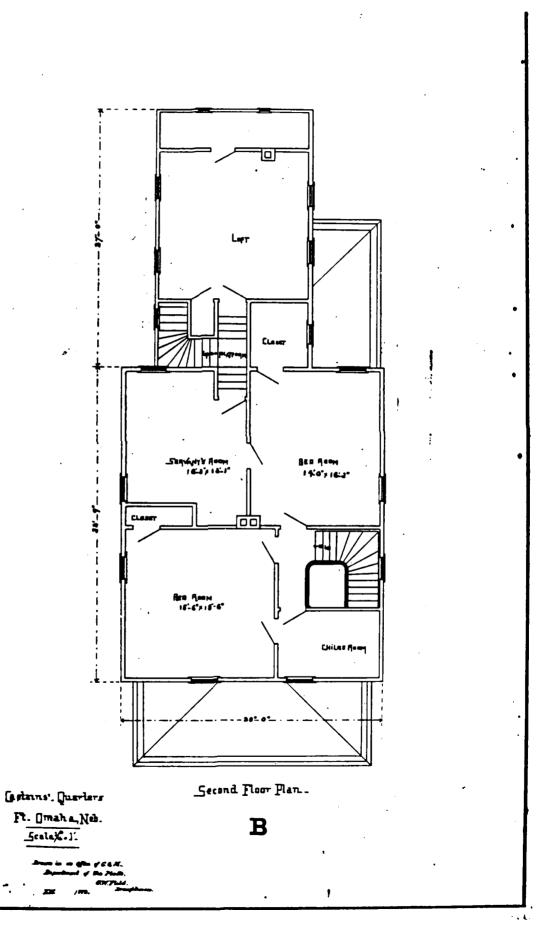
4 of 6- #2 (2)

RG 77 - Misc Fortifications File Ft. Omaha, Neb 5 of 6- #63

RG 77 - Misc Fortifications File Philadelphia Arsenal, Pa 6 of 6- Series B, #38




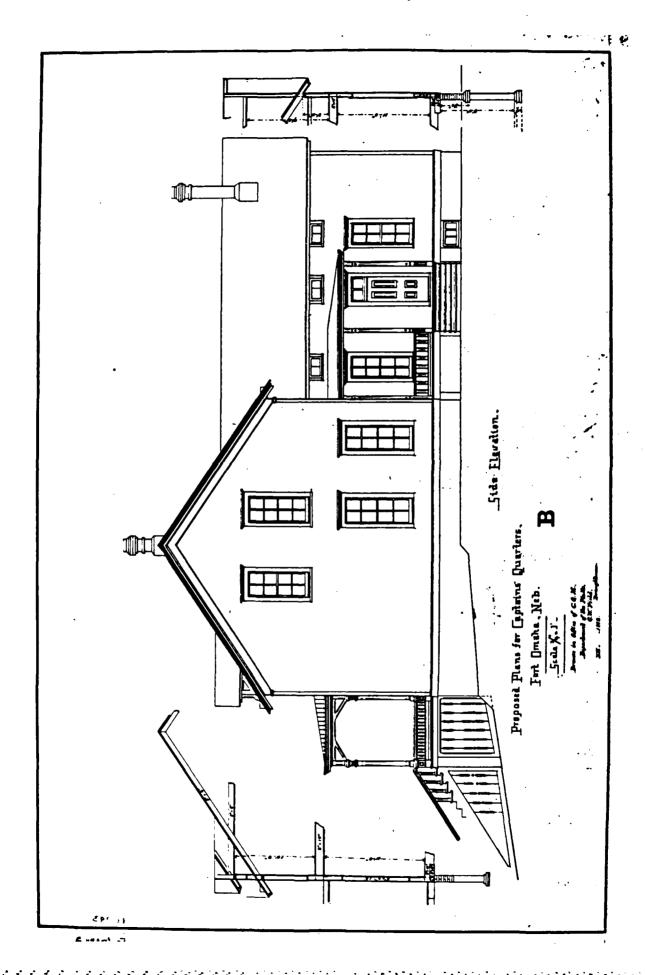
Amus.

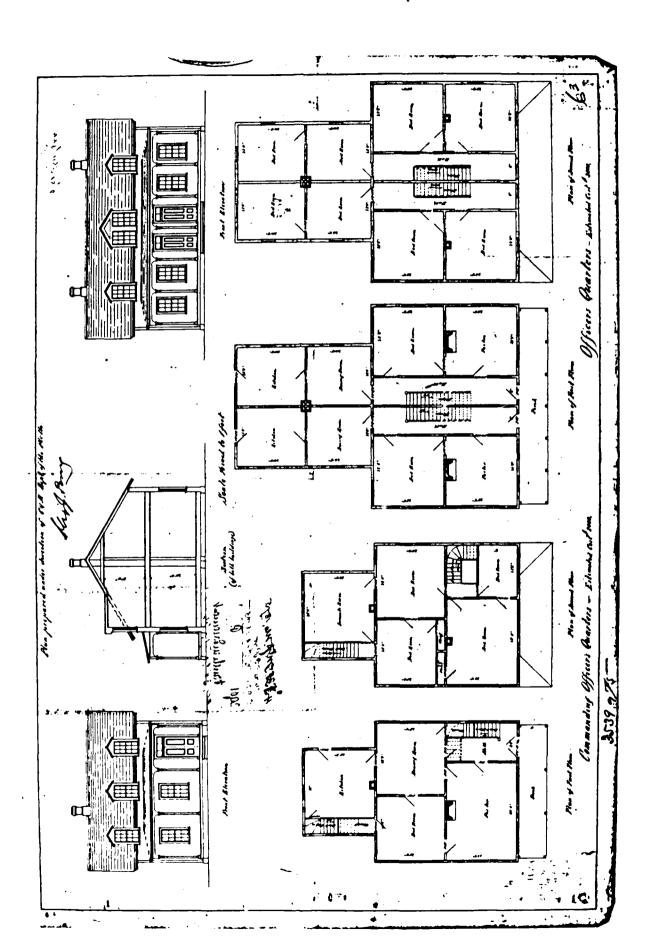


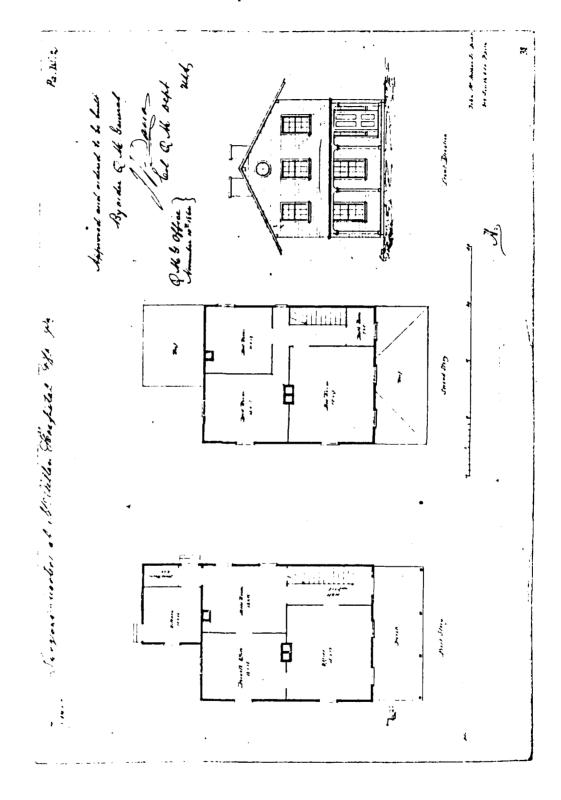
27824

•









PLAN No: OQ-42

PLAN TYPE: Officers' Quarters, double set

2 stories + cellar + attic

DATE: 1887

BASIC UNIT: --

KNOWN LOCATIONS: Willet's Point. New York, 1887

Ft. Warren. Mass. 1888

Davids Island, New York, 1887

COMMENTS: The specs were included with the drawings for

Davids Island. New York. Both the plans and


specs were prepared by Teale & Cregin.


Architects. NYC.


DRAWING SOURCE: NARS- Cartographic & Architectural Branch

RG 77 - Misc Fortifications File

Ft. Warren. Mass., Series A #2D, 2E, 2A







PLAN No: 0Q-43

PLAN TYPE: (Commanding) Officer's Quarters, single set

2 stories + cellar + attic

DATE: 1887

BASIC UNIT:

KNOWN LOCATIONS: Ft. Riley, Kansas, 1887

Ft. McPherson, Georgia

Originally planned for Newport, Kentucky but drawings are marked "superceded" in 1890, COMMENTS:

apparently in favor of OQ-33.

DRAWING SOURCE: NARS- Cartographic & Architectural Branch RG 77 - Misc Fortifications File

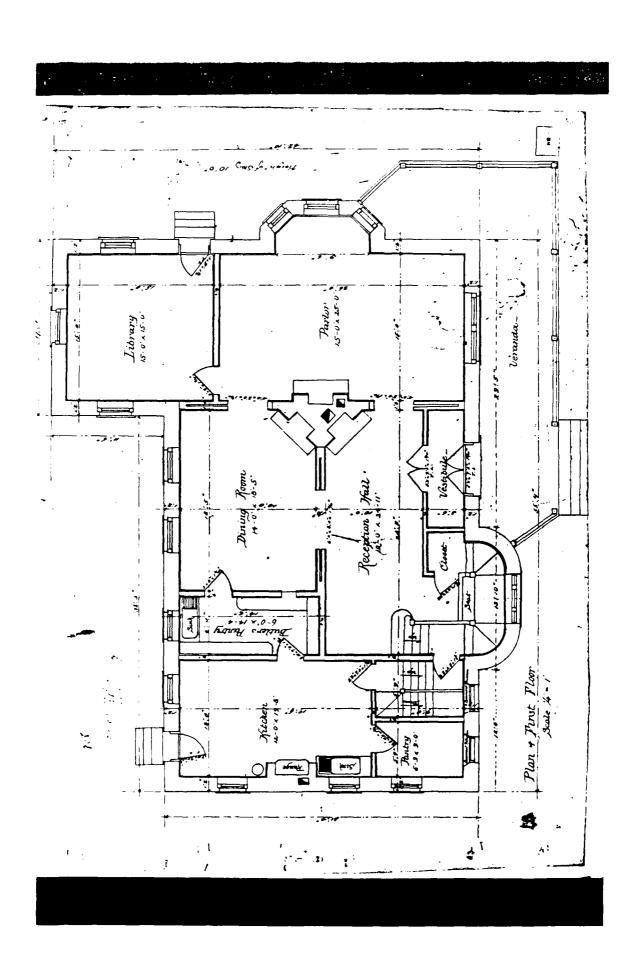
Ft. Riley, Kansas

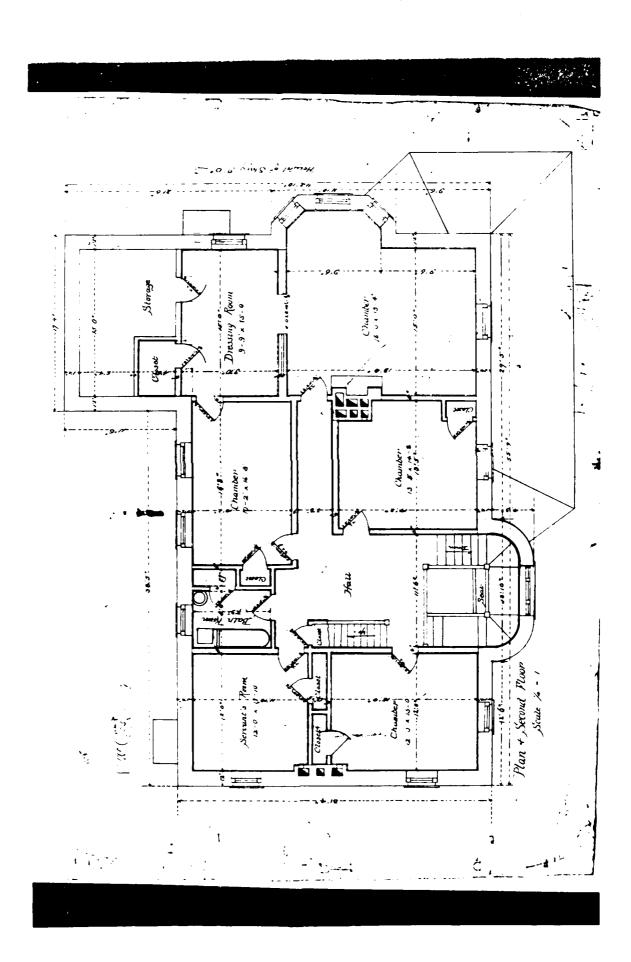
1 of 4- #82

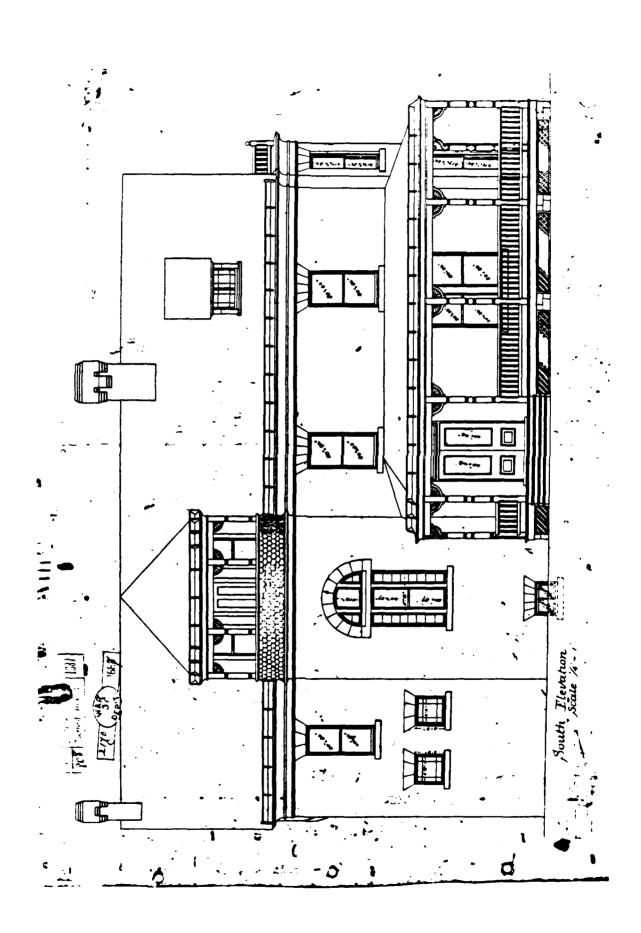
2 of 4- #81

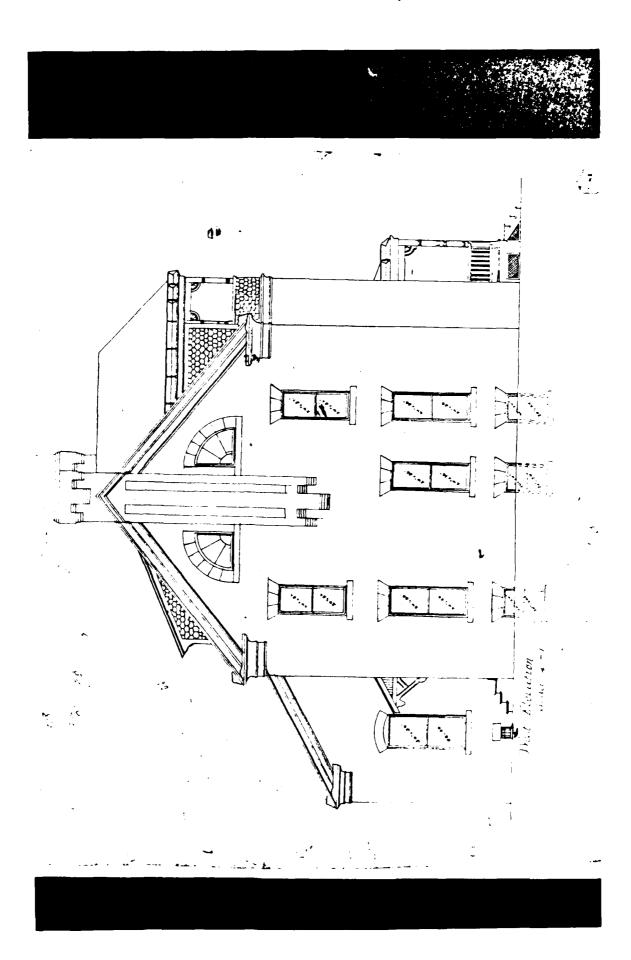
3 of 4- #86

4 of 4- #85









PLAN No: OQ-44

PLAN TYPE: Quarters, single set

2 stories

DATE: 1882

BASIC UNIT: --

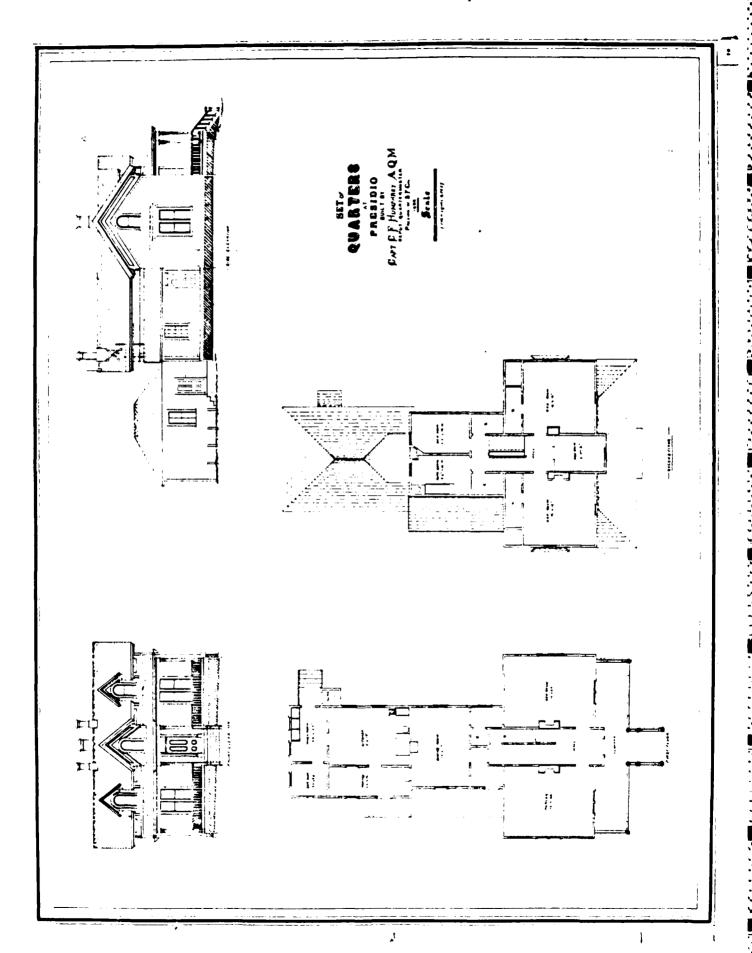
KNOWN LOCATIONS: Presidio, San Francisco, 1882

possibly Yerbe Buena, San Francisco

COMMENTS: Issued by the Department of California.

DRAWING SOURCE: NARS- Cartographic & Architectural Branch

RG 77 - Misc Fortifications File San Francisco, Presidio, CA #70



PLAN TYPE: Quarters for Ordnance Sergeant

DATE: 1866

BASIC UNIT: --

KNOWN LOCATIONS: Ft. Montgomery, New York, 1870

COMMENTS: This plan is part of a series, issued by the Quartermaster General's Office, which included designs for officers quarters and non-commissioned officers quarters, a school house, bakery, jail, workshop, chapel, and barracks. OQ-2, OQ-3, OQ-4, and NCO-1 are part of this series. The earliest date found for this series in 1866. The records from Ft. Schuyler, NY; Ft. Sewall. MA; Ft. Shipp, MS; Ft. Union, NM; Ft. Wadsworth, Dakota Terr; and Ft. Wayne, MI all contained drawings from this series though not of the quarters.

DRAWING SOURCE: NARS- Cartographic & Architectural Branch RG 77 - Misc Fortifications File Rouses Point, New York #4

Tieration.

Design for Quarters for Ordnance Surgeant as Greek Boint - N. Y.

PLAN TYPE: Quarters for Ordnance Sergeant, single set

DATE: 1873

BASIC UNIT: B

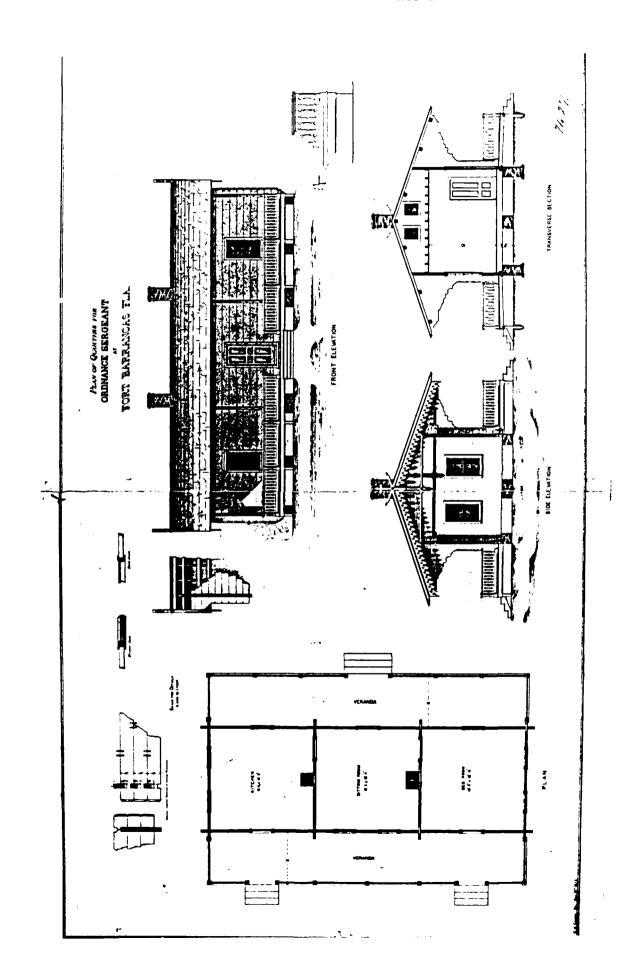
KNOWN LOCATIONS: Ft. Barrancas, Florida

COMMENTS: This construction technique, using 4" x 12" boards laid on edge, pinned together and corners notched, was also used to construct officers quarters, OQ-12, OQ-24, at Newport, Kentucky and Ft. Myer, Virginia, as well as NCO-3. In 1917 the same technique was used to build a set of quarters with a garage at Ft. Lewis, Washington. The old officers' club, later the Ft. Lewis Inn, at Ft. Lewis was also built using this technique.

DRAWING SOURCE: NARS- Cartographic & Architectural Branch

RG 77 - Misc Fortifications File

Ft. Barrancus, Fla #27



PLAN TYPE: Quarters for Ordnance Sergeant,

1 story

DATE: 1876

BASIC UNIT: B

KNOWN LOCATIONS: St. Augustine, Fla, 1878

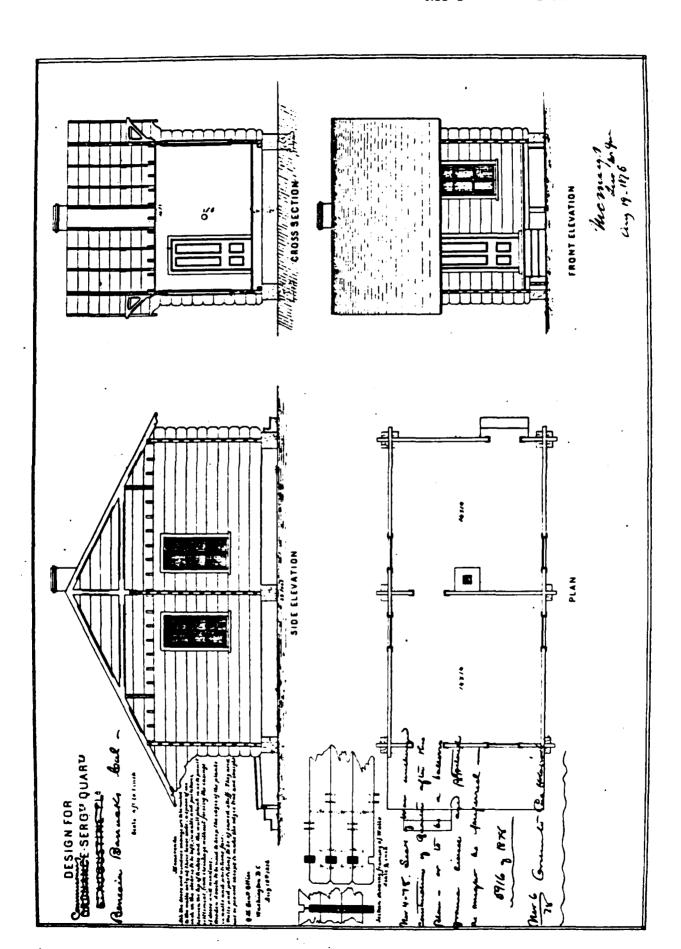
Ft. Myer, Virginia

Benicia Barracks, California, 1878, as

Commissary Sergeants Qtrs.

COMMENTS: This construction technique, using 4" x 12" boards laid on edge, pinned together and corners notched, was also used to construct officers quarters, OQ-12, OQ-24, at Newport, Kentucky and Ft. Myer, Virginia, as well as NCO-3. In 1917 the same technique was used to build a set of quarters with a garage at Ft. Lewis, Washington. The old officers' club, later the Ft. Lewis Inn, at Ft. Lewis was also built using this technique.

DRAWING SOURCE: NARS- Cartographic & Architectural Branch RG 77 - Misc Fortifications File Benicia Barracks, CA #6



PLAN TYPE: Non-Commissioned Staff Officers Quarters

2 stories, double set

DATE: 1885

BASIC UNIT: --

KNOWN LOCATIONS: Ft. Porter, New York, 1886

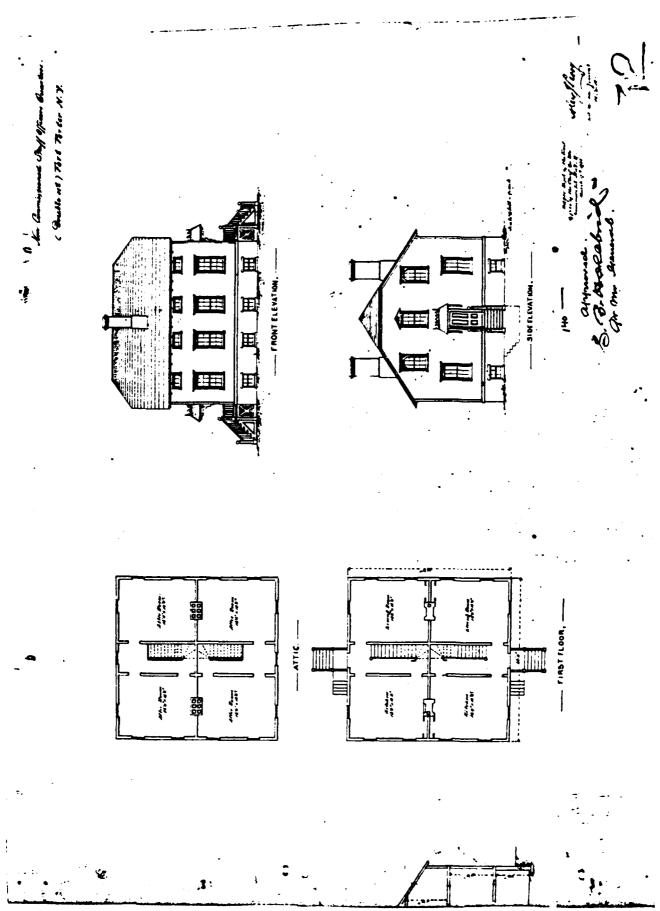
Ft. Wood, New York, 1890

COMMENTS: Issued by the Department of the East

DRAWING SOURCE: NARS- Cartographic & Architectural Branch

RG 77 - Misc Fortifications File

Ft. Porter, NY #32



PLAN TYPE: Non-Commissioned Staff Officers Quarters

2 stories

DATE: 1886

BASIC UNIT:

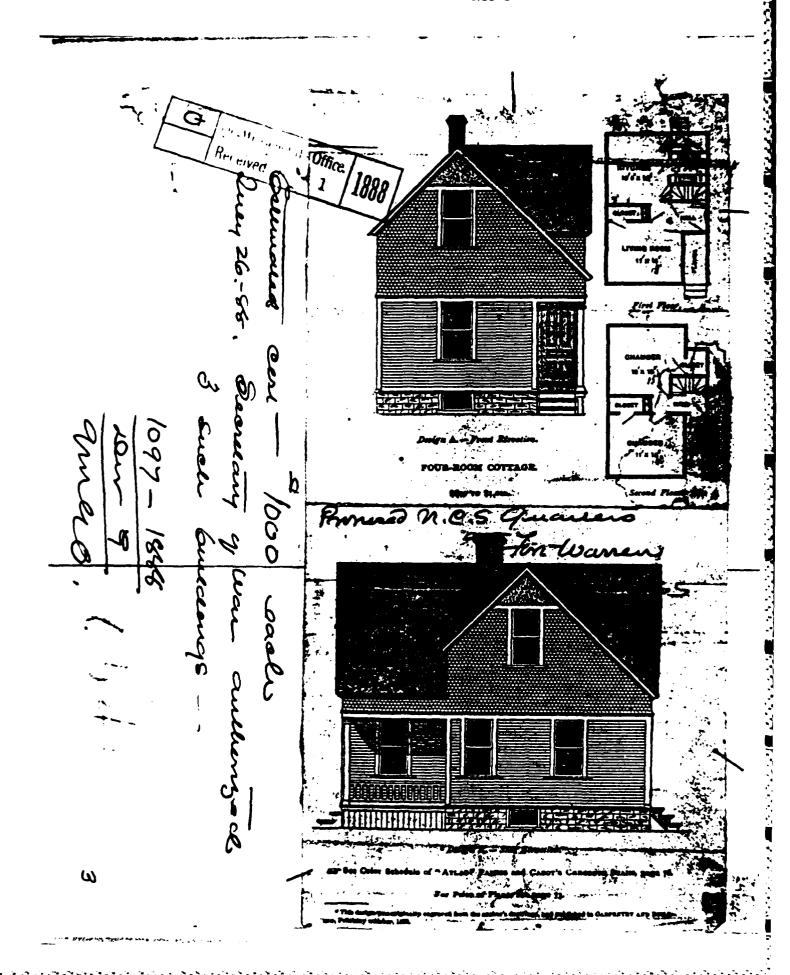
KNOWN LOCATIONS: proposed for Ft. Warren, Mass, 1886

COMMENTS: Design taken from <u>Carpentry</u> and <u>Building</u>,

February number, 1886.

DRAWING SOURCE: NARS- Cartographic & Architectural Branch RG 77 - Misc Fortifications File

Ft. Warren, Mass, Series A #3



PLAN TYPE: Non-Commissioned Officer's Quarters, single set

2 stories

DATE: 1888

BASIC UNIT: --

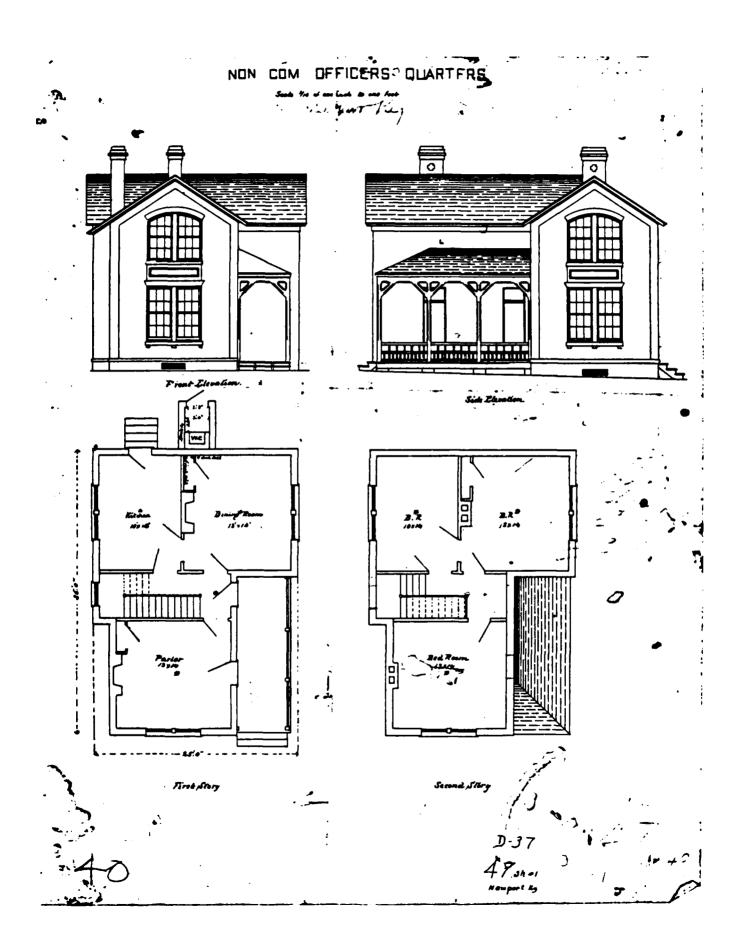
KNOWN LOCATIONS: Newport, Kentucky, 1888

COMMENTS:

DRAWING SOURCE: NARS- Cartographic & Architectural Branch

RG 77 - Misc Fortifications File

Newport, Kentucky #47 (1)



PLAN No: HSQ-1

PLAN TYPE: Hospital Steward's Quarters

2 stories

DATE: ca. 1886

BASIC UNIT: Related to P

KNOWN LOCATIONS: Davids Island, New York, n.d.

Ft. Davis, Texas, 1886 Ft. Mason, California Ft. Hancock, Texas, 1887
Ft. McHenry, Maryland, 1886
Ft. Spokane, Washington state, 1886

Ft. Thomas (Newport), Kentucky, may not

have been built

Vancouver Barracks, WT, 1887 Boise Barracks, Idaho, 1887

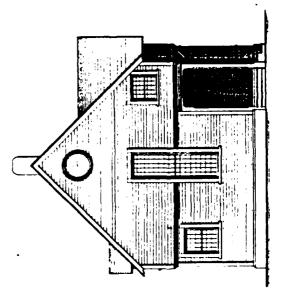
COMMENTS: From the Surgeon General's Office.

DRAWING SOURCE: NARS- Cartographic & Architectural Branch

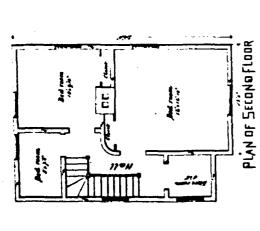
RG 77 - Misc Fortifications File

Davids Island, NY #8

FRONT ELEVATION



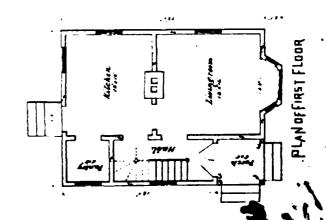
Side ELEVATION



HOSPITAL STEWARDS QUARTERS

DESIGN FOR

0



PLAN No: HSQ-2

PLAN TYPE: Hospital Steward's Quarters

2 stories

1888 DATE:

BASIC UNIT:

KNOWN LOCATIONS: Ft. Sheridan, Illinois, 1888, w/ tower

West Point, New York, 1894, w/ tower Ft. Porter, New York, 1891, w/o tower

Ft. Sill, Indian Terr, 1889 Ft. Wadsworth, New York, 1891

Ft. Douglas, Utah

Appendix to Circular No. 10. War Depart-COMMENTS: From:

ment. S.G.O. 1877. Surgeon General's Office.

December 1, 1888.

May have been designed by Holabird and Roche as they designed the initial buildings at Ft.

Sheridan in 1888.

DRAWING SOURCE: NARS- Cartographic & Architectural Branch

RG 77 - Misc Fortifications File

Ft. Sheridan. Illinois #65

1 of 6- #65 (6)

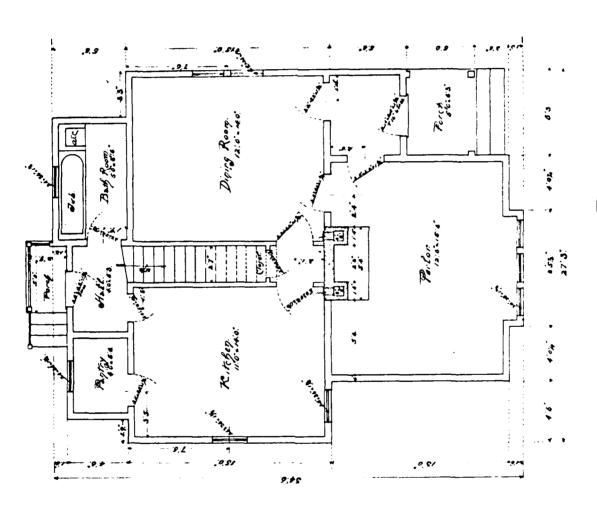
2 of 6- #65 (5) 3 of 6- #65 (1)

4 of 6- #65 (2)

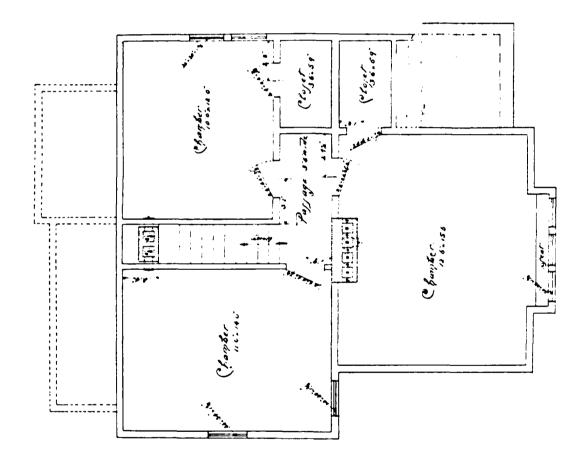
Ft. Porter, NY

5 of 6- #52A


6 of 6- #52



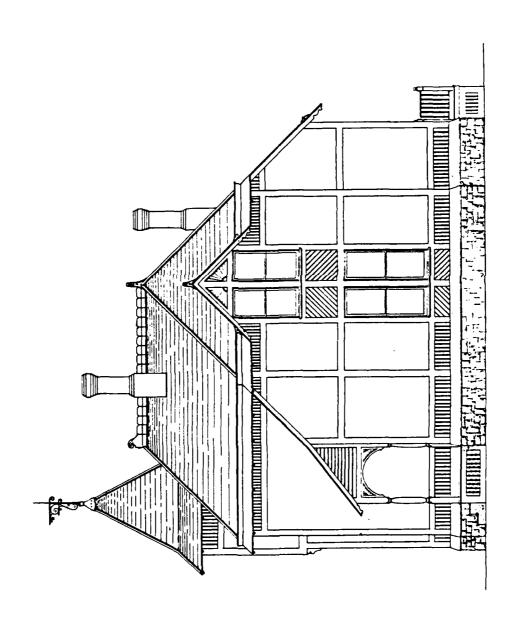
... First Flow Play. ...



Jecura Story Pluy ....




HSQ-2



July Cleration

KOSOK KOSOSO KOSOSOK PODDODI BOSOSOK PODDODA PODDOZOM PODOZOGA PODDOGOM PODOZOGA NOSOSOK BOSOSOK BOSOSOK BOSOS



•

